

Pre-Excavation Photo 1- E



Pre-Excavation Photo 2 - SE



Pre-Excavation Photo 3 - N



Pre-Excavation Photo 4 - WNW



Pre-Excavation Photo 5 - NW



Pre-Excavation Photo 6 - NE



Pre-Excavation Photo 7 - NE



Pre-Excavation Photo 8 - W



Pre-Excavation Photo 9



Pre-Excavation Photo 10 - E



Pre-Excavation Photo 11 - NW



Pre-Excavation Photo 12 - NW



Pre-Excavation Photo 13 - N



Pre-Excavation Photo 14 - NE



Pre-Excavation Photo 15 - N



Pre-Excavation Photo 16 - W

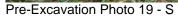


Pre-Excavation Photo 17 - E



Pre-Excavation Photo 18







Pre-Excavation Photo 20 - S



Pre-Excavation Photo 21 - E



DSCN0739



DSCN0740



DSCN0741













DSCN0746 **DSCN0745**







DSCN0749









DSCN0751

DSCN0753







DSCN0755

DSCN0756







DSCN0757

DSCN0758

IMG_3765













IMG_3770 IMG_3771













IMG_3775 IMG_3776













IMG_3781



























IMG_3794









IMG_3798







IMG_3801













IMG_3803 DSCN0761







IMG_3806







IMG_3809







IMG_3813







IMG_3817

IMG_3815

















IMG_3822

IMG_3823















IMG_3829

















IMG_3835







IMG_3837

IMG_3838







IMG_3839 IMG_3840

IMG_3841







IMG_3843

EWL-MH5







EWL-MH10









EWL-MH18







EWL-MH25 EWL-MH35

EWL-MH38







IMG_1585

IMG_1586







IMG_1588

IMG_1589







IMG_1591







IMG_1593

IMG_1594














IMG_1598 IMG_1599 IMG_1600







IMG_1601 IMG_1602








IMG_1604 IMG_1605 IMG_1606







EWL-MH40 EWL-MH41 EWL-MH42







EWL-MH43 EWL-MH44 EWL-MH








EWL-MH 2

EWL-MH3













EWL-MH14

EWL-MH15







EWL-MH16

EWL-MH17

EWL-MH19







EWL-MH21

EWL-MH22







EWL-MH24

EWL-MH26







EWL-MH28

EWL-MH29







EWL-MH30 EWL-

EWL-MH31

EWL-MH32







EWL-MH34

EWL-MH36



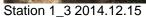




Station 1_1 2014.12.15

Station 1_2 2014.12.15







Station 1_4 2014.12.15



Station 2_1 2014.12.15



Station 2_2 2014.12.15

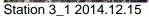


Station 2_3 2014.12.15




Station 2_4 2014.12.15







Station 3_2 2014.12.15



Station 3_3 2014.12.15



Station 3_4 2014.12.15



Station 4_1 2014.12.15



Station 4_2 2014.12.15



Station 4_3 2014.12.15



Station 4_4 2014.12.15



Station 5_1 2014.12.15



Station 5_2 2014.12.15



Station 5_3 2014.12.15



Station 5_4 2014.12.15

Photographs

Oversite of Pit Closure & Remediation

November 17, 2014

East White Lake 07-165

Vermilion Parish, LA

Photo ID	Photographer	Date	Time Stamp	Direction	Description
Pre-Excavation Photo 1	LRC	11/17/2014	11:19	E	General Pre-Excavation Conditions
Pre-Excavation Photo 2	LRC	11/17/2014	11:19	SE	General Pre-Excavation Conditions
Pre-Excavation Photo 3	LRC	11/17/2014	11:19	N	General Pre-Excavation Conditions
Pre-Excavation Photo 4	LRC	11/17/2014	11:20	WNW	General Pre-Excavation Conditions
Pre-Excavation Photo 5	LRC	11/17/2014	11:20	NW	General Pre-Excavation Conditions
Pre-Excavation Photo 6	LRC	11/17/2014	11:21	NE	General Pre-Excavation Conditions
Pre-Excavation Photo 7	LRC	11/17/2014	11:21	NE	General Pre-Excavation Conditions
Pre-Excavation Photo 8	LRC	11/17/2014	11:22	\mathbf{W}	General Pre-Excavation Conditions
Pre-Excavation Photo 9	LRC	11/17/2014	11:22		General Pre-Excavation Conditions
Pre-Excavation Photo 10	LRC	11/17/2014	11:22	\mathbf{E}	General Pre-Excavation Conditions
Pre-Excavation Photo 11	LRC	11/17/2014	11:22	NW	General Pre-Excavation Conditions
Pre-Excavation Photo 12	LRC	11/17/2014	11:22	NW	General Pre-Excavation Conditions
Pre-Excavation Photo 13	LRC	11/17/2014	11:22	N	General Pre-Excavation Conditions
Pre-Excavation Photo 14	LRC	11/17/2014	11:24	NE	General Pre-Excavation Conditions
Pre-Excavation Photo 15	LRC	11/17/2014	11:24	N	General Pre-Excavation Conditions
Pre-Excavation Photo 16	LRC	11/17/2014	11:24	\mathbf{W}	General Pre-Excavation Conditions
Pre-Excavation Photo 17	LRC	11/17/2014	11:26	${f E}$	General Pre-Excavation Conditions
Pre-Excavation Photo 18	LRC	11/17/2014	11:26		General Pre-Excavation Conditions
Pre-Excavation Photo 19	LRC	11/17/2014	11:26	\mathbf{S}	General Pre-Excavation Conditions
Pre-Excavation Photo 20	LRC	11/17/2014	11:26	\mathbf{S}	General Pre-Excavation Conditions
Pre-Excavation Photo 21	LRC	11/17/2014	11:27	E	General Pre-Excavation Conditions
DSCN0739	LRC	11/20/2014	11:29	N	Beginning of excavation.
DSCN0740	LRC	11/20/2014	11:29	NE	Same as above.
DSCN0741	LRC	11/20/2014	12:00	\mathbf{E}	Canal N of Sed 15 Area
DSCN0742	LRC	11/20/2014	12:51	\mathbf{W}	Soil - wet clay
DSCN0743	LRC	11/20/2014	12:52	\mathbf{W}	Same as above.
DSCN0744	LRC	11/20/2014	13:17	W	Same as above.
DSCN0745	LRC	11/21/2014	11:03		Continued Excavation
DSCN0746	LRC	12/1/2014	9:03	$\mathbf{s}\mathbf{w}$	Bank prior to sheet wall.
DSCN0747	LRC	12/1/2014	11:34	NE	Water level in excavated pit.
DSCN0748	LRC	12/1/2014	11:35	NW	Same as above.
DSCN0749	LRC	12/1/2014	4:34	SE	Same as above.
DSCN0750	LRC	12/1/2014	4:36	\mathbf{W}	Barge loaded with backfill.
DSCN0751	LRC	12/1/2014	4:36	\mathbf{W}	Same as above.
DSCN0752	LRC	12/1/2014	4:41	E-SE	Installing sheet wall.
DSCN0753	LRC	12/1/2014	4:43	S	Same as above.
DSCN0754	LRC	12/1/2014	4:45	S	Same as above.
DSCN0755	LRC	12/1/2014	4:45	\mathbf{S}	Same as above.
DSCN0756	LRC	12/2/2014	9:07	S	Installing sheet wall.
DSCN0757	LRC	12/2/2014	11:29	\mathbf{E}	Same as above.
DSCN0758	LRC	12/2/2014	11:29	\mathbf{E}	Same as above.
IMG_3765	TGC	12/2/2014	13:47	NE	Install of sheet piles, 22 total.
IMG_3766	TGC	12/2/2014	13:47	\mathbf{SW}	Same as above.
IMG_3767	TGC	12/2/2014	13:47	SE	Step-out excavation.
IMG_3768	TGC	12/2/2014	13:52	NE	Installation of eastern corner pile.
IMG_3769	TGC	12/2/2014	13:57	SE	Same as above.
IMG_3770	TGC	12/2/2014	13:59	\mathbf{E}	Same as above.
IMG_3771	TGC	12/2/2014	14:02	E	Using excavator bucket to push eastern corner sheet pile in place.
IMG_3772	TGC	12/2/2014	14:51	SW	Using excavator bucket to push western corner sheet pile in place.
IMG_3773	TGC	12/2/2014	16:02	SE	Completed Sheet pile wall.
IMG_3774	TGC	12/2/2014	16:02	N	Barge orientation at the end of the day.
IMG_3775	TGC	12/2/2014	16:02	NE	Completed Sheet pile wall and caution tape restored.
IMG_3776	TGC	12/3/2014	8:01	NE	Tugboat moving barge into place.
IMG_3777	TGC	12/3/2014	8:01	N	Same as above.

Photographs

Oversite of Pit Closure & Remediation

November 17, 2014

East White Lake 07-165

Vermilion Parish, LA

Photo ID	Photographer	Date	Time Stamp	Direction	Description
IMG_3778	TGC	12/3/2014	8:24	NE	Completed eastern soil plug between sheet piles and land.
IMG_3779	TGC	12/3/2014	8:25	NE	Pump mobilization.
IMG_3780	TGC	12/3/2014	8:25	E	Same as above.
IMG_3781	TGC	12/3/2014	8:47	SW	Completed western soil plug between sheet piles and land.
IMG_3782	TGC	12/3/2014	8:58	NE	Overall site progression with pumping, visible change in water line.
IMG 3783	TGC	12/3/2014	8:58	NE	Same as above.
IMG_3784	TGC	12/3/2014	9:25	\mathbf{S}	Beginning of step-out backfill.
IMG_3785	TGC	12/3/2014	9:25	NE	Filling of barge with water from excavation.
IMG_3786	TGC	12/3/2014	9:37	\mathbf{E}	Completed backfill of step-out area.
IMG_3787	TGC	12/3/2014	10:12	SE	Same as above.
IMG_3788	TGC	12/3/2014	10:33	\mathbf{sw}	Same as above.
IMG_3789	TGC	12/3/2014	11:35	SW	Same as above, and start berm construction.
IMG_3790	TGC	12/3/2014	12:51	SW	Progression of berm construction to support sheet pile.
IMG_3791	TGC	12/3/2014	12:52	NE	Setup for backfill/pumping.
IMG_3792	TGC	12/3/2014	14:22	W	Solids surfacing during backfill.
IMG_3793	TGC	12/3/2014	14:22	N	Progression of berm construction to prevent leaks into site.
IMG_3794	TGC	12/3/2014	14:23	N	Same as above, with solids movement occuring.
IMG_3795	TGC	12/3/2014	15:11	SW	Overview of site progress.
IMG_3796	TGC	12/3/2014	15:14	W	• 0
	TGC		15:28		Using excavator and tugboat to orient barges.
IMG_3797		12/3/2014	15:28	S SW	Berm progression and solids near the surface.
IMG_3798	TGC	12/3/2014			Same as above.
IMG_3799	TGC	12/3/2014	17:00	SE	Solids during backfill.
IMG_3800	TGC	12/3/2014	17:00	sw	Overall berm progress.
IMG_3801	TGC	12/3/2014	17:00	E	Overall Site progress.
IMG_3802	TGC	12/4/2014	7:20	S	Site condition in morning.
IMG_3803	TGC	12/4/2014	13:55	NE	Placement of silt boom.
IMG_3804	TGC	12/4/2014	13:55	sw	Same as above.
IMG_3805	TGC	12/4/2014	13:55	S	Alignment of barges.
IMG_3806	TGC	12/4/2014	13:56	\mathbf{S}	Caution tape around construction area.
IMG_3807	TGC	12/4/2014	14:21	W	Overview of site condition with caution tape and completed berm.
IMG_3808	TGC	12/4/2014	14:21	\mathbf{SW}	Same as above.
IMG_3809	TGC	12/4/2014	14:22	SE	Same as above.
IMG_3810	TGC	12/4/2014	14:22	S	Same as above.
IMG_3811	TGC	12/4/2014	14:22	\mathbf{E}	Same as above.
IMG_3812	TGC	12/4/2014	14:25	S	Same as above.
IMG_3813	TGC	12/4/2014	14:25	S	Same as above.
IMG_3814	TGC	12/4/2014	14:25	SW	Same as above.
IMG_3815	TGC	12/8/2014	8:08	S	Current site conditions in morning.
IMG_3817	TGC	12/8/2014	8:54	\mathbf{W}	Placement of oil boom and movement of barges.
IMG_3818	TGC	12/8/2014	10:23	E	Removal of pump for remediation area. Arrival of sump pump to remove solids from excavation
IMG_3819	TGC	12/8/2014	11:38	NE _	area.
IMG_3820	TGC	12/8/2014	11:41	E	Same as above.
IMG_3821	TGC	12/8/2014	11:46	E	Same as above.
IMG_3822	TGC	12/8/2014	12:15	S	Same as above.
IMG_3823	TGC	12/8/2014	12:22	S	Hooking up sump pump to discharge hose.
IMG_3824	TGC	12/8/2014	12:24	\mathbf{SW}	Using the excavator to lower pump into the site.
IMG_3825	TGC	12/8/2014	12:25	S	Same as above.
IMG_3826	TGC	12/8/2014	12:28	SW	Same as above.
			40.44		6 1
IMG_3827 IMG_3828	TGC TGC	12/8/2014 12/8/2014	12:41 12:52	S SW	Same as above. Same as above.

Photographs

Oversite of Pit Closure & Remediation

November 17, 2014

East White Lake 07-165

Vermilion Parish, LA

Photo ID	Photographer	Date	Time Stamp	Direction	Description
IMG_3829	TGC	12/8/2014	13:03	E	Same as above.
IMG_3830	TGC	12/8/2014	13:03	SE	Solids surfacing during backfill and pumping.
IMG_3831	TGC	12/8/2014	13:21	\mathbf{W}	Cleaning pump to remove organic debris.
IMG_3832	TGC	12/8/2014	13:29	SW	Creating a low point within the site for the water to gather.
IMG_3833	TGC	12/8/2014	13:31	\mathbf{W}	Laying visqueen to prepare for manual removal of muck.
IMG_3834	TGC	12/8/2014	13:37	\mathbf{SW}	Same as above.
IMG_3835	TGC	12/8/2014	14:00	\mathbf{W}	Manual removal of wet solids with excavator.
IMG_3836	TGC	12/8/2014	14:00	\mathbf{W}	Same as above.
IMG_3837	TGC	12/8/2014	14:37	\mathbf{SW}	Overall site progress.
IMG_3838	TGC	12/8/2014	14:37	\mathbf{SW}	Manual removal of wet solids with excavator.
IMG_3839	TGC	12/8/2014	15:00	\mathbf{S}	Using the excavator to lower pump into the site.
IMG_3840	TGC	12/8/2014	15:53	\mathbf{W}	Overall site conditions at the end of the day.
IMG_3841	TGC	12/8/2014	15:58	\mathbf{W}	Same as above.
IMG_3842	TGC	12/8/2014	16:12	\mathbf{SW}	Same as above.
IMG_3843	TGC	12/8/2014	16:12	\mathbf{SW}	Same as above.
DSCN0759	LRC	12/4/2014	8:19	\mathbf{SW}	Sheet wall installed. Water level in excavation.
DSCN0760	LRC	12/4/2014	8:19	S	Same as above.
DSCN0761	LRC	12/4/2014	11:56	\mathbf{SW}	Same as above.
EWL-MH 1	MMH	12/9/2014	7:36	\mathbf{SW}	Lowering pump to continue discharging water.
EWL-MH 2	MMH	12/9/2014	7:57	\mathbf{SW}	Continue excavating wet solids.
EWL-MH 3	ММН	12/9/2014	9:18	sw	Began backfilling where water was seeping through from marsh.
EWL-MH 4	MMH	12/9/2014	9:40	\mathbf{S}	Continue excavating wet solids.
EWL-MH 5	MMH	12/9/2014	10:47	\mathbf{S}	Same as above
EWL-MH 6	MMH	12/9/2014	12:53	\mathbf{SW}	Continue backfilling.
EWL-MH 7	MMH	12/9/2014	12:53	\mathbf{S}	Same as above
EWL-MH 8	MMH	12/9/2014	13:40	\mathbf{SW}	Same as above
EWL-MH 9	MMH	12/10/2014	9:08	N	Natural ground at sheet pilings on NE corner.
EWL-MH 10	MMH	12/10/2014	10:04	\mathbf{SW}	Continue backfilling.
EWL-MH 11	MMH	12/10/2014	12:42	\mathbf{W}	Compacting backfill.
EWL-MH 12	MMH	12/11/2014	8:53	W	Backfilled area prior to removing sheet wall.
EWL-MH 13	MMH	12/11/2014	9:12	E	South side of backfilled area prior to removing sheet wall.
EWL-MH 14	MMH	12/11/2014	9:12	N	Natural ground at sheet pilings on NW corner.
EWL-MH 15	MMH	12/11/2014	9:12	N	NE Side of backfilled area after sheet pile was removed.
EWL-MH 16	MMH	12/11/2014	10:18	NW	Removal of sheet wall.
EWL-MH 17	MMH	12/11/2014	10:28	\mathbf{W}	Sheet wall removal near completion.
EWL-MH 18	MMH	12/11/2014	14:15	N	Same as above
EWL-MH 19	MMH	12/11/2014	14:15	\mathbf{W}	Same as above
EWL-MH 20	MMH	12/11/2014	15:48	NE	Same as above
EWL-MH 21	MMH	12/12/2014	8:34	\mathbf{sw}	Topsoil placed on southern half of backfilled area.
EWL-MH 22	MMH	12/12/2014	11:00	W	Same as above Building up the slope to match natural grades on the NW
EWL-MH 23 EWL-MH 24	MMH MMH	12/12/2014 12/12/2014	11:05 12:46	NW W	and NE corners. Prior to compaction Same as above
EWL-MH 24 EWL-MH 25	MMH	12/12/2014	12:46 12:46	W	Same as above
EWL-MH 26	MMH	12/12/2014	12:48	N	Same as above
EWL-MH 27	MMH	12/12/2014	12:48	NE	Same as above
EWL-MH 28	MMH	12/15/2014	8:42	E	Prior to compaction, no settlement over weekend.
EWL-MH 29	MMH	12/15/2014	8:48	W	Same as above
EWL-MH 30	ММН	12/15/2014	8:48	SW/W	Began compaction
EWL-MH 31	MMH	12/15/2014	9:56	W	Began spreading topsoil over entire disturbed area
EWL-MH 32	ммн	12/15/2014	10:08	E	Continued spreading topsoil, slope meets natural grade at
EWL-MH 33	MMH	12/15/2014	10:30	NE	NE corner. Same as above

Photographs

Oversite of Pit Closure & Remediation

November 17, 2014

East White Lake 07-165

Vermilion Parish, LA

Photo ID	Photographer	Date	Time Stamp	Direction	Description
EWL-MH 34	MMH	12/15/2014	11:14	\mathbf{W}	Began rolling out matting.
EWL-MH 35	MMH	12/15/2014	11:15	\mathbf{sw}	Grass seed was spread over all topsoil
EWL-MH 36	MMH	12/15/2014	11:18	\mathbf{W}	Coconut matting was placed over entire disturbed area.
EWL-MH 37	MMH	12/15/2014	11:30	NW	Same as above
EWL-MH 38	MMH	12/15/2014	11:31	N	Same as above
EWL-MH 39	MMH	12/15/2014	11:56	N	Same as above
Station 1_1 2014.12.15	MMH	12/15/2014	13:44	N/NE	Final permit photograph
Station 1_2 2014.12.15	MMH	12/15/2014	13:44	NE	Final permit photograph
Station 1_3 2014.12.15	MMH	12/15/2014	13:44	E	Final permit photograph
Station 1_4 2014.12.15	MMH	12/15/2014	13:44	E/SE	Final permit photograph
Station 2_1 2014.12.15	MMH	12/15/2014	13:45	NW/N	Final permit photograph
Station 2_2 2014.12.15	MMH	12/15/2014	13:45	N	Final permit photograph
Station 2_3 2014.12.15	MMH	12/15/2014	13:45	NE	Final permit photograph
Station 2_4 2014.12.15	MMH	12/15/2014	13:45	E	Final permit photograph
Station 3_1 2014.12.15	MMH	12/15/2014	13:46	NW	Final permit photograph
Station 3_2 2014.12.15	MMH	12/15/2014	13:46	N	Final permit photograph
Station 3_3 2014.12.15	MMH	12/15/2014	13:46	N/NE	Final permit photograph
Station 3_4 2014.12.15	MMH	12/15/2014	13:46	NE	Final permit photograph
Station 4_1 2014.12.15	MMH	12/15/2014	13:47	\mathbf{W}	Final permit photograph
Station 4_2 2014.12.15	MMH	12/15/2014	13:47	NW	Final permit photograph
Station 4_3 2014.12.15	MMH	12/15/2014	13:47	N	Final permit photograph
Station 4_4 2014.12.15	MMH	12/15/2014	13:47	N/NE	Final permit photograph
Station 5_1 2014.12.15	MMH	12/15/2014	13:47	S/SW	Final permit photograph
Station 5_2 2014.12.15	MMH	12/15/2014	13:47	\mathbf{W}	Final permit photograph
Station 5_3 2014.12.15	MMH	12/15/2014	13:47	W/NW	Final permit photograph
Station 5_4 2014.12.15	MMH	12/15/2014	13:47	NW	Final permit photograph
EWL-MH 40	MMH	12/15/2015	14:10	N	Cleaned barge ready for demobe.
EWL-MH 41	MMH	12/15/2014	14:19	\mathbf{W}	Spud barge ready for demobe.
EWL-MH 42	MMH	12/15/2014	14:26	N	Cleaned barge ready for demobe.
EWL-MH 43	MMH	12/15/2014	14:28	SE	Demobing site.
EWL-MH 44	MMH	12/15/2014	14:28	SE	Demobing site.
EWL-MH 45	MMH	12/15/2014	14:28	SE	Demobing site.
IMG_1584	LRC	12/15/2014	11:44	NW	Coconut matting placed over entire disturbed area.
IMG_1585	LRC	12/15/2014	11:44	N-NW	Same as above.
IMG_1586	LRC	12/15/2014	11:44	N	Same as above.
IMG_1587	LRC	12/15/2014	11:44	N-NE	Same as above.
IMG_1588	LRC	12/15/2014	11:55	NW	Same as above.
IMG_1589	LRC	12/15/2014	11:55	N	Same as above.
IMG_1590	LRC	12/15/2014	12:06	S-SE	Same as above.
IMG_1591	LRC	12/15/2014	12:06	S-SE	Same as above.
IMG_1592	LRC	12/15/2014	12:06	S-SW	Same as above.
IMG_1593	LRC	12/15/2014	12:06	\mathbf{W}	Same as above.
IMG_1594	LRC	12/15/2014	12:18	S-SW	Coconut matting placed and boom removed.
IMG_1595	LRC	12/15/2014	12:18	S-SW	Same as above.
IMG_1596	LRC	12/15/2014	12:18	S-SW	Same as above.
IMG_1597	LRC	12/15/2014	12:18	S-SW	Same as above.
IMG_1598	LRC	12/15/2014	12:18	S-SW	Same as above.
IMG_1599	LRC	12/15/2014	12:18	S-SW	Same as above.
IMG_1600	LRC	12/15/2014	12:18	S	Same as above.
IMG_1601	LRC	12/15/2014	12:18	\mathbf{S}	Same as above.
IMG_1602	LRC	12/15/2014	12:19	NE	Bank N across canal from SED 15 area
IMG_1603	LRC	12/15/2014	12:19	NE	Bank N across canal from SED 15 area
IMG_1604	LRC	12/15/2014	12:19	E	Bank N across canal from SED 15 area
IMG_1605	LRC	12/16/2014	12:19	E	Bank N across canal from SED 15 area
IMG_1606	LRC	12/17/2014	12:19	N	Bank N across canal from SED 15 area



Pre-Excavation Photo 1- E



Pre-Excavation Photo 2 - SE



Pre-Excavation Photo 3 - N



Pre-Excavation Photo 4 - WNW



Pre-Excavation Photo 5 - NW



Pre-Excavation Photo 6 - NE



Pre-Excavation Photo 7 - NE



Pre-Excavation Photo 8 - W



Pre-Excavation Photo 9



Pre-Excavation Photo 10 - E



Pre-Excavation Photo 11 - NW



Pre-Excavation Photo 12 - NW



Pre-Excavation Photo 13 - N



Pre-Excavation Photo 14 - NE



Pre-Excavation Photo 15 - N



Pre-Excavation Photo 16 - W




Pre-Excavation Photo 17 - E



Pre-Excavation Photo 18







Pre-Excavation Photo 20 - S



Pre-Excavation Photo 21 - E



DSCN0739



DSCN0740



DSCN0741













DSCN0746 **DSCN0745**







DSCN0749









DSCN0751

DSCN0753







DSCN0755

DSCN0756







DSCN0757

DSCN0758

IMG_3765













IMG_3770 IMG_3771













IMG_3775 IMG_3776













IMG_3781









IMG_3786







IMG_3788

IMG_3789













IMG_3794









IMG_3798







IMG_3801













IMG_3803 DSCN0761







IMG_3806







IMG_3809







IMG_3813







IMG_3817

IMG_3815

















IMG_3822

IMG_3823















IMG_3829

















IMG_3835







IMG_3837

IMG_3838







IMG_3839 IMG_3840

IMG_3841







IMG_3843

EWL-MH5







EWL-MH10









EWL-MH18







EWL-MH25 EWL-MH35

EWL-MH38







IMG_1585

IMG_1586







IMG_1588

IMG_1589







IMG_1591







IMG_1593

IMG_1594














IMG_1598 IMG_1599 IMG_1600







IMG_1601 IMG_1602








IMG_1604 IMG_1605 IMG_1606







EWL-MH40 EWL-MH41 EWL-MH42







EWL-MH43 EWL-MH44 EWL-MH








EWL-MH 2

EWL-MH3













EWL-MH14

EWL-MH15







EWL-MH16

EWL-MH17

EWL-MH19







EWL-MH21

EWL-MH22







EWL-MH24

EWL-MH26







EWL-MH28

EWL-MH29







EWL-MH30 EWL-

EWL-MH31

EWL-MH32







EWL-MH34

EWL-MH36








Station 1_1 2014.12.15

Station 1_2 2014.12.15







Station 1_4 2014.12.15



Station 2_1 2014.12.15



Station 2_2 2014.12.15



Station 2_3 2014.12.15



Station 2_4 2014.12.15



Station 3_1 2014.12.15



Station 3_2 2014.12.15



Station 3_3 2014.12.15



Station 3_4 2014.12.15



Station 4_1 2014.12.15



Station 4_2 2014.12.15



Station 4_3 2014.12.15



Station 4_4 2014.12.15



Station 5_1 2014.12.15



Station 5_2 2014.12.15



Station 5_3 2014.12.15



Station 5_4 2014.12.15

Table 1 Photo Log East White Lake Property Vermilion Parish, LA

Photo ID	Photographer	Date	Direction	Description
010515 001	RCT	1/5/2015	Northwest	WL-1, hand augering
010515 002	RCT	1/5/2015	East	WL-1 0-2' bgs
010515 003	RCT	1/5/2015	East	WL-1 2-4' bgs
010515 004	RCT	1/5/2015	East	WL-1 4-5.5' bgs
010515 005	RCT	1/5/2015	North	WL-1 5.5-9' bgs (top to right)
010515 006	RCT	1/5/2015	North	WL-1 9-13' bgs (top to right)
0010515 007	RCT	1/5/2015	East	WL-2 0-2' bgs
010515 008	RCT	1/5/2015	East	WL-2 2-4' bgs
010515 009	RCT	1/5/2015	East	WL-2 4-6' bgs
010515 010	RCT	1/5/2015	East	WL-2 6-8' bgs
010515 011	RCT	1/5/2015	East	WL-2 8-10' bgs
010515 012	RCT	1/5/2015	East	WL-2 10-12' bgs
010515 013	RCT	1/5/2015	East	WL-2 12-14' bgs
010515 014	RCT	1/5/2015	East	WL-2 14-16' bgs
010515 015	RCT	1/5/2015	North	WL-2 location
010615 001	RCT	1/6/2015	West	WL-3 0-2' bgs
010615 002	RCT	1/6/2015	West	WL-3 2-4' bgs
010615 003	RCT	1/6/2015	West	WL-3 4-5' bgs
010615 004	RCT	1/6/2015	West	WL-3 5-10' bgs
010615 005	RCT	1/6/2015	West	WL-3 10-15' bgs
010615 006	RCT	1/6/2015	South	WL-3 location
010615 007	RCT	1/6/2015	South	WL-4 0-2' bgs
010615 008	RCT	1/6/2015	South	WL-4 2-4' bgs
010615 009	RCT	1/6/2015	South	WL-4 4-12.5' bgs
010615 010	RCT	1/6/2015	North	WL-4 location
010615 011	RCT	1/6/2015	North	WL-5 location
010615 012	RCT	1/6/2015	West	WL-5 0-2' bgs
010615 012A	RCT	1/6/2015	West	WL-5 2-13' bgs

07-47 RCT Photo log ICON Work January 2015

East White Lake Property Vermilion Parish, LA

Photo ID	Photographer	Date	Direction	Description
010615 013	RCT	1/6/2015	West	WL-6 0-2' bgs
010615 014	RCT	1/6/2015	South	WL-6 2-4' bgs
010615 015	RCT	1/6/2015	South	WL-6 4-6' bgs
010615 016	RCT	1/6/2015	South	WL-6 6-8' bgs
010615 017	RCT	1/6/2015	South	WL-6 8-10' bgs
010615 018	RCT	1/6/2015	South	WL-6 10-13' bgs
010615 019	RCT	1/6/2015	South	WL-6 locatin with well
010615 020	RCT	1/6/2015	West	WL-7 0-2' bgs
010615 021	RCT	1/6/2015	West	WL-7 location
010615 022	RCT	1/6/2015	West	WL-7 2-4' bgs
010615 023	RCT	1/6/2015	West	WL-7 4-6' bgs
010615 024	RCT	1/6/2015	West	WL-7 6-8' bgs
010715 001	RCT	1/7/2015	North	WL-8 location
010715 002	RCT	1/7/2015	Northeast	WL-8 0-2' bgs
010715 003	RCT	1/7/2015	Northeast	WL-8 2-4' bgs
010715 004	RCT	1/7/2015	Northeast	WL-8 4-6' bgs
010715 005	RCT	1/7/2015	Northeast	WL-8 6-8' bgs

07-47 RCT Photo log ICON Work January 2015







010515 002

010515 003







010515 004 010515 005

010515 006













010515 011 010515 012













010615 002 010615 003







010615 005

010615 006







010615 007 010615 008 010615 009













010615 012A 010615 013 010615 014









010615 017







010615 019

010615 020

010615 018

















010715 001 010715 002 010615 024







010715 003 010715 004 010715 005