



## **2017 COASTAL MASTER PLAN** BUILDING ON OUR COMMITMENT TO PROTECT AND RESTORE OUR COAST

**NOAA Briefing** 




Bren Haase| September 8, 2016

### **RESPONDING TO THE CRISIS:** LOUISIANA'S COASTAL PROGRAM SINCE 2007

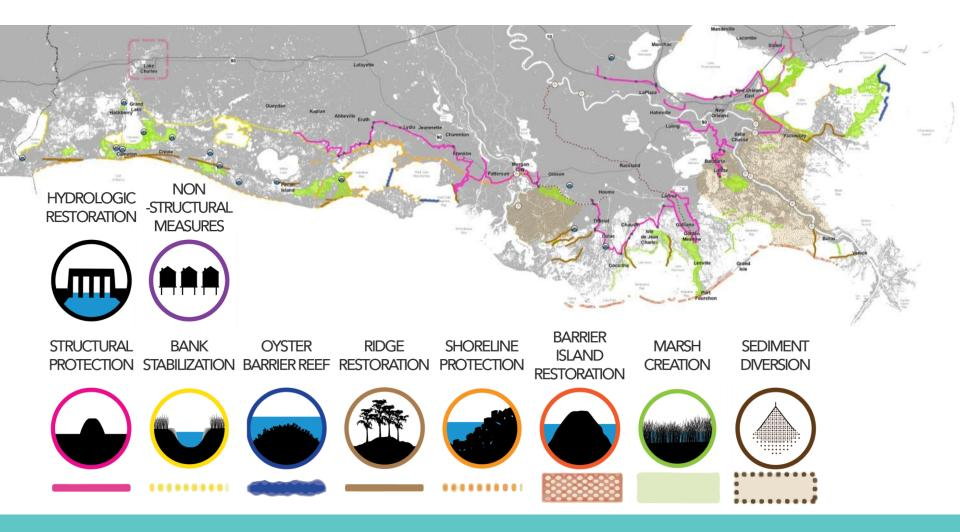


## **2012 COASTAL MASTER PLAN**

- Built on world class science and engineering
- Evaluated hundreds of existing project concepts
- Incorporated extensive public input and review
- Resource constrained
   Funding, water, sediment
- Identified investments that will pay off, not just for us, but for our children and grandchildren



## LOUISIANA'S 2012 COMPREHENSIVE MASTER PLAN FOR A SUSTAINABLE COAST



## A FRAMEWORK TO MAKE DECISIONS

#### THE ANALYTICAL CHALLENGE

- Complex Coastal Environment
- 50 Year Planning Horizon
- Uncertain Future Scenarios
- Multiple Project Types
- Diverse Community Needs

#### NO OPTIMAL SOLUTIONS

- Risk Reduction (Structural or Nonstructural) vs. Restoration
- Near-Term Benefits vs.
  Long-Term Sustainability
- Different Stakeholder
  Preferences




## **OBJECTIVES OF THE COASTAL MASTER PLAN**



## SO WHY ANOTHER PLAN?

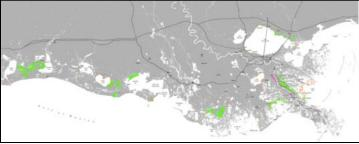
- It's required by law to be updated every five years
- Allows the state to respond to changes on the ground and public input as well as innovations in science, engineering, and policy
- Advances a comprehensive and integrated approach to protecting and restoring the communities of Coastal Louisiana

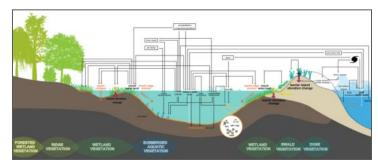


## WHAT WILL BE DIFFERENT ABOUT THE 2017 COASTAL MASTER PLAN?

- Improved science and technical analysis
- Incorporating new ideas and information
- Focus on flood risk reduction and resilience
- Emphasis on communities







## **PLANNING TEAM**



- Karim Belhadjali
- Bren Haase
- Mandy Green
- Melanie Saucier

- Ashley Cobb
- Andrea Galinski
- Zach Rosen

#### SUPPORTED BY:









### **TECHNICAL TEAM COLLABORATIVE TEAM OF OVER 70 EXPERTS**





U N

Experience | Innovation | Results

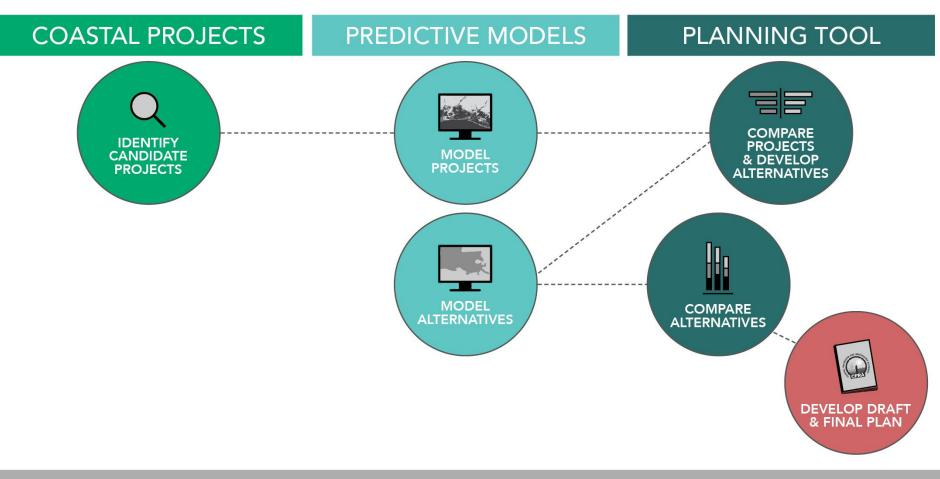
CORPORATION

CONSULTANTS

INC.

ERSITY

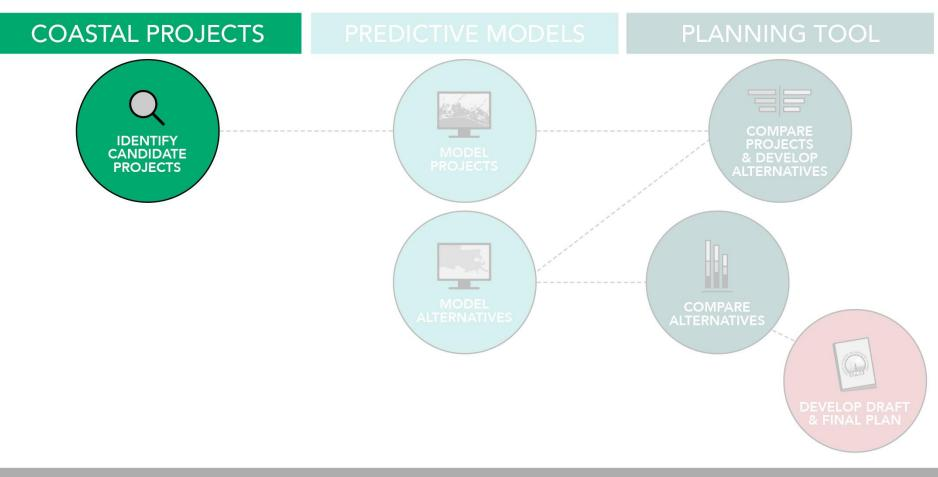
## **DEVELOPING THE COASTAL MASTER PLAN**



#### OUTREACH & ENGAGEMENT

2017 Coastal Master Plan

## **DEVELOPING THE COASTAL MASTER PLAN**

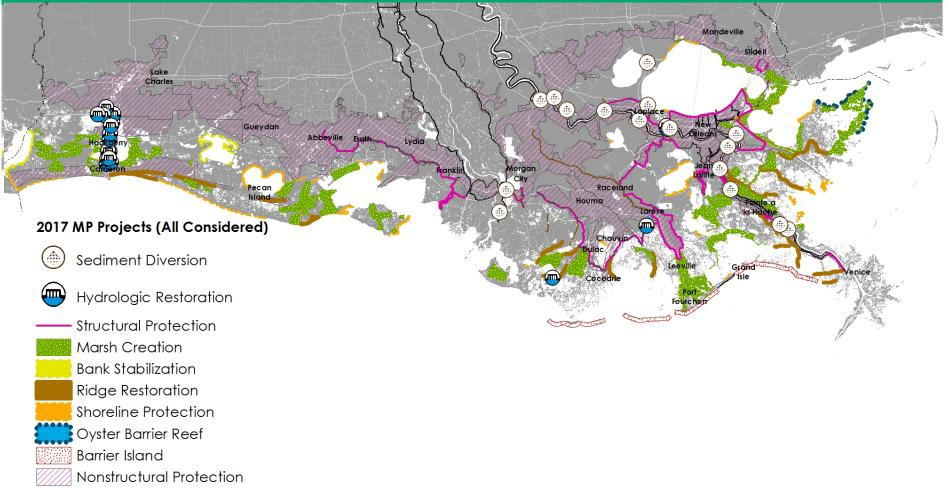


#### OUTREACH & ENGAGEMENT

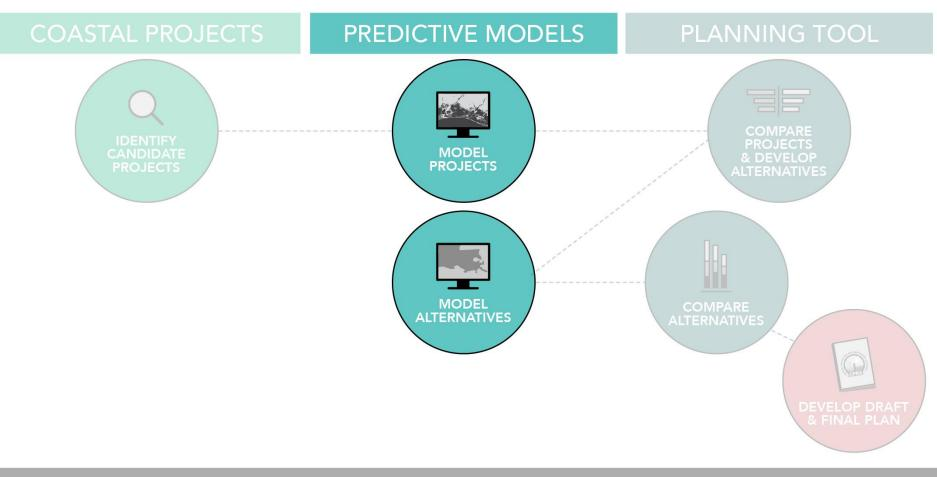
2017 Coastal Master Plan

## **PLANNING FRAMEWORK**

#### COASTAL PROJECTS



## **DEVELOPING THE COASTAL MASTER PLAN**



#### OUTREACH & ENGAGEMENT

2017 Coastal Master Plan

## **PLANNING FRAMEWORK**

#### **PREDICTIVE MODELS**



#### SURGE/WAVES AND RISK ASSESSMENT MODEL

#### ENVIRONMENTAL AND RISK SCENARIOS







PRECIPITATION

**EVAPOTRANSPIRATION** 

SUBSIDENCE









SEA LEVEL RISE

STORM FREQUENCY

STORM INTENSITY

#### OUTREACH & ENGAGEMENT

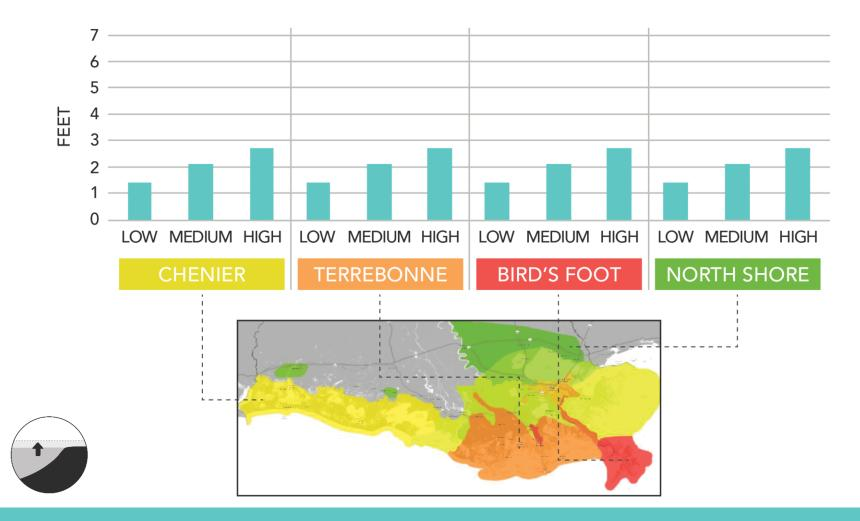
2017 Coastal Master Plan

## **ENVIRONMENTAL SCENARIOS**

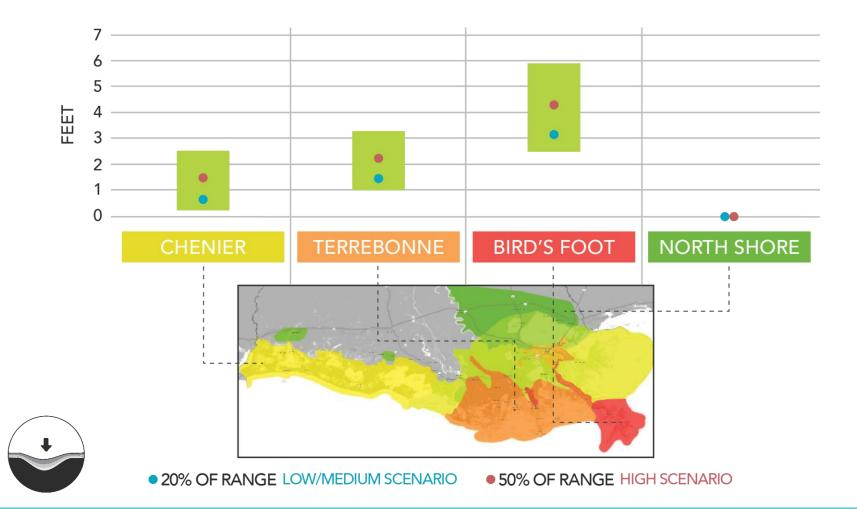
SCENARIO	PRECIP	ET	SEA LEVEL RISE	SUBSIDENCE	STORM FREQUENCY	AVG. STORM INTENSITY
2017 COASTAL MASTER PLAN						
LOW	>HISTORICAL	<historical< td=""><td>1.41'</td><td>20% OF RANGE</td><td>-28%</td><td>+10.0%</td></historical<>	1.41'	20% OF RANGE	-28%	+10.0%
MEDIUM	>HISTORICAL	HISTORICAL	2.07'	20% OF RANGE	-14%	+12.5%
HIGH	HISTORICAL	HISTORICAL	2.72'	50% OF RANGE	0%	+15.0%
COMPARED TO 2012 COASTAL MASTER PLAN						
MODERATE	>HISTORICAL	HISTORICAL	0.89'	20% OF RANGE	0%	+10.0%
LESS OPTIMISTIC	HISTORICAL	>HISTORICAL	1.48'	50% OF RANGE	+2.5%	+20.0%

(FEET/50 YEARS)

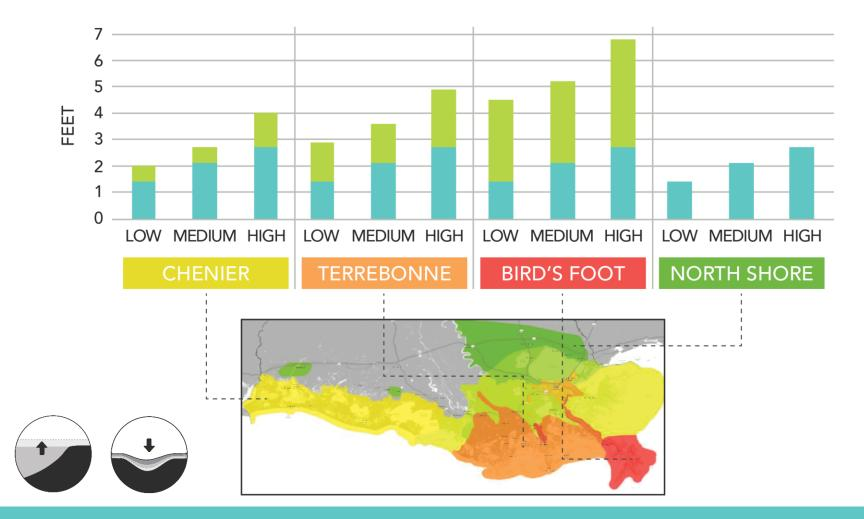
### RELATIVE SEA LEVEL RISE OVER 50 YEARS SEA LEVEL RISE



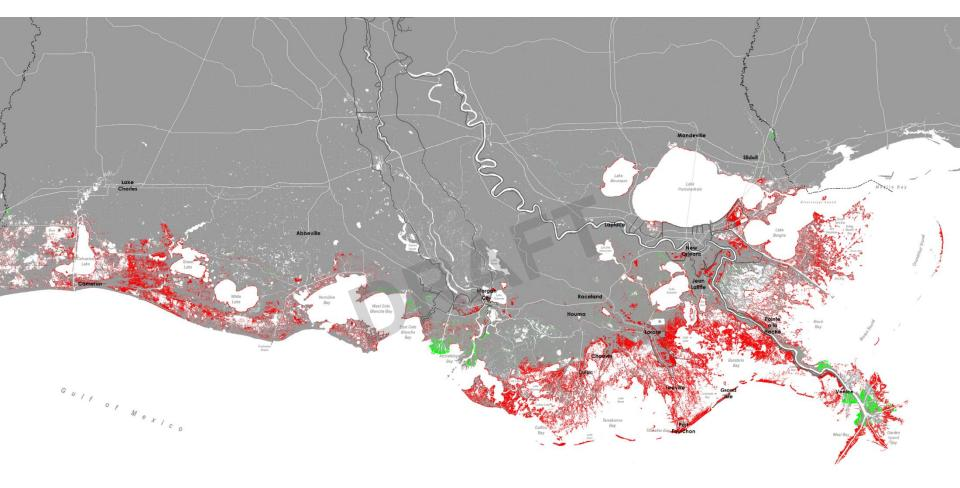
## **SUBSIDENCE RANGES**



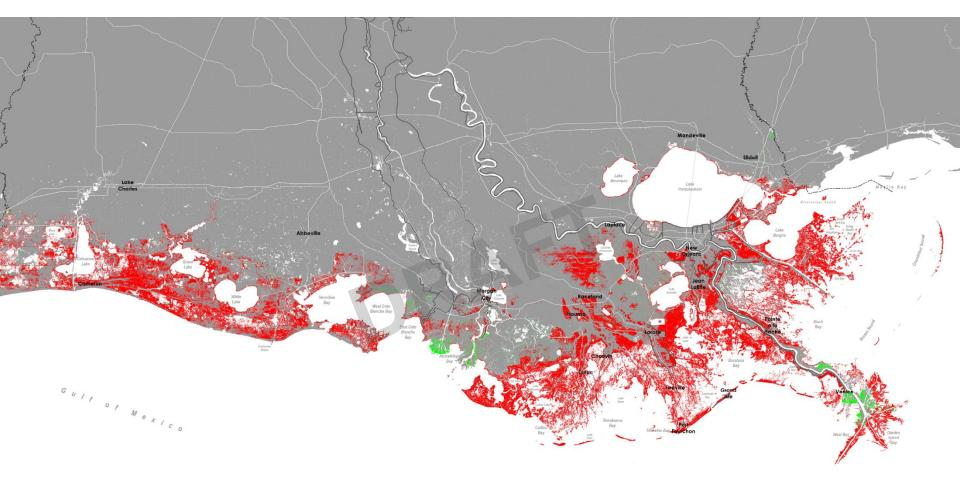
### RELATIVE SEA LEVEL RISE OVER 50 YEARS SEA LEVEL RISE + SUBSIDENCE



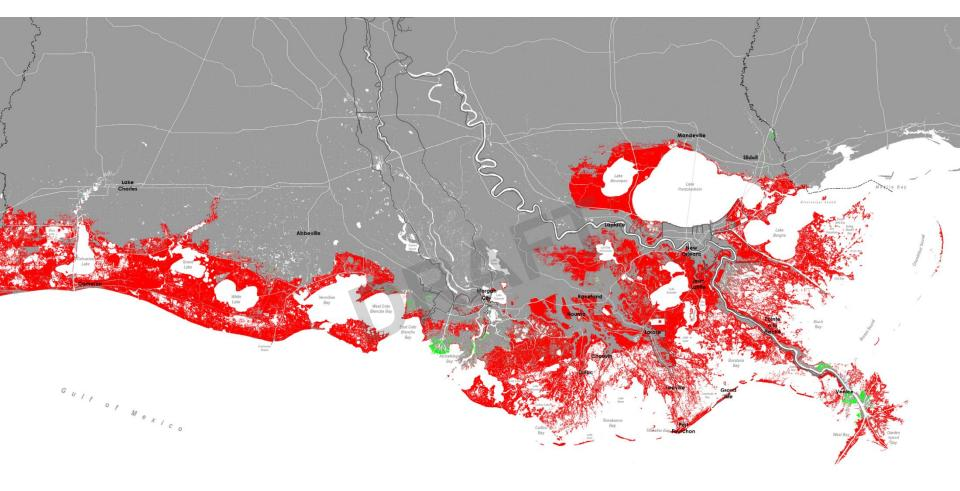
### PREDICTED LAND CHANGE FUTURE WITHOUT ACTION - YEAR 50, LOW SCENARIO



### PREDICTED LAND CHANGE FUTURE WITHOUT ACTION - YEAR 50, MEDIUM SCENARIO



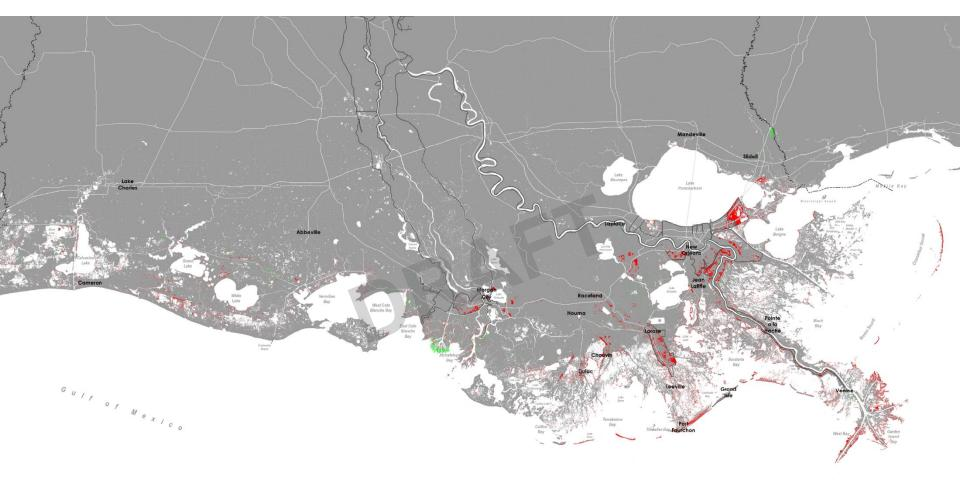
### **PREDICTED LAND CHANGE** FUTURE WITHOUT ACTION - YEAR 50, HIGH SCENARIO



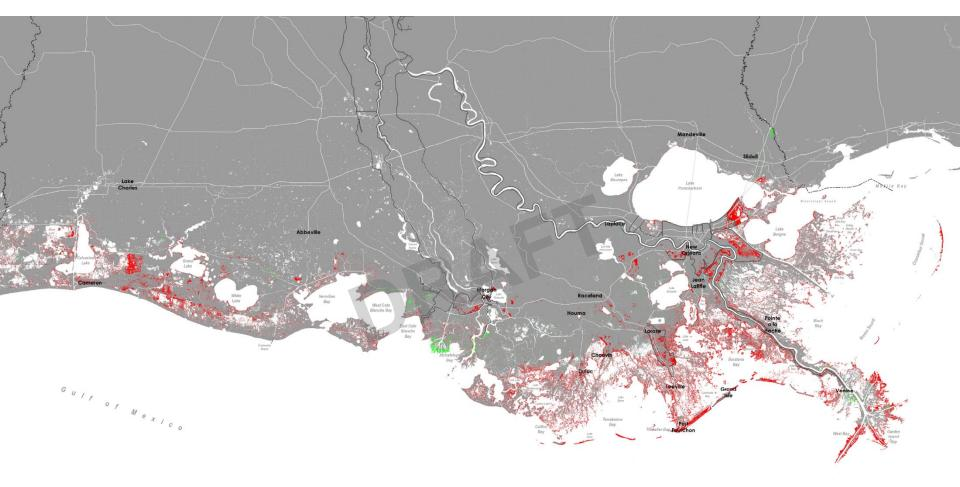
### PREDICTED LAND CHANGE FUTURE WITHOUT ACTION - YEAR 50



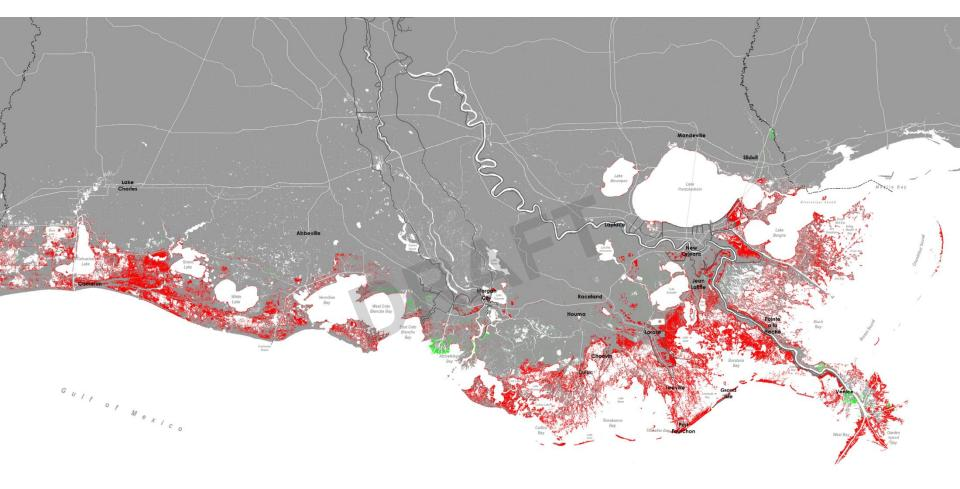
### PREDICTED LAND CHANGE FUTURE WITHOUT ACTION - YEAR 10, HIGH SCENARIO



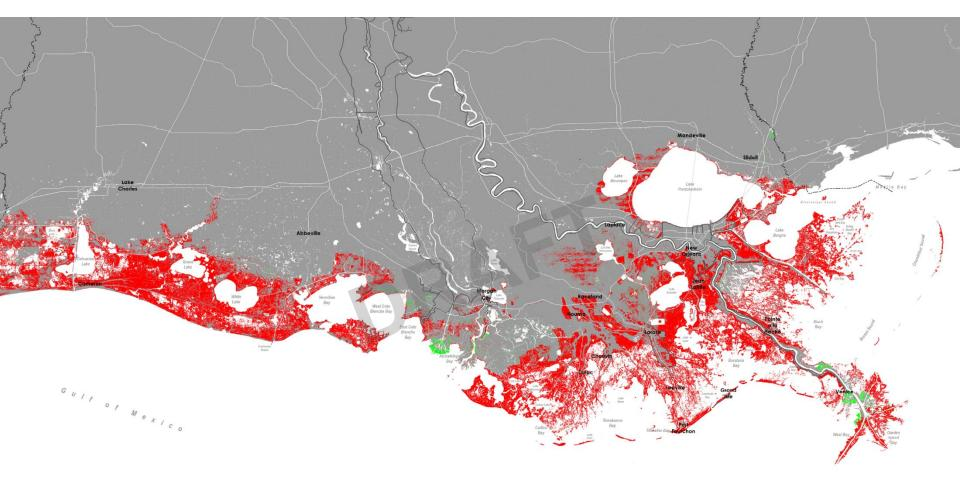
### PREDICTED LAND CHANGE FUTURE WITHOUT ACTION - YEAR 20, HIGH SCENARIO



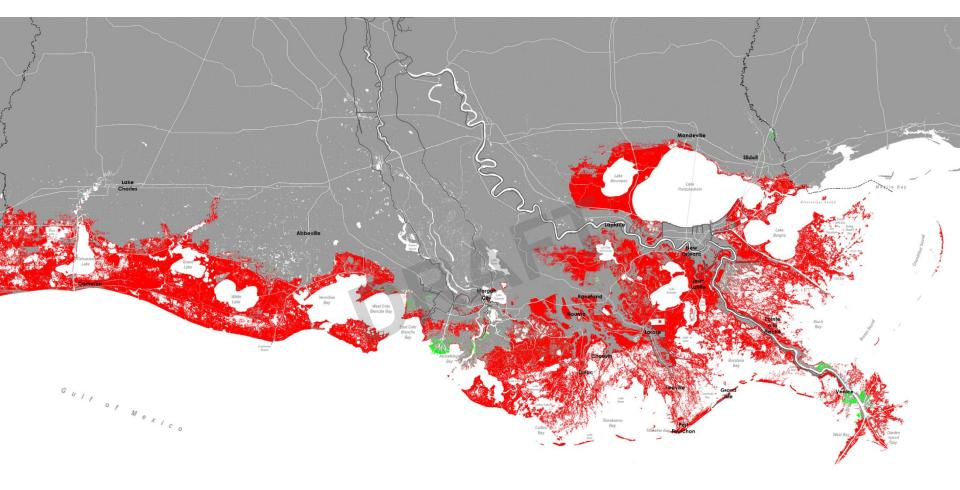
### PREDICTED LAND CHANGE FUTURE WITHOUT ACTION - YEAR 30, HIGH SCENARIO



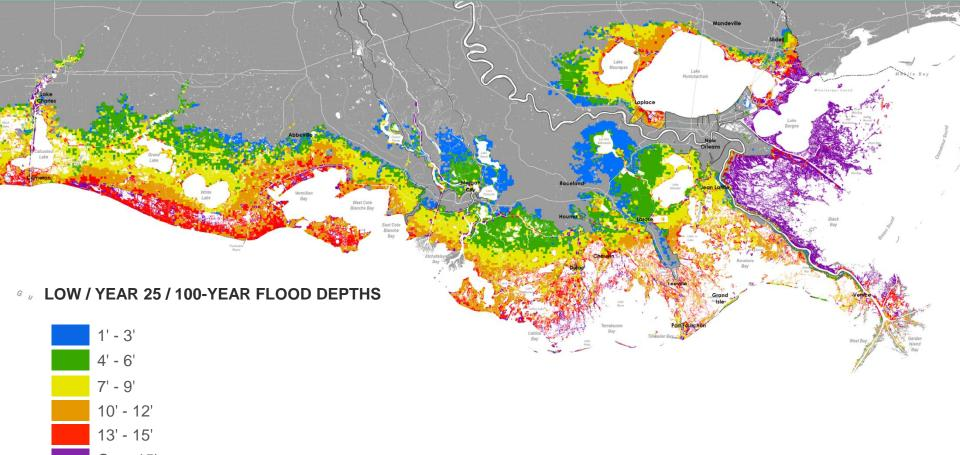
### **PREDICTED LAND CHANGE** FUTURE WITHOUT ACTION - YEAR 40, HIGH SCENARIO



### **PREDICTED LAND CHANGE** FUTURE WITHOUT ACTION - YEAR 50, HIGH SCENARIO

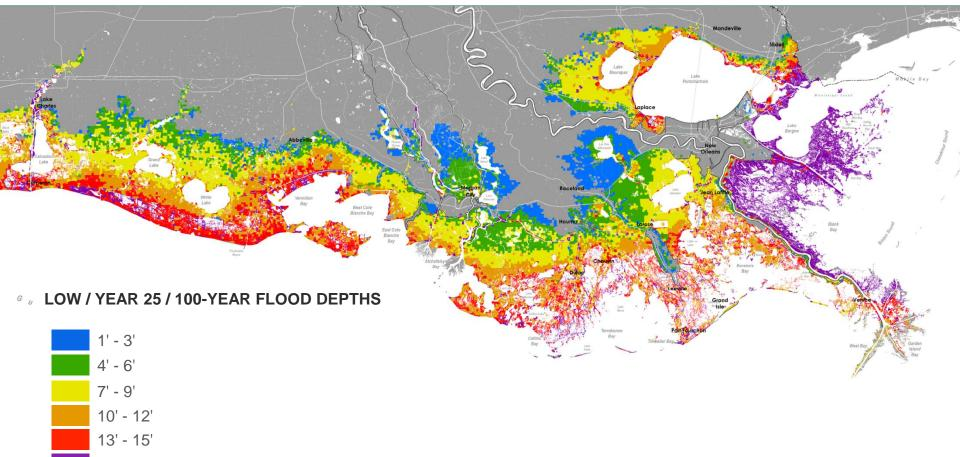


### PREDICTED FLOOD DEPTHS FUTURE WITHOUT ACTION YEAR 10, LOW SCENARIO, 100-YEAR EVENT



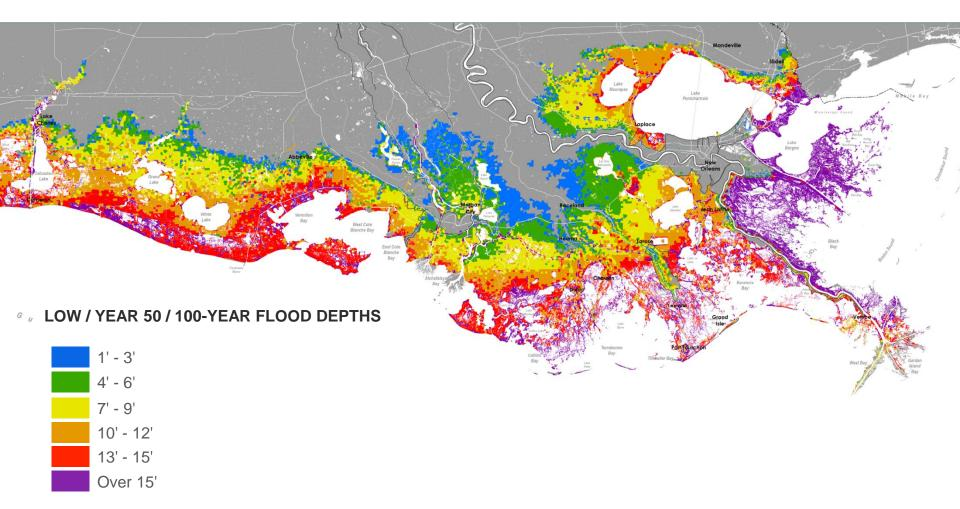
Over 15'

### PREDICTED FLOOD DEPTHS FUTURE WITHOUT ACTION YEAR 25, LOW SCENARIO, 100-YEAR EVENT

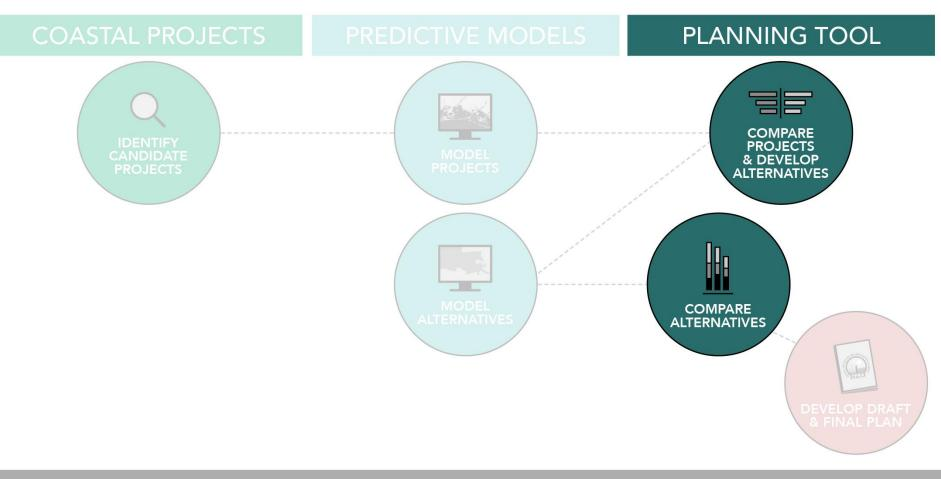


Over 15'

### PREDICTED FLOOD DEPTHS FUTURE WITHOUT ACTION YEAR 50, LOW SCENARIO, 100-YEAR EVENT



## **DEVELOPING THE COASTAL MASTER PLAN**



#### OUTREACH & ENGAGEMENT

2017 Coastal Master Plan

## **PLANNING FRAMEWORK**

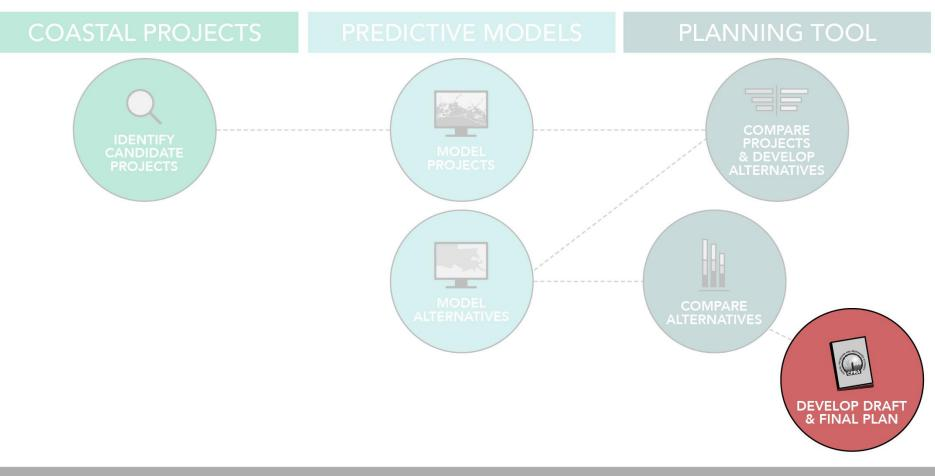
#### PLANNING TOOL

#### DECISION DRIVERS

#### METRICS



## **DEVELOPING THE COASTAL MASTER PLAN**



#### OUTREACH & ENGAGEMENT

2017 Coastal Master Plan

## **OUTREACH & ENGAGEMENT**



#### OUTREACH & ENGAGEMENT

2017 Coastal Master Plan

## FRAMEWORK DEVELOPMENT TEAM



## **FOCUS GROUPS**

- Key industries or stakeholder groups that are impacted by land loss and large scale protection and restoration efforts
- Focus Groups:
  - Community
  - Energy and Industry
  - Fisheries
  - Landowners
  - Navigation



## SCIENCE AND ENGINEERING BOARD

NAME	ORGANIZATION	EXPERTISE	
Carl Friedrichs	VIMS, William & Mary	Coastal Geoscience	
Dan Childers	Arizona State University	Wetlands	
Ed Houde	University of Maryland	Fisheries	
Jen Irish	Virginia Tech	Risk	
Len Shabman	Resources for the Future	Economics	
Margaret Davidson		Natural Resource/Economic Policies	
Marius Sokolewicz	Royal Haskoning	Coastal Modeling	
Michael Orbach	Duke University	Socio-Economics	
Sandra Knight	WaterWonks, LLC	Water Resources	
William Fulton	Rice University	Urban Planning	

## **TECHNICAL ADVISORY COMMITTEES**

### **PREDICTIVE MODELS**

- John Callaway, University of San Francisco
- Scott Hagen, Louisiana State University
- Courtney Harris, Virginia Institute of Marine Sciences
- Wim Kimmerer, San Francisco State University
- Mike Waldon, US Fish and Wildlife Services (retired)

### RESILIENCY

- Daniel Aldrich, Northeastern University
- Diane Austin, University of Arizona
- Gavin Smith, University of North Carolina
- Dan Zarrilli, City of New York, Mayor's Office of Recovery & Resiliency

### CITIZEN ENGAGEMENT EARLY FALL 2016

- Host 4 community meetings across coastal Louisiana
  - Partner with local organizations when possible
- Focus on receiving feedback on draft lists of potential projects at the basin scale
- Use information from project modeling and alternative formulation to inform facilitated discussions
- Use feedback to inform development of the draft plan



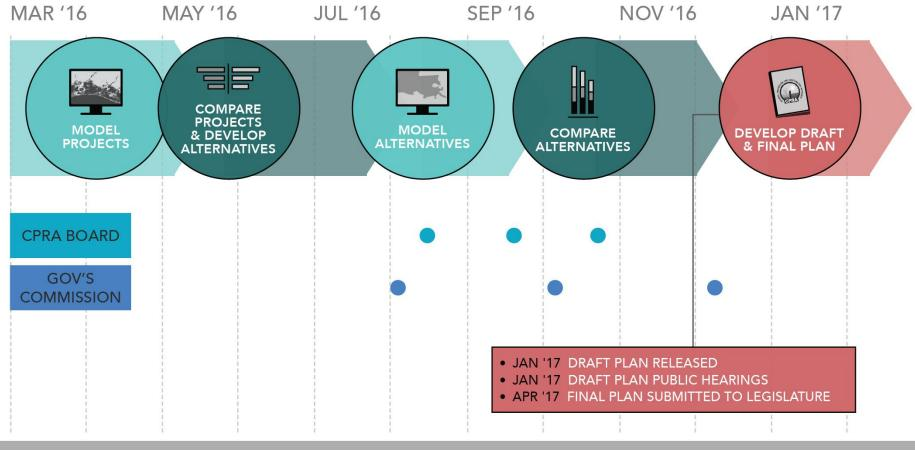


# PARISH ENGAGEMENT

- Roundtable format in multiple locations
- Targeted attendees
  - Parish Presidents
  - Chief Administrative Officers
  - Floodplain Managers
  - Coastal Zone Managers
  - Public Works Directors
  - Levee Districts

- Schedule:
  - Round 1: May 25 and 26, 2016
  - Round 2: October 2016
  - Round 3: January 2017

### TIMELINE



#### OUTREACH & ENGAGEMENT

2017 Coastal Master Plan





# QUESTIONS?





Karim Belhadjali | August 10, 2016