
# Parish Data Submission

Electronic Transmission of LCMP Permit Data for SONRIS Online Permitting System

Jon A. Truxillo

### Presentation Outline

- Submission Procedures
- Required Data Submissions
- Sample Forms



When submitting LCP Code Sheets, Wetland Value Assessment (WVA) Models, Public Notices, Field Investigation Forms, and other supporting documentation to the State Program – the procedure is to save the file as a .pdf and name it according to the following format:


The P#\_, the date of submission, \_and a brief two or more letter identifier

For example, for the LCP Code Sheet for P20170001, sent on January 1, 2017: the file name would be:

P2017001\_01012017\_CS

Similarly for the Habitat Impacts Code Sheet, Public Notice and Wetlands Valuation Assessment sent on January 15, 2017

P2017001\_01152017\_hi
P2017001\_01152017\_pn
P2017001\_01152017\_wva



- The .pdf data files should be attached to an email and sent to both jon.truxillo@la.gov and donna.thompson@la.gov.
- The email must be titled with the P# for the file and Parish Data Submission for proper routing. You must send a separate email for each permit number.
- For example for an email submitting data for P2017001, the subject line of the email would read:
- P2017001 Parish Data Submission

## Required data submissions

- Code Sheets
- Habitat Impact Sheets
- Habitat Benefits Sheets
- Permit Authorizations
- Field Reports
- WVAs
- Public Notices
- NAJs
- HMIs
- Proof of Mitigation
- Mitigation Notes

```
*_cs
```

\*\_hi

\*\_hb

\*\_au

\*\_fr

\*\_wva

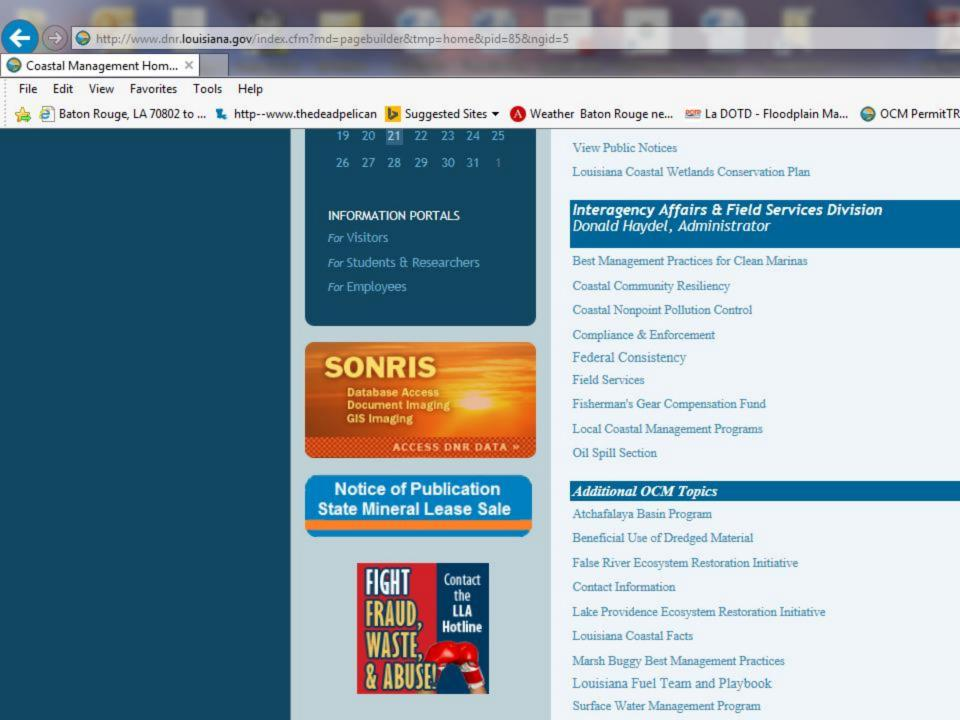
\*\_pn

\*\_naj

\*\_hmi

\*\_pom

\*\_mn/coe/ocm/ect.



#### Local Coastal Programs Handbook

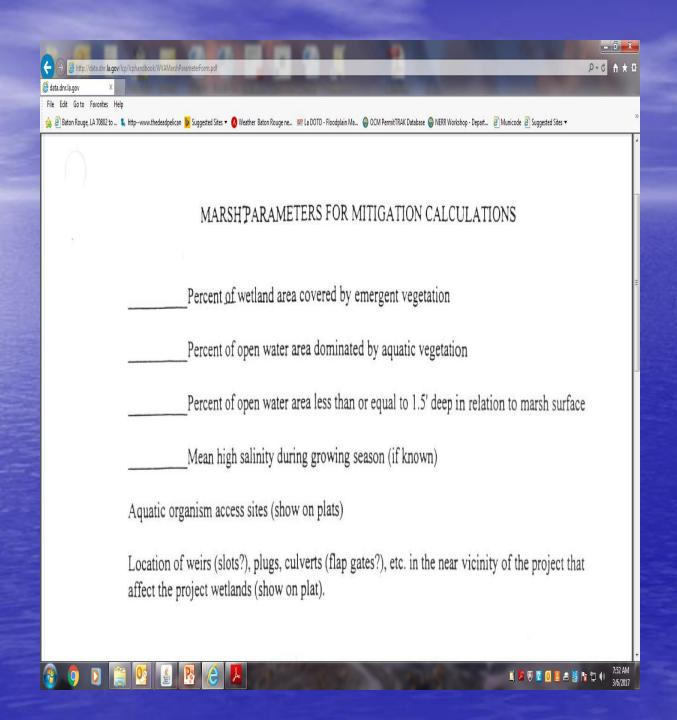
ntroduction and Purpose	4
egislative History	5
State Regulations	5
Federal	5
Office of Coastal Management (OCM)	12
Permit Section	12
Mitigation Section	12
Louisiana Coastal Wetlands Conservation Plan Coordinator	13
Mapping and Support Services Section	14
Public Information and Education Section.	14
Local Coastal Programs Section	15
Coastal Nonpoint Pollution Control Program	15
Coastal and Estuarine Land Conservation Program	15
Consistency Section	15
OCM Oil Spill, NRDA and the Regional Restoration Plan	16
Field Services, Compliance, and Fisherman's Gear	17
Vetlands Defined	18
lasic Permit Information	27
General Mitigation Information	30
Wetland Value Assessment Methodology (WVA) brief overview	41
General Violation and Enforcement Information	43
Seneral Instructions on Filling Out Code Sheets	45
Required Coding Forms: LCP Permit, Habitat Impacts, and Habitat Benefits	45
The "LCP - PERMIT CODING FORM" Instructions	46
The "LCP - IMPACTED HABITAT FORM" Instructions	49
The "LCP - HABITAT BENEFITS FORM" Instructions	52

LCP Coding Keys	55
LCP Coding Key for Permit Code Sheet 🕍 (<1MB)	55
Mitigation Types for Data Base Coding Key 🖄 (<1MB)	55
Blank LCP Habitat Benefits Forms with Instructions	55
Purchase from a Bank or Area 🖄 (<1MB)	55
Purchase from Carencro Bayou or Terracing From Miami Corps 🖄 (<1MB)	55
Creation/Restoration/Enhancement/Protection 🖄 (<1MB)	55
Monetary Contribution to Trust Fund, Landowner or Parish 🕍 (<1MB)	55
Beneficial Use of Spoil 🖄 (<1MB)	55
OCM Policy and Protocol Memos	56
Criteria for Determination of No Direct and Significant Impact to Coastal Waters 🖄 < 1MB)	56
Public Notices 🖄 (<1MB)	56
Determination of Local Concerns 🖄 (<1MB)	56
Commenting on State Concerns 🗠 (<1MB)	56
LCP State/Local Determination Form 🖄 (<1MB)	56
Recommendation for New State Determinations 🖒 (<1MB)	56
Wetlands Value Assessment Models Workbook	56
WVA workbook 🖄 (1.5MB)	56
Available Mitigation Banks and Areas 🖄 (< 1MB)	56
WVA Marsh Parameter Form 🖄 (<1MB)	56
WVA Swamp Parameter Form 🖄 (<1MB)	56
WVA Bottomland Hardwoods Parameter Form 🖄 (<1MB)	56
CWPPRA Examples of Interspersion 2012 (1MB)	56
Enforcement Letter and Code Sheets	56
Example Enforcement Letter 🖆 (< 1MB)	56
Example Enforcement Coding Form Processing as LCUP 🕍 (< 1MB)	56
Example Enforcement coding Form No Violation Determined 🕍 < 1MB)	56
Local Coastal Program Field Investigation Form	57
Field Report Form (pdf) 🕍 (<1MB)	57

Local Coastal P	rogram Field Investigation Form
Coastal Use Permit No. Applicant: Inspection Date:	Date:
Access Type: Parish: Comments:	
DESCRIPTION OF PROJE	CT SITE AND/OR AREA OF INFLUENCE
Habitat Classification:	
Drainage Basin:	
Qualitative Conditions:	
Soil Type:	
Water Salinity:	
Impacted Area in Acres	
Surrounding Land Use	
HABITAT IVP	E AND VEGETATIVE ANALYSIS
Non-wetlands (above 5 ft. contour; natu	ural or man-made): %
Non-vegetated wetlands (below 5 ft. cor	atour; open water, mud flats, etc.);%
Vegetated wetlands (below 5 ft. contour	; vegetated w/emergent and/or submergent species): 9
SPEC	TIES INFORMATION
Species Type: Species Description:	% Composition

#### BOTTOMLAND HARDWOOD PARAMETERS FOR MITIGATION CALCULATION

	_Percent of produc	of overstor	canopy	consisting	of	mast or o	other edibl	e seed
	_Percentag	e of the	above tha	at are har	d mas	st produc	ing trees	
	*Hard   Soft m	green ash	er edible , boxelde st, red r	seed prod r, commo nulberry,	n per balde	red m	nickories aple, suga sweetgum tupelogum,	
Species an	nd dbh of	dominant	and co-d	dominant o	апору	trees		
		Species				db	h	
				-	-			
_				-				
-				-	-			2
_				_				
_				_				
-				_				
_				_				
	Percent	understor	y covera	ge				
	Percent	midstory	coverage					
Is the are	ea part of	a forced	drainage s	system?				
What is t	the relative	position	of the w	ater table	(near	surface,	deep)?	



Jon Truxillo
225-342-3394
Jon.truxillo@la.gov



