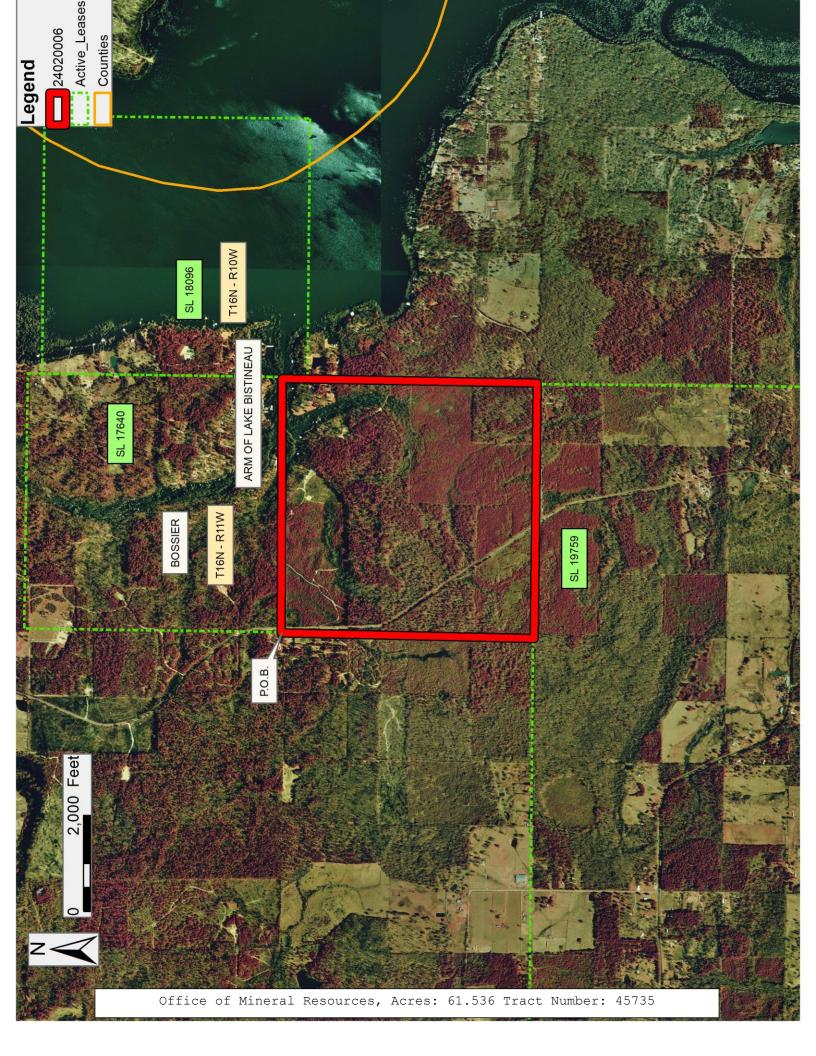
TRACT 45735 - Bossier Parish, Louisiana

All of the lands now or formerly constituting the beds and bottoms of all water bodies of every nature and description as to which title is vested in the State of Louisiana, together with all islands arising therein and other lands formed by accretion or by reliction, where allowed by law, excepting tax adjudicated lands, and not presently under mineral lease on February 14, 2024, situated in Bossier Parish, Louisiana, and more particularly described as follows: A tract situated within the confines of HA RA SU90, established in Conservation Order 361-L-58, Elm Grove Field, dated effective September 10, 2009 in Bossier Parish, Louisiana, and more particularly described as follows: Beginning at a point having Coordinates of X = 1,704,171.21 and Y = 624,893.13; thence North 89 Degrees 38 minutes 04 seconds East 5,285.59 feet to a point having Coordinates of X = 1,709,456.71 and Y = 624,926.85; thence South 00 degrees 26 minutes 13 seconds West 5,312.61 to a point having Coordinates of X = 1,709,416.19 and Y = 619,614.40; thence North 89 degrees 54 minutes 12 seconds West 5,311.98 feet to a point having Coordinates of X = 1,704,104.24 and Y = 619,623.37; thence North 00 degrees 43 minutes 41 seconds East 5,270.19 feet to point of beginning, LESS AND EXCEPT all those portions of State Lease No. 17640, State lease No. 18096, and State Lease No. 19759 that may lie within the above described tract, (This nomination is intended to cover only those State owned water bottoms contained within the boundaries of Section 13, T16N-R11W), containing approximately 61.536 acres, all as more particularly outlined on a plat on file in the Office of Mineral Resources, Department of Natural Resources. All bearings, distances and coordinates are based on Louisiana Coordinate System of 1927, (North or South Zone), where applicable.

NOTE: The above description of the Tract nominated for lease has been provided and corrected, where required, exclusively by the nomination party. Any mineral lease selected from this Tract and awarded by the Louisiana State Mineral and Energy Board shall be without warranty of any kind, either express, implied, or statutory, including, but not limited to, the implied warranties of merchantability and fitness for a particular purpose. Should the mineral lease awarded by the Louisiana State Mineral and Energy Board be subsequently modified, cancelled or abrogated due to the existence of conflicting leases, operating agreements, private claims or other future obligations or conditions which may affect all or any portion of the leased Tract, it shall not relieve the Lessee of the obligation to pay any bonus due thereon to the Louisiana State Mineral and Energy Board, nor shall the Louisiana State Mineral and Energy Board be obligated to refund any consideration paid by the Lessor prior to such modification, cancellation, or abrogation, including, but not limited to, bonuses, rentals and royalties.

Bidder	Cash	Price/	Rental	Oil	Gas	Other
	Payment	Acre				

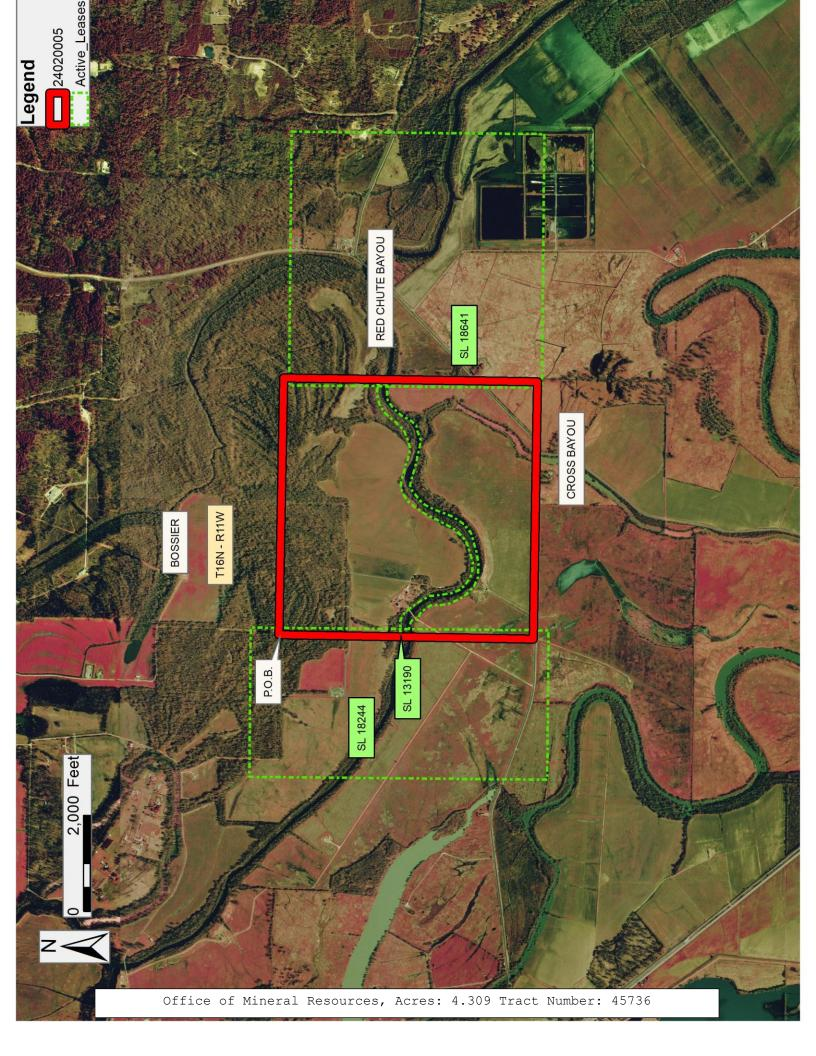


TRACT 45736 - Bossier Parish, Louisiana

All of the lands now or formerly constituting the beds and bottoms of all water bodies of every nature and description as to which title is vested in the State of Louisiana, together with all islands arising therein and other lands formed by accretion or by reliction, where allowed by law, excepting tax adjudicated lands, and not presently under mineral lease on February 14, 2024, situated in Bossier Parish, Louisiana, and more particularly described as follows: A tract situated within the confines of HA RA SUJ, established in Conservation Order 361-L-5, Elm Grove Field, dated effective September 16, 2008, Bossier Parish, Louisiana, being all of Cross Bayou and more particularly described as follows: Beginning at a point having Coordinates of X = 1,682,857.45 and Y = 619,811.26; thence South 89 degrees 28 minutes 35 seconds East 5,341.96 feet to a point having Coordinates of X =1,688,199.11 and Y = 619,762.50; thence South 00 degrees 15 minutes 56 seconds West 5,283.27 feet to a point having Coordinates of X = 1,688,174.71and Y = 614,479.22; thence North 89 degrees 36 minutes 34 seconds West 5,354.33 feet to a point having Coordinates of X = 1,682,820.50 and Y = 1,682,820.50614,515.71; thence North 00 degrees 23 minutes 59 seconds East 5,295.68 feet to the point of beginning, LESS AND EXCEPT Well Serial # 231724-LCV RA SUZ; GRIGSBY 20 001-ALT and Well Serial # 241936 HA RA SUJ; ELM GROVE PLNTN 20 H 001, LESS AND EXCEPT all those portions of State Lease No. 13190, State Lease No. 18244, and State Lease No. 18641 that may lie within the above described tract, (This nomination is intended to cover only those State owned water bottoms contained within the boundaries of Section 20, T16N-R11W), containing approximately 4.309 acres, all as more particularly outlined on a plat on file in the Office of Mineral Resources, Department of Natural Resources. All bearings, distances and coordinates are based on Louisiana Coordinate System of 1927, (North or South Zone), where applicable.

NOTE: The above description of the Tract nominated for lease has been provided and corrected, where required, exclusively by the nomination party. Any mineral lease selected from this Tract and awarded by the Louisiana State Mineral and Energy Board shall be without warranty of any kind, either express, implied, or statutory, including, but not limited to, the implied warranties of merchantability and fitness for a particular purpose. Should the mineral lease awarded by the Louisiana State Mineral and Energy Board be subsequently modified, cancelled or abrogated due to the existence of conflicting leases, operating agreements, private claims or other future obligations or conditions which may affect all or any portion of the leased Tract, it shall not relieve the Lessee of the obligation to pay any bonus due thereon to the Louisiana State Mineral and Energy Board, nor shall the Louisiana State Mineral and Energy Board, nor shall the Louisiana State Mineral and Energy Board be obligated to refund any consideration paid by the Lessor prior to such modification, cancellation, or abrogation, including, but not limited to, bonuses, rentals and royalties.

Bidder	Cash	Price/	Rental	Oil	Gas	Other
	Payment	Acre				

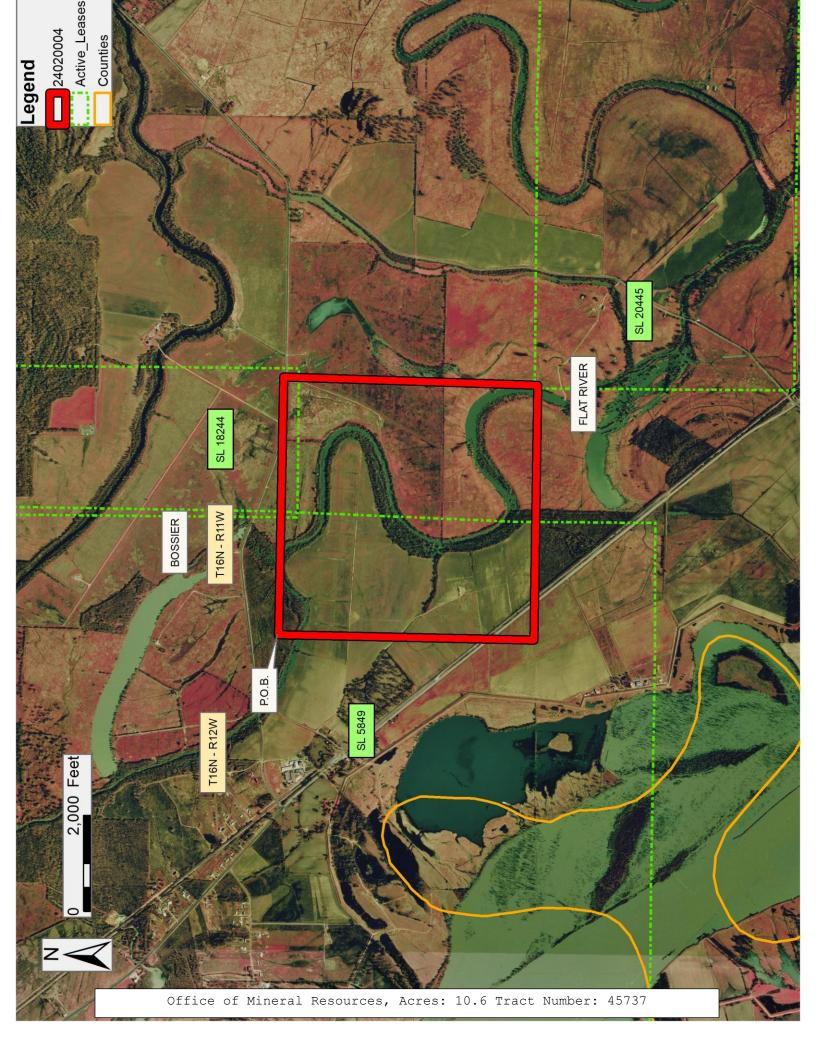


TRACT 45737 - Bossier Parish, Louisiana

All of the lands now or formerly constituting the beds and bottoms of all water bodies of every nature and description as to which title is vested in the State of Louisiana, together with all islands arising therein and other lands formed by accretion or by reliction, where allowed by law, excepting tax adjudicated lands, and not presently under mineral lease on February 14, 2024, situated in Bossier Parish, Louisiana, and more particularly described as follows: A tract situated within the confines of HA RA SUB, established in Conservation Order 361-L-9, Elm Grove Field, dated effective October 21, 2009 in Bossier Parish, Louisiana, being a portion of Flat River lying outside of State Lease No. 5849 and more particularly described as follows: Beginning at a point having Coordinates of X = 1,677,460.80 and Y =614,568.70; thence South 89 degrees 25 minutes 59 seconds East 5,360.02 feet to a point having Coordinates X = 1,682,820.50 and Y = 614,515.71; thence South 01 degrees 19 minutes 29 seconds West 5,295.47 feet to a point having Coordinates X = 1,682,698.10 and Y = 609,221.70; thence North 89 degrees 41 minutes 40 seconds West 5,302.22 feet to a point having Coordinates X =1,677,396.71 and Y = 609,251.21; thence North 00 degrees 41 minutes 26 seconds East 5,317.90 feet to the point of beginning, LESS AND EXCEPT Well Serial # 238450-HA RA SUB; ELM GROVE PLANTN 30-013 and CV RA SU45; C HORTON ETAL 30-001 ALT., and LESS AND EXCEPT all those portions of State Lease No. 5849, State Lease No. 18244, and State Lease No. 20445 that may lie within the above described tract, (This nomination is intended to cover only those State owned water bottoms contained within the boundaries of Section 30, T16N-R11W), containing approximately 10.6 acres, all as more particularly outlined on a plat on file in the Office of Mineral Resources, Department of Natural Resources. All bearings, distances and coordinates are based on Louisiana Coordinate System of 1927, (North or South Zone), where applicable.

NOTE: The above description of the Tract nominated for lease has been provided and corrected, where required, exclusively by the nomination party. Any mineral lease selected from this Tract and awarded by the Louisiana State Mineral and Energy Board shall be without warranty of any kind, either express, implied, or statutory, including, but not limited to, the implied warranties of merchantability and fitness for a particular purpose. Should the mineral lease awarded by the Louisiana State Mineral and Energy Board be subsequently modified, cancelled or abrogated due to the existence of conflicting leases, operating agreements, private claims or other future obligations or conditions which may affect all or any portion of the leased Tract, it shall not relieve the Lessee of the obligation to pay any bonus due thereon to the Louisiana State Mineral and Energy Board, nor shall the Louisiana State Mineral and Energy Board be obligated to refund any consideration paid by the Lessor prior to such modification, cancellation, or abrogation, including, but not limited to, bonuses, rentals and royalties.

Bidder	Cash	Price/	Rental	Oil	Gas	Other
	Payment	Acre				



TRACT 45738 - Bossier Parish, Louisiana

All of the lands now or formerly constituting the beds and bottoms of all water bodies of every nature and description as to which title is vested in the State of Louisiana, together with all islands arising therein and other lands formed by accretion or by reliction, where allowed by law, excepting tax adjudicated lands, and not presently under mineral lease on February 14, 2024, situated in Bossier Parish, Louisiana, and more particularly described as follows: A tract situated within the confines of HA RA SU127, established in Conservation Order 361-L-89, Elm Grove Field, dated effective June 8, 2010 in Bossier Parish, Louisiana, being Cross Bayou & Flat River and more particularly described as follows: Beginning at a point having Coordinates of X = 1,682,820.50 and Y = 614,515.70; thence South 89 degrees 36 minutes seconds East 5,354.33 feet to a point having Coordinates of X = 1,688,174.70 and Y = 614,479.20; thence South 00 degrees 50 minutes 46 seconds West 5,280.00 feet to a point having Coordinates of X = 1,688,096.70and Y = 609,199.80; thence North 89 degrees 46 minutes 05 seconds West 5,398.72 feet to a point having Coordinates of X = 1,682,698.10 and Y = 1,682,698.10609,221.70; thence North 01 degrees 19 minutes 29 seconds East 5,296.47 feet to the point of beginning, LESS AND EXCEPT Well Serial # 241901-HA RA SU127; Prince 29 H 001; Well Serial # 250257-HA RA SU127; Wyble 29-20-17 HC-001-ALT and Well Serial # 250258-HA RA SU127; Wyble 29 32 HC-001-ALT. LESS AND EXCEPT all those portions of State Lease No. 18244, State Lease No. 18641, State Lease No. 20287, and State Lease No. 20445 that may lie within the above described tract, (This nomination is intended to cover only those State owned water bottoms contained within the boundaries of Section 29, T16N-R11W), containing approximately 12.778 acres, all as more particularly outlined on a plat on file in the Office of Mineral Resources, Department of Natural Resources. All bearings, distances and coordinates are based on Louisiana Coordinate System of 1927, (North or South Zone), where applicable.

NOTE: The above description of the Tract nominated for lease has been provided and corrected, where required, exclusively by the nomination party. Any mineral lease selected from this Tract and awarded by the Louisiana State Mineral and Energy Board shall be without warranty of any kind, either express, implied, or statutory, including, but not limited to, the implied warranties of merchantability and fitness for a particular purpose. Should the mineral lease awarded by the Louisiana State Mineral and Energy Board be subsequently modified, cancelled or abrogated due to the existence of conflicting leases, operating agreements, private claims or other future obligations or conditions which may affect all or any portion of the leased Tract, it shall not relieve the Lessee of the obligation to pay any bonus due thereon to the Louisiana State Mineral and Energy Board, nor shall the Louisiana State Mineral and Energy Board be obligated to refund any consideration paid by the Lessor prior to such modification, cancellation, or abrogation, including, but not limited to, bonuses, rentals and royalties.

Bidder	Cash	Price/	Rental	Oil	Gas	Other
	Payment	Acre				

