
BID DOCUMENTS FOR

SURPLUS MARSH CREATION NEAR FRESHWATER BAYOU PROJECT STATE PROJECT NO. ME-25SF

VERMILION PARISH, LOUISIANA



STATE OF LOUISIANA COASTAL PROTECTION AND RESTORATION AUTHORITY **ENGINEERING AND OPERATIONS BRANCH**

JANUARY 2013 REVISED JANUARY 2014



1/27/14

TABLE OF CONTENTS

	umber of Pages Included
Project Title Page	1
Table of Contents	3
List of Drawings	1
Procurement Requirements	
Advertisement for Bids	2
Instruction for Procurement	
Instructions to Bidders	7
Procurement Forms and Supplements	
Louisiana Uniform Public Works Bid Form	4
Bid Bond	1
Attestations	2
Contracting Requirements	
Example Contract Between Owner & Contractor & Performance & Payme	
& Affidavit	3
Section Title	Page No.
PART I GENERAL PROVISIONS	
GP-1 DEFINITION OF TERMS	1
GP-2 BID REQUIREMENTS	4
GP-3 AVAILABILITY OF PLANS AND SPECIFICATIONS	5
GP-4 LAWS, REGULATIONS, STANDARDS, SPECIFICATIONS, AND CO	ODES 5
GP-5 PRE-BID CONFERENCE AND SITE VISIT	6
GP-6 NOTICE OF AWARD	7
GP-7 NOTICE TO PROCEED AND CONTRACT TIME	7
GP-8 WORK PLAN	7
GP-9 PROGRESS SCHEDULE	8
GP-10 DAILY PROGRESS REPORTS	9
GP-11 HURRICANE AND SEVERE STORM PLAN	9
GP-12 HEALTH AND SAFETY PLAN AND INSPECTIONS	10
GP-13 PROGRESS MEETINGS AND REPORTS	11
GP-14 PRE-CONSTRUCTION CONFERENCE	11
GP-15 CONTRACT INTENT	11
GP-16 ENGINEER AND AUTHORITY OF ENGINEER	11
GP-17 CONFORMITY WITH PLANS AND SPECIFICATIONS	12
GP-18 CLARIFICATIONS AND AMENDMENTS TO CONTRACT DOCUM	
GP-19 SUBCONTRACTS	13
GP-20 WORKERS, METHODS, AND EQUIPMENT	13
GP-21 ACCIDENT PREVENTION, INVESTIGATIONS, AND REPORTING	
GP-22 PRESERVATION AND RESTORATION OF PROPERTY, MONUME	
GP-23 PROTECTION OF THE WORK, MATERIALS, AND EQUIPMENT	15

TABLE OF CONTENTS

Section Title	Page No.
GP-24 LAND RIGHTS	15
GP-25 UTILITIES	15
GP-26 PERMITS	16
GP-27 PROJECT SITE CLEAN-UP	16
GP-28 OWNER INSPECTION	16
GP-29 DUTIES OF RESIDENT PROJECT REPRESENTATIVE	16
GP-30 CONSTRUCTION STAKES, LINES, AND GRADES	17
GP-31 CONTRACTOR'S RESPONSIBILITY FOR WORK	17
GP-32 ENVIRONMENTAL PROTECTION	17
GP-33 SANITARY PROVISION	18
GP-34 PAYMENT OF TAXES	18
GP-35 RADIO AND TELEPHONES	18
GP-36 NAVIGATION	18
GP-37 OBSTRUCTION TO NAVIGATION	19
GP-38 MARINE VESSELS AND MARINE ACTIVITIES	19
GP-39 RECORD KEEPING	19
GP-40 CERTIFICATES OF COMPLIANCE	20
GP-41 SUBMITTALS	20
GP-42 CLAIMS FOR EXTRA COST	20
GP-43 ALTERATION OF THE CONTRACT AND COMPENSATION	20
GP-44 EXTENSION OF CONTRACT TIME	21
GP-45 OWNER'S RIGHT TO TERMINATE CONTRACT FOR CAUSE OR CON	IVENIENCE 22
GP-46 TEMPORARY SUSPENSION OF WORK	23
GP-47 NON-CONFORMING AND UNAUTHORIZED WORK	23
GP-48 CONTRACTOR'S RIGHT TO TERMINATE CONTRACT	23
GP-49 BREACH OF CONTRACT	24
GP-50 NO WAIVER OF LEGAL RIGHTS	24
GP-51 LIABILITY FOR DAMAGES AND INJURIES	24
GP-52 LIABILITY FOR LOSSES BY ACTS OF THE GOVERNMENT	25
GP-53 SUBSTANTIAL COMPLETION	25
GP-54 FINAL INSPECTION AND ACCEPTANCE	26
GP-55 AS-BUILT DRAWINGS	26
GP-56 COMPLETION OF CONTRACT	27
GP-57 CONTRACTOR'S GUARANTEE	27
GP-58 DISPUTE RESOLUTION	28
GP-59 PAYMENT	28
GP-60 PAYMENTS WITHHELD	29
GP-61 LIENS	30
GP-62 EQUAL EMPLOYMENT OPPORTUNITY	30
GP-63 ANTI-KICKBACK CLAUSE	30
GP-64 SUSPENSION / DEBARMENT	31

TABLE OF CONTENTS

Section Title	Page No.
PART II SPECIAL PROVISIONS	
SP-1 LOCATION OF WORK	32
SP-2 WORK TO BE DONE	32
SP-3 BID ITEMS, CONTRACT DATES, AND DELIVERABLES	34
SP-4 DELIVERABLES	34
SP-5 CONTACT INFORMATION	37
SP-6 WORK PLAN SUPPLEMENTAL	38
SP-7 FAILURE TO COMPLETE ON TIME	38
SP-8 TRANSPORTATION	38
SP-9 DREDGE DATA SHEET	39
SP-10 OFFICE FOR OWNER	39
SP-11 OYSTER LEASE RESTRICTIONS	39
SP-12 LANDOWNER AND PIPELINE REQUIREMENTS	40
SP-13 GENERAL PROVISION REVISIONS	41
SP-14 SEQUENCE OF CONSTRUCTION	41
SP-15 INSURANCE AND BONDS	41
SP-16 INCREASE OR DECREASE OF CONTRACT QUANTITIES	46
PART III TECHNICAL SPECIFICATIONS	
TS-101 MOBILIZATION AND DEMOBILIZATION	47
TS-210 CONSTRUCTION SURVEYS	48
TS-230 GRADE STAKES AND FLAGGING	53
TS-330 HYDRAULIC DREDGING AND MARSH FILL	55
TS-401 CONTAINMENT DIKES	58
TS-501 MARSH SETTLEMENT PLATES	60
APPENDICES	
APPENDIX A: CPRA FORMS	61
APPENDIX B: DREDGE DATA SHEET AND PLANT AND EQUIPMENT SCHEDULE	65
APPENDIX C: LANDRIGHTS MEMORANDUM	69
APPENDIX D: GOVERNMENT PERMITS	99
APPENDIX E: DIRECTIONS TO BOAT LAUNCH	117
APPENDIX F: SURVEY CONTROL	119
APPENDIX G: SOIL BORING LOGS	124

LIST OF DRAWINGS

Sheet No.	<u>Description</u>
1.	TITLE SHEET
2.	GENERAL NOTES AND SUMMARY OF ESTIMATED QUANTITIES
3.	PLAN LAYOUT – OVERALL AREA
4 - 12.	PLAN LAYOUT – BORROW AREA
13 - 15.	PLAN LAYOUT – MARSH CREATION AREA
16.	TYPICAL SECTIONS
17.	TYPICAL DETAILS
18 - 38.	CROSS SECTIONS

ADVERTISEMENT FOR BIDS

Sealed bids will be received for the State of Louisiana by the Division of Administration, Office of Facility Planning and Control, Claiborne Office Building, 1201 North Third Street, Conference Room 1-145, P. O. Box 94095, Baton Rouge, LA 70804-9095, until 2:00 P.M., **Wednesday, April 2, 2014**.

ANY PERSON REQUIRING SPECIAL ACCOMMODATIONS SHALL NOTIFY FACILITY PLANNING AND CONTROL OF THE TYPE(S) OF ACCOMMODATION REQUIRED NOT LESS THAN SEVEN (7) DAYS BEFORE THE BID OPENING.

FOR: SURPLUS MARSH CREATION NEAR FRESHWATER BAYOU PROJECT Vermilion Parish, Louisiana

PROJECT NUMBER: ME-25SF

Complete Bid Documents for this project are available in electronic form. They may be obtained without charge and without deposit from:

http://dnr.louisiana.gov/index.cfm?md=pagebuilder&tmp=home&pid=432.

Printed copies can also be obtained from CPRA. Plan holders are responsible for their own reproduction costs. Questions about this procedure shall be directed to Renee McKee at:

COASTAL PROTECTION AND RESTORATION AUTHORITY (CPRA)

450 Laurel Street, Suite 1501 Baton Rouge, Louisiana 70801 Attn: Renee McKee

Email: cpra.bidding@la.gov

Phone: (225) 342-0811 Fax: (225) 342-4674

All bids shall be accompanied by bid security in an amount of five percent (5.0%) of the sum of the base bid and all alternates. The form of this security shall be as stated in the Instructions to Bidders included in the Bid Documents for this project. The successful Bidder shall be required to furnish a Performance and Payment Bond written as described in the Instructions to Bidders included in the Bid Documents for this project.

A NON-MANDATORY PRE-BID CONFERENCE WILL BE HELD

at 8:30 AM, on Thursday, March 20, 2014, at CPRA Lafayette Regional Office, 635 Cajundome Boulevard, Room 102, Lafayette, LA 70506.

A JOBSITE VISIT IS RECOMMENDED

The job site is located along the Western Bank of Freshwater Bayou Canal North of Freshwater Bayou Locks and can be accessed via the Abbeville Harbor & Terminal Boat Launch, 25197 Pintail Avenue, Abbeville, LA 70510. It is the responsibility of all potential bidders to visit the job site to assess the location and conditions prior to bidding. Contractors shall be responsible for providing their own boat and any rental and boat launching fees.

Bids shall be accepted from Contractors who are licensed under LA. R.S. 37:2150-2192 for the classification of **HEAVY CONSTRUCTION OR SPECIALTY: DREDGING**. In accordance with LA. R.S. 37:2163(D), anyone objecting to the classification must send a certified letter to both the Louisiana State Licensing Board for Contractors and the CPRA at the address listed above. The letter must be received no later than ten (10) working days prior to the day on which bids are to be opened.

Bidder is required to comply with provisions and requirements of LA R.S. 38:2212 (A)(1)(c). No bid may be withdrawn for a period of thirty (30) days after receipt of bids, except under the provisions of LA, R.S. 38:2214.

The Owner reserves the right to reject any and all bids for just cause. In accordance with LA R.S. 38:2212(A)(1)(b), the provisions and requirements of this Section, those stated in the advertisement bids, and those required on the bid form shall not be considered as informalities and shall not be waived by any public entity.

When this project is financed either partially or entirely with State Bonds, the award of this Contract is contingent upon the granting of lines of credit, or the sale of bonds by the Bond Commission. The State shall incur no obligation to the Contractor until the Contract Between Owner and Contractor is fully executed.

Coastal Protection and Restoration Authority is a participant in the Small Entrepreneurship (SE) Program (the Hudson Initiative) and the Veteran-Owned and Service-Connected Disabled Veteran-Owned (LaVet) Small Entrepreneurships Program. Bidders are encouraged to consider participation. Information is available from Coastal Protection and Restoration Authority or on its website at http://www.coastal.la.gov/.

STATE OF LOUISIANA DIVISION OF ADMINISTRATION FACILITY PLANNING AND CONTROL MARK A. MOSES, DIRECTOR

INSTRUCTIONS TO BIDDERS

COMPLETION TIME:

The Bidder shall agree to fully complete the contract within One Hundred Fifty (150) consecutive calendar days for the Base Bid, an additional Twenty (20) consecutive calendar days for Additive Alternate No. 1, and an additional Thirty (30) consecutive calendar days for Additive Alternate No. 2, subject to such extensions as may be granted under Section GP-44 of the General Provisions and acknowledges that this construction time will start on or before the date specified in the written "Notice to Proceed" from the Owner.

LIQUIDATED DAMAGES:

The Bidder shall agree to pay as Liquidated Damages the amount of **One Thousand Four Hundred Fifty Dollars** (\$1,450.00) for each consecutive calendar day for which the work is not complete, beginning with the first day beyond the contract completion date stated on the "Notice to Proceed" or as amended by change order.

ARTICLE 1

DEFINITIONS

1.1 The Bid Documents include the following:

Advertisement for Bids Instructions to Bidders Bid Form Bid Bond **General Provisions Special Provisions Technical Specifications** Construction Drawings Contract Between Owner and Contractor and Performance and Payment Bond **Affidavit** User Agency Documents (if applicable) Change Order Form Recommendation of Acceptance Other Documents (if applicable) Addenda issued during the bid period and acknowledged in the Bid Form

1.2 All definitions set forth in the General Provisions and the Special Provisions are applicable to the Bid Documents, unless otherwise specifically stated or written.

- 1.3 Addenda are written and/or graphic instruments issued by the Engineer prior to the opening of bids which modify or interpret the Bid Documents by additions, deletions, clarifications, corrections and prior approvals.
- 1.4 A bid is a complete and properly signed proposal to do the work or designated portion thereof for the sums stipulated therein supported by data called for by the Bid Documents.
- 1.5 Base bid is the sum stated in the bid for which the Bidder offers to perform the work described as the base, to which work may be added, or deleted for sums stated in alternate bids.
- 1.6 An alternate bid (or alternate) is an amount stated in the bid to be added to the amount of the base bid if the corresponding change in project scope or materials or methods of construction described in the Bid Documents is accepted.
- 1.7 A Bidder is one who submits a bid for a prime Contract with the Owner for the work described in the Bid Documents.
- 1.8 A Sub-bidder is one who submits a bid to a Bidder for materials and/or labor for a portion of the work.

1.9 Where the word "Engineer" is used in any of the documents, it shall refer to the Prime Designer of the project, regardless of discipline.

ARTICLE 2

PRE-BID CONFERENCE

- 2.1 A MANDATORY Pre-Bid Conference shall be held at the time and location described in the Advertisement for Bids. The purpose of the Pre-Bid Conference is to familiarize Bidders with the requirements of the Project and the intent of the Bid Documents, and to receive comments and information from interested Bidders. If the Pre-Bid Conference is stated in the Advertisement for Bids to be a Mandatory Pre-Bid Conference, bids shall be accepted only from those bidders who attend the Pre-Bid Conference. Contractors who are not in attendance for the entire Pre-Bid Conference will be considered to have not attended.
- 2.2 Any revision of the Bid Documents made as a result of the Pre-Bid Conference shall not be valid unless included in an addendum.

ARTICLE 3

BIDDER'S REPRESENTATION

- 3.1 Each Bidder by making his bid represents that:
- 3.1.1 He has read and understands the Bid Documents and his bid is made in accordance therewith.
- 3.1.2 He has visited the site and has familiarized himself with the local conditions under which the work is to be performed.
- 3.1.3 His bid is based solely upon the materials, systems and equipment described in the Bid Documents as advertised and as modified by addenda.
- 3.1.4 His bid is not based on any verbal instructions contrary to the Bid Documents and addenda.

- 3.1.5 He is familiar with the Code of Governmental Ethics requirement that prohibits public servants and/or their immediate family members from bidding on or entering into contracts: he is aware that the Designer and its principal owners are considered Public Servants under the Code of Governmental Ethics for the limited purposes and scope of the Design Contract with the State on this Project (see Ethics Board Advisory Opinion, No. 2009-378 and 2010-128); and neither he nor any principal of the Bidder with a controlling interest therein has an immediate family relationship with the Designer or any principal within the Designer's firm. (see La. R.S. 42:1113). Any Bidder submitting a bid in violation of this clause shall be disqualified and any contract entered into in violation of this clause shall be null and void.
- 3.2 The Bidder must be fully qualified under any State or local licensing law for Contractors in effect at the time and at the location of the work before submitting his bid. In the State of Louisiana, Revised Statutes 37:2150, et seq. will be considered, if applicable.

The Contractor shall be responsible for determining that all of his Sub-bidders or prospective Subcontractors are duly licensed in accordance with law.

ARTICLE 4

BID DOCUMENTS

- 4.1 Copies
- 4.1.1 Bid Documents may be obtained from the Coastal Protection and Restoration Authority as stated in the Advertisement for Bids.
- 4.1.1.2 In addition to the availability of printed Bid Documents, the Coastal Protection and Restoration Authority will provide the Bid Documents in electronic format. They may be obtained without charge and without deposit as stated in the Advertisement for Bids.
- 4.1.1.2.2 Where electronic distribution is provided, all other plan holders are responsible for their own reproduction costs.

- 4.1.2 Complete sets of Bid Documents shall be used in preparing bids; neither the Owner nor the Engineer assume any responsibility for errors or misinterpretations resulting from the use of incomplete sets of Bid Documents.
- 4.1.3 The Owner or Engineer in making copies of the Bid Documents available on the above terms, do so only for the purpose of obtaining bids on the work and do not confer a license or grant for any other use.
- 4.2 Interpretation or Correction of Bid Documents
- 4.2.1 Bidders shall promptly notify the Coastal Protection and Restoration Authority contact person listed in the Advertisement for Bids of any ambiguity, inconsistency or error which they may discover upon examination of the Bid Documents or of the site and local conditions.
- 4.2.2 Bidders requiring clarification or interpretation of the Bid Documents shall make a written request to the Coastal Protection and Restoration Authority contact person listed in the Advertisement for Bids, to reach him at least seven days prior to the date for receipt of bids.
- 4.2.3 Any interpretation, correction or change of the Bid Documents will be made by addendum. Interpretations, corrections or changes of the Bid Documents made in any other manner will not be binding and Bidders shall not rely upon such interpretations, corrections and changes.

4.3 Substitutions

- 4.3.1 The materials, products and equipment described in the Bid Documents establish a standard of required function, dimension, appearance and quality to be met by any proposed substitution. No substitutions shall be allowed after bids are received.
- 4.3.2 No substitution will be considered unless written request for approval has been submitted by the Proposer and has been received by the Engineer at least seven (7) working days prior to the opening of bids. (RS38:2295C) Each such request shall include the name of the material or equipment for which it is to be substituted and a

complete description of the proposed substitute including model numbers, drawings, performance and test data and any other information necessary for an evaluation. statement setting forth any changes in other materials, equipment or work that incorporation of the substitute would require shall be included. It shall be the responsibility of the proposer to include in his proposal all changes required of the Bid Documents if the proposed product is used. Prior approval is given contingent upon supplier being responsible for any costs which may be necessary to modify the space or facilities needed to accommodate the materials and equipment approved.

4.3.3 If the Engineer approves any proposed substitution, such approval will be set forth in an addendum. Bidders shall not rely upon approvals made in any other manner.

4.4 Addenda

- 4.4.1 Addenda will be mailed or delivered to all who are known by the Coastal Protection and Restoration Authority to have received a complete set of Bid Documents.
- 4.4.2 Copies of addenda will be made available for inspection wherever Bid Documents are on file for that purpose.
- Except as described herein, addenda shall not be issued within a period of seventy-two (72) hours prior to the advertised time for the opening of bids, excluding Saturdays, Sundays, and any other legal holidays. If the necessity arises of issuing an addendum modifying plans and specifications within the seventy-two (72) hour period prior to the advertised time for the opening of bids, then the opening of bids shall be extended at least seven but no more than twenty-one (21) working days, without the requirement of readvertising. Facility Planning shall be consulted prior to issuance of such an addendum and shall approve such issuance. The revised time and date for the opening of bids shall be stated in the addendum.

- 4.4.4 Each Bidder shall ascertain from the Coastal Protection and Restoration Authority prior to submitting his bid that he has received all addenda issued, and he shall acknowledge their receipt on the Bid Form.
- 4.4.5 The Owner shall have the right to extend the bid date by up to (30) thirty days without the requirement of re-advertising. Any such extension shall be made by addendum issued by the Coastal Protection and Restoration Authority.

ARTICLE 5

BID PROCEDURE

- 5.1 Form and Style of Bids
- 5.1.1 Bids shall be submitted on the Louisiana Uniform Public Work Bid Form provided by the Engineer.
- 5.1.2 All blanks on the Bid Form shall be filled in manually in ink or typewritten.
- 5.1.3 Bid sums shall be expressed in both words and figures, and in case of discrepancy between the two, the written words shall govern.
- 5.1.4 Any interlineation, alteration or erasure must be initialed by the signer of the bid or his authorized representative.
- 5.1.5 Bidders are cautioned to complete all alternates should such be required in the Bid Form. Failure to submit alternate prices will render the bid non responsive and shall cause its rejection.
- 5.1.6 Bidders are cautioned to complete all unit prices should such be required in the Bid Form. Unit prices represent a price proposal to do a specified quantity and quality of work.
- 5.1.7 Bidders are strongly cautioned to ensure that all blanks on the bid form are completely and accurately filled in.
- 5.1.8 Bidder shall make no additional stipulations on the Bid Form nor qualify his bid in any other manner.

5.1.9 The bid shall include the legal name of Bidder and shall be signed by the person or persons legally authorized to bind the Bidder to a Contract.

The authority of the signature of the person submitting the bid shall be deemed sufficient and acceptable under any of the following conditions:

- (a) Signature on bid is that of any corporate officer or member of a partnership or partnership in commendam listed on most current annual report on file with Secretary of State.
- (b) Signature on bid is that of authorized representative of corporation, partnership, or other legal entity and bid is accompanied by corporate resolution, certification as to the corporate principal, or other documents indicating authority.
- (c) Corporation, partnership, or other legal entity has filed in the records of the Secretary of State, an affidavit, resolution or other acknowledged or authentic document indicating the names of all parties authorized to submit bids for public contracts. A bid submitted by an agency shall have a current Power of Attorney attached certifying agent's authority to bind Bidder. The name and license number on the envelope shall be the same as the entity identified on the Bid Form.
- 5.1.10 On any bid in excess of fifty thousand dollars (\$50,000.00), the Contractor shall certify that he is licensed under R.S. 37: 2150-2173 and show his license number on the bid above his signature or his duly authorized representative.

5.2 Bid Security

5.2.1 No bid shall be considered or accepted unless the bid is accompanied by bid security in an amount of five percent (5.0%) of the base bid and all alternates.

The bid security shall be in the form of a certified check or cashier's check drawn on a bank insured by the Federal Deposit Insurance Corporation, or a Bid Bond written by a surety company licensed to do business in Louisiana and signed by the surety's agent or attorney-in-fact. The Bid Bond shall be written on the Coastal

Protection and Restoration Authority Bid Bond Form, and the surety for the bond must meet the qualifications stated thereon. The Bid Bond shall include the legal name of the bidder be in favor of the State of Louisiana, Coastal Protection and Restoration Authority, and shall be accompanied by appropriate power of attorney. The Bid Bond must be signed by both the bidder/principal and the surety in the space provided on the Coastal Protection and Restoration Authority Bid Bond Form. Failure by the bidder/principal or the surety to sign the bid bond shall result in the rejection of the bid.

Bid security furnished by the Contractor shall guarantee that the Contractor will, if awarded the work according to the terms of his proposal, enter into the Contract and furnish Performance and Payment Bonds as required by these Bid Documents, within ten (10) days after written notice that the instrument is ready for his signature.

Should the Bidder refuse to enter into such Contract or fail to furnish such bonds, the amount of the bid security shall be forfeited to the Owner as liquidated damages, not as penalty.

5.2.2 The Owner will have the right to retain the bid security of Bidders until either (a) the Contract has been executed and bonds have been furnished, or (b) the specified time has elapsed so that bids may be withdrawn, or (c) all bids have been rejected.

5.3 Submission of Bids

5.3.1 The Bid shall be sealed in an opaque envelope. The bid envelope shall be identified on the outside with the name of the project, and the name, address, and license number of the Bidder. The envelope shall contain **only one bid form** and will be received until the time specified and at the place specified in the Advertisement for Bids. It shall be the specific responsibility of the Bidder to deliver his sealed bid to Facility Planning and Control Department at the appointed place and prior to the announced time for the opening of bids. Late delivery of a bid for any reason, including late delivery by United States Mail, or express delivery, shall disqualify the bid.

If the bid is sent by mail, the sealed envelope shall be enclosed in a separate mailing envelope with the notation "Bid Enclosed" on the face thereof. Such bids shall be sent by Registered or Certified Mail, Return Receipt Requested, addressed to:

Facility Planning and Control, P. 0. Box 94095 Baton Rouge, Louisiana, 70804-9095.

Bids sent by express delivery shall be delivered to:

Facility Planning and Control Suite 7-160 Claiborne Office Building 1201 North Third Street Baton Rouge, Louisiana 70802

- 5.3.2 Bids shall be deposited at the designated location prior to the time on the date for receipt of bids indicated in the Advertisement for Bids, or any extension thereof made by addendum. Bids received after the time and date for receipt of bids will be returned unopened.
- 5.3.3 Bidder shall assume full responsibility for timely delivery at location designated for receipt of bids.
- 5.3.4 Oral, telephonic or telegraphic bids are invalid and shall not receive consideration. Owner shall not consider notations written on outside of bid envelope which have the effect of amending the bid. Written modifications enclosed in the bid envelope, and signed or initialed by the Contractor or his representative, shall be accepted.

5.4 Modification or Withdrawal of Bid

5.4.1 A bid may not be modified, withdrawn or canceled by the Bidder during the time stipulated in the Advertisement for Bids, for the period following the time and bid date designated for the receipt of bids, and Bidder so agrees in submitting his bid, except in accordance with R.S. 38:2214 which states, in part, "Bids containing patently obvious mechanical, clerical or mathematical errors may be withdrawn by the Contractor if clear and convincing sworn, written evidence of such errors is furnished to the public entity within forty

eight hours of the Bid Opening excluding Saturdays, Sundays and legal holidays".

- 5.4.2 Prior to the time and date designated for receipt of bids, bids submitted early may be modified or withdrawn only by notice to the party receiving bids at the place and prior to the time designated for receipt of bids.
- 5.4.3 Withdrawn bids may be resubmitted up to the time designated for the receipt of bids provided that they are then fully in conformance with these Instructions to Bidders.
- 5.4.4 Bid Security shall be in an amount sufficient for the bid as modified or resubmitted.

ARTICLE 6

CONSIDERATION OF BIDS

- 6.1 Opening of Bids
- 6.1.1 The properly identified Bids received on time will be opened publicly and will be read aloud, and a tabulation abstract of the amounts of the base bids and alternates, if any, will be made available to Bidders.
- 6.2 Rejection of Bids
- 6.2.1 The Owner shall have the right to reject any or all bids and in particular to reject a bid not accompanied by any required bid security or data required by the Bid Documents or a bid in any way incomplete or irregular.
- 6.3 Acceptance of Bid
- 6.3.2 It is the intent of the Owner, if he accepts any alternates, to accept them in the order in which they are listed in the Bid Form. Determination of the Low Bidder shall be on the basis of the sum of the base bid and the alternates accepted. However, the Owner shall reserve the right to accept alternates in any order which does not affect determination of the Low Bidder.

ARTICLE 7

POST-BID INFORMATION

- 7.1 Submissions
- 7.1.1 The Contractor shall submit all required deliverables in conformance with Section SP-4 of the Special Provisions.
- It is the preference of the Owner that, to the greatest extent possible or practical, the Contractor utilize Louisiana Subcontractors, manufacturers, suppliers and labor.
- 7.1.2 The Contractor will be required to establish to the satisfaction of the Engineer the reliability and responsibility of the proposed Subcontractors to furnish and perform the work described in the sections of the Specifications pertaining to such proposed Subcontractor's respective trades. The General Contractor shall be responsible for actions or inactions of Subcontractors and/or material suppliers.

The General Contractor is totally responsible for any lost time or extra expense incurred due to a Subcontractor's/or Material Supplier's failure to perform. Failure to perform includes, but is not limited to, a Subcontractor's financial failure, abandonment of the project, failure to make prompt delivery, or failure to do work up to standard. Under no circumstances shall the Owner mitigate the General Contractor's losses or reimburse the General Contractor for losses caused by these events.

7.1.3 Subcontractors and other persons and organizations selected by the Bidder must be used on the work for which they were proposed and shall not be changed except with the written approval of the Owner and the Engineer.

In accordance with La. R.S. 38:2227, LA. R.S. 38:2212.10 and LA. R.S. 23:1726(B) each bidder on this project must submit the completed Attestations Affidavit (Past Criminal Convictions of Bidders, Verification of Employees and Certification Regarding Unpaid Workers Compensation Insurance) form found within this bid package.

The Attestations Affidavit form shall be submitted to Facility Planning and Control within 10 days after the opening of bids.

ARTICLE 8

PERFORMANCE AND PAYMENT BOND

8.1 Bond Required

The Contractor shall furnish and pay for a 8.1.1 Performance and Payment Bond written by a company licensed to do business in Louisiana, which shall be signed by the surety's agent or attorney-in-fact, in an amount equal to 100% of the Contract amount. Surety must be listed currently on the U.S. Department of Treasury Financial Management Service List (Treasury List) as approved for an amount equal to or greater than the contract amount, or must be an insurance company domiciled in Louisiana or owned by Louisiana residents. If surety is qualified other than by listing on the Treasury list, the contract amount may not exceed fifteen percent of policyholders' surplus as shown by surety's most recent financial statements filed with the Louisiana Department of Insurance and may not exceed the amount of \$500,000. However, a Louisiana domiciled insurance company with at least an Arating in the latest printing of the A. M. Best's Key Rating Guide shall not be subject to the \$500,000 limitation, provided that the contract amount does not exceed ten percent of policyholders' surplus as shown in the latest A. M. Best's Key Rating Guide nor fifteen percent of policyholders' surplus as shown by surety's most recent financial statements filed with the Louisiana Department of Insurance. The Bond shall be signed by the surety's agent or attorney-in-fact. The Bond shall be in favor of the Coastal Protection and Restoration Authority.

8.2 Time of Delivery and Form of Bond

- 8.2.1 The Bidder shall deliver the required bond to the Owner simultaneous with the execution of the Contract.
- 8.2.2 Bond shall be in the form furnished by the Coastal Protection and Restoration Authority, entitled CONTRACT BETWEEN OWNER AND CONTRACTOR AND PERFORMANCE AND

PAYMENT BOND, a copy of which is included in the Bid Documents.

8.2.3 The Bidder shall require the Attorney-in-Fact who executes the required bond on behalf of the surety to affix thereto a certified and current copy of his power of Attorney.

ARTICLE 9

FORM OF AGREEMENT BETWEEN OWNER AND CONTRACTOR

- 9.1 Form to be Used
- 9.1.1 Form of the Contract to be used shall be furnished by the Coastal Protection and Restoration Authority, an example of which is bound in the Bid Documents.

9.2 Award

- 9.2.1 Before award of the Contract, the successful Bidder shall furnish to the Owner a copy of a Disclosure of Ownership Affidavit stamped by the Secretary of State, a certified copy of the minutes of the corporation or partnership meeting which authorized the party executing the bid to sign on behalf of the Contractor.
- 9.2.2 In accordance with Louisiana Law, when the Contract is awarded, the successful Bidder shall, at the time of the signing of the Contract, execute the Non-Collusion Affidavit included in the Contract Documents
- 9.2.3 When this project is financed either partially or entirely with State Bonds, the award of this Contract is contingent upon the sale of bonds by the State Bond Commission. The State shall incur no obligation to the Contractor until the Contract between Owner and Contractor is duly executed.

LOUISIANA UNIFORM PUBLIC WORK BID FORM

D O D 04007	BID FOR: Surplus Marsh Creation
P. O. Box 94095	Near Freshwater
Claiborne Office Building	
Baton Rouge, LA 70804	(ME-25SF)
(Owner to provide name and address of owner)	(Owner to provide name of project and other identifying information
	ents that she/he; a) has carefully examined and understands the Bidding his bid on any verbal instructions contrary to the Bidding Documents o
	miliar with the project site, and hereby proposes to provide all labor
	d to perform, in a workmanlike manner, all work and services for the
	, all in strict accordance with the Bidding Documents prepared by: Seller
	r to provide name of entity preparing bidding documents.)
D'II	1 11 's cal city's ADDENDA (Est al. 1) at
	cknowledges receipt of the following ADDENDA: (Enter the number the Bidder is acknowledging)
	Bidding Documents (including any and all unit prices designated "Base
Bid" * but not alternates) the sum of:	D 11 (d)
	Dollars (\$)
ALTERNATES: For any and all work required by designated as alternates in the unit price description.	the Bidding Documents for Alternates including any and all unit prices
Alternate No. 1 (ADD: Additional Acreage and Hydr	raulic Dredging and Marsh Fill) for the lump sum of:
	Dollars (\$)
Alternate No. 2 (ADD: Additional Acreage and Hydr	raulic Dredging and Marsh Fill) for the lump sum of:
Alternate No. 2 (ADD: Additional Acreage and Hydr	raulic Dredging and Marsh Fill) for the lump sum of: Dollars (\$)
Alternate No. 2 (ADD: Additional Acreage and Hydraute No. 3 (NOT APPLICABLE) for the lump su	raulic Dredging and Marsh Fill) for the lump sum of: Dollars (\$) um of:
Alternate No. 2 (ADD: Additional Acreage and Hydr Alternate No. 3 (NOT APPLICABLE) for the lump su NOT APPLICABLE	mulic Dredging and Marsh Fill) for the lump sum of: Dollars (\$) Dollars (\$ NOT APPLICABLE)
Alternate No. 2 (ADD: Additional Acreage and Hydr Alternate No. 3 (NOT APPLICABLE) for the lump su NOT APPLICABLE NAME OF BIDDER:	mulic Dredging and Marsh Fill) for the lump sum of: Dollars (\$) Dollars (\$ NOT APPLICABLE)
Alternate No. 2 (ADD: Additional Acreage and Hydr Alternate No. 3 (NOT APPLICABLE) for the lump su NOT APPLICABLE NAME OF BIDDER:	mulic Dredging and Marsh Fill) for the lump sum of: Dollars (\$) Dollars (\$ NOT APPLICABLE)
Alternate No. 2 (ADD: Additional Acreage and Hydr Alternate No. 3 (NOT APPLICABLE) for the lump su NOT APPLICABLE NAME OF BIDDER: ADDRESS OF BIDDER:	mulic Dredging and Marsh Fill) for the lump sum of: Dollars (\$) Dollars (\$ NOT APPLICABLE)
Alternate No. 2 (ADD: Additional Acreage and Hydr Alternate No. 3 (NOT APPLICABLE) for the lump su NOT APPLICABLE NAME OF BIDDER: ADDRESS OF BIDDER: LOUISIANA CONTRACTOR'S LICENSE NUMBER	mulic Dredging and Marsh Fill) for the lump sum of: Dollars (\$) Dollars (\$ NOT APPLICABLE)
Alternate No. 2 (ADD: Additional Acreage and Hydr Alternate No. 3 (NOT APPLICABLE) for the lump su NOT APPLICABLE NAME OF BIDDER: ADDRESS OF BIDDER: LOUISIANA CONTRACTOR'S LICENSE NUMI NAME OF AUTHORIZED SIGNATORY OF BID	maulic Dredging and Marsh Fill) for the lump sum of: Dollars (\$) Dollars (\$ NOT APPLICABLE) BER: DDER:
Alternate No. 2 (ADD: Additional Acreage and Hydr Alternate No. 3 (NOT APPLICABLE) for the lump su NOT APPLICABLE NAME OF BIDDER: ADDRESS OF BIDDER: LOUISIANA CONTRACTOR'S LICENSE NUMBER NAME OF AUTHORIZED SIGNATORY OF BID TITLE OF AUTHORIZED SIGNATORY OF BID	maulic Dredging and Marsh Fill) for the lump sum of: Dollars (\$) Dollars (\$ NOT APPLICABLE) BER: DDER: DDER:
Alternate No. 2 (ADD: Additional Acreage and Hydr Alternate No. 3 (NOT APPLICABLE) for the lump su NOT APPLICABLE NAME OF BIDDER: ADDRESS OF BIDDER: LOUISIANA CONTRACTOR'S LICENSE NUMBER NAME OF AUTHORIZED SIGNATORY OF BID TITLE OF AUTHORIZED SIGNATORY OF BID	maulic Dredging and Marsh Fill) for the lump sum of: Dollars (\$) Dollars (\$ NOT APPLICABLE) BER: DDER:

BID SECURITY in the form of a bid bond, certified check or cashier's check as prescribed by LA RS 38:2218.A is attached to and made a part of this bid.

^{*} The <u>Unit Price Form</u> shall be used if the contract includes unit prices. Otherwise it is not required and need not be included with the form. The number of unit prices that may be included is not limited and additional sheets may be included if needed.

^{**} If someone other than a corporate officer signs for the Bidder/Contractor, a copy of a corporate resolution or other signature authorization shall be required for submission of bid. Failure to include a copy of the appropriate signature authorization, if required, may result in the rejection of the bid unless bidder has complied with La. R.S. 38:2212(A)(1)(c) or RS 38:2212(O).

LOUISIANA UNIFORM PUBLIC WORK BID FORM UNIT PRICE FORM

TO: Facility Planning and Control	ning and Control		BID FOR: Surplus Marsh Creation	1 Creation	
P. O. Box 94095	095		Near Freshwater	ıter	
Claiborne Of	Claiborne Office Building		Bayou Project	1	
Baton Rouge, LA	, LA 70804		(ME-25SF)		
(Owner to provi	(Owner to provide name and address of owner)	of owner)	(Owner to provid	Owner to provide name of project and other identifying information	
UNIT PRICES: 1	This form shall be	used for any and all wo	rk required by the Bidding Documents and describe	UNIT PRICES: This form shall be used for any and all work required by the Bidding Documents and described as unit prices. Amounts shall be stated in figures and only in figures.	y in figures.
DESCRIPTION:	⊠ Base Bid or □ Alt.#	□ Alt.#	Mobilization and Demobilization		
REF. NO.	QUANTITY:	UNIT OF MEASURE:	UNIT PRICE	UNIT PRICE EXTENSION (Quantity times Unit Price)	
101	1	Lump Sum			
DESCRIPTION:	# 11 \ \[\tau_{\text{cond}} \ \text{Fig. (2)}	# 11 4	Section of the sectio		
DESCRIPTION:	Ex Base Bid or L	→ Alt.#	Construction Surveys		
REF. NO.	QUANTITY:	UNIT OF MEASURE:	UNIT PRICE	UNIT PRICE EXTENSION (Quantity times Unit Price)	
210	1	Lump Sum			
DESCRIPTION	X Base Rid or □ Alt #	# I/V	Grade Stakes and Flacoing		
REF. NO.	QUANTITY:	UNIT OF MEASURE:	UNIT PRICE	UNIT PRICE EXTENSION (Quantity times Unit Price)	
230	16	Each		,	
DESCRIPTION:	⊠ Base Bid or □ Alt.#	Alt.#	Hydraulic Dredging and Marsh Fill (Cut Volume)		
REF. NO.	QUANTITY:	UNIT OF MEASURE:	UNIT PRICE	UNIT PRICE EXTENSION (Quantity times Unit Price)	
330	494,274	Cubic Yards			
PEG CPIDETON:	4 1 4 C L:G G	# 71 4 [
DESCRIPTION:	Dase bid of	– Alt.# ––	Containment Dikes		
REF. NO.	QUANTITY:	UNIT OF MEASURE:	UNIT PRICE	UNIT PRICE EXTENSION (Quantity times Unit Price)	
401	9,955	Linear Feet			
DESCRIPTION:	⊠ Base Bid or □ Alt.#	⊐ Alt.#	Marsh Settlement Plates		
REF. NO.	QUANTITY:	UNIT OF MEASURE:	UNIT PRICE	UNIT PRICE EXTENSION (Quantity times Unit Price)	
501	2	Each			
DESCRIPTION:	☐ Base Bid or 🗷 Alt.# 1	☑ Alt.#1	Additional Mobilization and Demobilization		
REF. NO.	QUANTITY:	UNIT OF MEASURE:	UNIT PRICE	UNIT PRICE EXTENSION (Quantity times Unit Price)	
101	1	Lump Sum			
		:			
DESCRIPTION:	☐ Base Bid or 🗷 Alt.#	☑ Alt.# 1	Additional Construction Surveys		
REF. NO.	QUANTITY:	UNIT OF MEASURE:	UNIT PRICE	UNIT PRICE EXTENSION (Quantity times Unit Price)	
210	_	I mm Sum			

Wording for "DESCRIPTION" is to be provided by the Owner.

All quantities are estimated. The contractor will be paid based upon actual quantities as verified by the Owner

LOUISIANA UNIFORM PUBLIC WORK BID FORM UNIT PRICE FORM

TO: Facility Planning and Control	uing and Control		BID FOR: Surplus Marsh Creation	1 Creation
P. O. Box 94095	395		Near Freshwater	ter
Claiborne Office Building	fice Building		Bayou Project	
Baton Rouge, LA	, LA 70804		(ME-25SF)	
(Owner to provic	(Owner to provide name and address of owner)	of owner)	(Owner to provide	Owner to provide name of project and other identifying information
UNIT PRICES: T	his form shall be	used for any and all wor	rk required by the Bidding Documents and describe	UNIT PRICES: This form shall be used for any and all work required by the Bidding Documents and described as unit prices. Amounts shall be stated in figures and only in figures.
DESCRIPTION:	☐ Base Bid or 🖾 Alt.# 1	☐ Alt.# 1	Additional Grade Stakes and Flagging	
REF. NO.	QUANTITY:	UNIT OF MEASURE:	UNIT PRICE	UNIT PRICE EXTENSION (Quantity times Unit Price)
230	4	Each		
DESCRIPTION:	☐ Base Bid or 🖾 Alt.# 1	3 Alt.#1	Additional Hydraulic Dredging and Marsh Fill (Cut Volume)	lume)
REF. NO.	QUANTITY:	UNIT OF MEASURE:	UNIT PRICE	UNIT PRICE EXTENSION (Quantity times Unit Price)
330	161,226	Cubic Yards		
DESCRIPTION:	Rase Bid or 🔀 Alt #1	A 11 # 1	Additional Containment Dikes	
REF. NO.	OUANTITY:	UNIT OF MEASURE:	UNIT PRICE	UNIT PRICE EXTENSION (Ouantity times Unit Price)
401	329	Linear Feet		
DESCRIPTION:	☐ Base Bid or 🖾 Alt.# 1	☐ Alt.# 1	Additional Marsh Settlement Plates	
REF. NO.	QUANTITY:	UNIT OF MEASURE:	UNIT PRICE	UNIT PRICE EXTENSION (Quantity times Unit Price)
501	1	Each		
DESCRIPTION:	☐ Base Bid or 🖾 Alt.# 2	2 Alt.# 2	Additional Mobilization and Demobilization	
REF. NO.	QUANTITY:	UNIT OF MEASURE:	UNIT PRICE	UNIT PRICE EXTENSION (Quantity times Unit Price)
101	1	Lump Sum		
DESCRIPTION:	☐ Base Bid or 🖾 Alt.# 2	d Alt.# 2	Additional Construction Surveys	
REF. NO.	QUANTITY:	UNIT OF MEASURE:	UNIT PRICE	UNIT PRICE EXTENSION (Quantity times Unit Price)
210	1	Lump Sum		
DESCRIPTION:	☐ Base Bid or 🗷 Alt.# 2	☐ Alt.# 2	Additional Grade Stakes and Flagging	
REF. NO.	QUANTITY:	UNIT OF MEASURE:	UNIT PRICE	UNIT PRICE EXTENSION (Quantity times Unit Price)
230	5	Each		
DESCRIPTION:	☐ Base Bid or 🖾 Alt.# 2	d Alt.# 2	Additional Hydraulic Dredging and Marsh Fill (Cut Volume)	
REF. NO.	QUANTITY:	UNIT OF MEASURE:	UNIT PRICE	UNIT PRICE EXTENSION (Quantity times Unit Price)
330	267,690	Cubic Yards		

Wording for "DESCRIPTION" is to be provided by the Owner.
All quantities are estimated. The contractor will be paid based upon actual quantities as verified by the Owner

LOUISIANA UNIFORM PUBLIC WORK BID FORM UNIT PRICE FORM

CREATION: Disase Bid or Aut & Machineles Not Applicable Not App	It cable It cab	P. O. Brown Propert Non-Very Manner Providence of Tree Particles Qualitation of Direct Building Additional Companies (AMEL 2004) PROTE PROCESS. This form shall be used for any and all work required by the Bidding Documents and described as unit prices. Amounts shall be stated in figures and only in figure and only in figure and only in figures. Additional Companies on the Companies o): Facility Plan	TO: Facility Planning and Control		BID FOR: Surplus M.	Surplus Marsh Creation
Barour Poister and address of some of the participation of the partic	Charles Column	CHIRDTON OF BIALBIAN CONTROLS LAY TOWN CONTROLS BUILDINGS AND CONTROLS BUILDINGS BUILDINGS AND CONTROLS BUILDINGS BUILDINGS CONTROLS BUILDINGS BUILDINGS CONTROLS BUILDINGS BUILDINGS CONTROLS LAY TOWN CAPACITICS. This form shall be used for any and all work required by the Bidding Documents and described as unit prices. Amounts shall be stated in figures and only in figures and controls. This form shall be used for any and all work required by the Bidding Documents and described as unit prices. Amounts shall be stated in figures and only in figures. The town shall be used for any and all work required by the Bidding Documents and described as unit prices. Amounts shall be used for great the state of the building and described as unit prices. Amounts shall be used for great the state of the building and described as unit prices. Amounts shall be used for any and all work required by the Bidding Documents and described as unit prices. Amounts shall be stated in figures and only in figures and only in figures and only in figures and only the Bidding Documents and described as unit prices. Amounts shall be stated in figures and only in figures and only in figures and only the Bidding Documents and described as units to the Bidding Documents and described as units of the Bidding Documents and described as units to the Bidding Documents and described by the Owner. CKRITON: Dises Bid or D. All & MacApilicable and Documents are settlined ton	P. O. Box 94	.095		Near Fresk	ıwater
PRICES: This form shall be used for any and all work required by the Bidding Documents and described as unit prices. Amounts shall be used for any and all work required by the Bidding Documents and described as unit prices. Amounts shall be used for any and all work required by the Bidding Documents and described as unit prices. Amounts shall be used for any and all work required by the Bidding Documents and described as unit prices. Amounts shall be used for any and all work required by the Bidding Documents and described as unit prices. Amounts shall be used for any and all work required by the Bidding Document Dikss CERTON: 018ARTIFF: 018TO MASSIRES. Any adminishe LINIT PRICE EXTENSION (Quanty fonce the Price) CERTON: 018ARTIFF: 018TO MASSIRES. Not Applicable Not Appli	Charles Content of Project and other stronglying algorithms and described some and address of some address of some address o	Balton Rouge, 1. Anniety	Claiborne Of	ffice Building		Bayou Pro	ject
Oracle provide some of ablases of of	Charter to provide wone of projects and and any and all work required by the Bidding Documents and described as unit prices. Amounts shall be stated in figures and only in figures SCRIPTION: Or Applicable Not Applicab	TOWATCRS. This form shall be used for any and all work required by the Bidding Documents and described is unit proces. Amounts shall be stated in figures and only in figures. SCRIPTON: COLANTITY: UNIT OF MISSURE Not Applicable Not Appli	Baton Rouge	e, LA 70804		(ME-25SF	
CREPTON: CARACTER: from shall be used for any and all work required by the Bidding Documents and elsexthed as unit prices. Amounts shall be stated in figures and only in figures and only in figures. CREATON: DAMAITTY: UNIT OF MEASURE. Additional Continuent Dises. UNIT PRICE EXTENSION (Geomity some Unit Price) CREATON: QUANTITY: UNIT OF MEASURE. Not Applicable Not Applicable Not Applicable Not Applicable EEN NO. QUANTITY: UNIT OF MEASURE. Not Applicable Not Applicable Not Applicable Not Applicable CERTON: DAMAITTY: UNIT OF MEASURE. Not Applicable Not Applicable Not Applicable Not Applicable CERTON: QUANTITY: UNIT OF MEASURE. Not Applicable Not Applicable Not Applicable Not Applicable CREPTON: QUANTITY: UNIT OF MEASURE. Not Applicable Not Applicable Not Applicable Not Applicable CREPTON: DAMAITICABLE Not Applicable Not Applicable Not Applicable Not Applicable Not Applicable CREPTON: Dase Bid or Date Applicable Not Applicable Not Applicable Not Applicable <td>TRECES: This form stable less seld for any and all work required by the Bidding Documents and described as until prices. Amounts shall be stated in figures and only in figures SZRETION. UNIT PRICE STENSION (Quantity times that be stated in figures and only in figures and only in figures and only in figures. SZRETION: USANTITY: UNIT OF MEASURE. Not Applicable N</td> <td> CRETTON: Disce Bid of Miles Authority Committed by the Bidding Documents and described as unit prices. Amounts shall be stated in figures and only in figure SCRETON: Disce Bid of Miles Authority Committed by the Bidding Documents and described as unit prices. Amounts shall be stated in figures and only in figures SCRETON: UNIT OF MEASURE Authority Committed by the Bidding Documents and described as unit prices. Amounts shall be stated in figures and only in figures that or Authority Committed by the Applicable Not Applicable </td> <td>Owner to provi</td> <td>ide name and address</td> <td>s of owner)</td> <td>(Owner to pr</td> <td>ovide name of project and other identifying information</td>	TRECES: This form stable less seld for any and all work required by the Bidding Documents and described as until prices. Amounts shall be stated in figures and only in figures SZRETION. UNIT PRICE STENSION (Quantity times that be stated in figures and only in figures and only in figures and only in figures. SZRETION: USANTITY: UNIT OF MEASURE. Not Applicable N	CRETTON: Disce Bid of Miles Authority Committed by the Bidding Documents and described as unit prices. Amounts shall be stated in figures and only in figure SCRETON: Disce Bid of Miles Authority Committed by the Bidding Documents and described as unit prices. Amounts shall be stated in figures and only in figures SCRETON: UNIT OF MEASURE Authority Committed by the Bidding Documents and described as unit prices. Amounts shall be stated in figures and only in figures that or Authority Committed by the Applicable Not Applicable	Owner to provi	ide name and address	s of owner)	(Owner to pr	ovide name of project and other identifying information
licable UNIT PRICE Ilicable UNIT PRICE Dicable UNIT PRICE UNIT PRICE UNIT PRICE UNIT PRICE Icable UNIT PRICE UNIT PRICE Icable Icable UNIT PRICE Icable Icable UNIT PRICE Icable Icable Icable Icable UNIT PRICE Icable I	licable UNIT PRICE Ilicable UNIT PRICE Dicable Dicabl	licable UNIT PRICE Dicable	r Prices:	This form shall be	e used for any and all wo	rk required by the Bidding Documents and desc	ribed as unit prices. Amounts shall be stated in figures and only in fig
licable UNIT PRICE Dicable Dicab	Iicable Not licable Not load actual quantities as verified by the Owne	licable Incable Incabl	SCRIPTION:	☐ Base Bid or 🛭	☑ Alt.# 2		
licable licable licable licable UNIT PRICE licable	licable UNIT PRICE licable UNIT PRICE UNIT PRICE UNIT PRICE Ilicable Ilicable UNIT PRICE Ilicable UNIT PRICE UNIT P	licable Licable Licable Licable UNIT PRICE UNIT PRICE Licable UNIT PRICE Licable UNIT PRICE Licable UNIT PRICE UNIT PRICE Licable UNIT PRICE Not Licable UNIT PRICE Not Licable UNIT PRICE Not Licable Licable Licable UNIT PRICE Not Licable	REF. NO.	QUANTITY:	UNIT OF MEASURE:	UNIT PRICE	UNIT PRICE EXTENSION (Quantity times Unit Price)
licable UNIT PRICE Not licable UNIT PRICE Jicable UNIT PRICE Ilicable Ilicable UNIT PRICE Ilicable Ilicable UNIT PRICE Ilicable Il	licable UNIT PRICE Not licable UNIT PRICE Ilicable Ilicable UNIT PRICE Ilicable I	licable UNIT PRICE Not licable UNIT PRICE Licable UNIT PRICE Licable UNIT PRICE Not licable UNIT PRICE UNIT PRICE Not licable UNIT PRICE Not		1,987	Linear Feet		
licable UNIT PRICE Not licable UNIT PRICE Ilicable Ilicable UNIT PRICE Ilicable Ilica	licable UNIT PRICE Not licable UNIT PRICE Ilicable Ilicable UNIT PRICE Ilicable	licable UNIT PRICE Dicable UNIT PRICE Ilcable UNIT PRICE Dicable UNIT PRICE Ilcable UNIT PRICE Dicable UNIT PRICE Ilcable Ilcable UNIT PRICE Ilcable Ilcable UNIT PRICE Ilcable Ilcable Ilcable Ilcable Ilcable Incable Ilcable Ilcable Ilcable Ilcable Incable Ilcable	CRIPTION:	☐ Base Bid or □	☐ Alt.# Not Applicable	Not Applicable	
licable LICADLE LICADL	licable UNIT PRICE UNIT PRICE Ilicable UNIT PRICE UNIT PRICE Ilicable Ilicable Ilicable Ilicable UNIT PRICE Ilicable Ilicabl	licable UNIT PRICE Ilicable UNIT PRICE UNIT PRICE Ilicable UNIT PRICE UNIT PRICE Ilicable Ilicable UNIT PRICE Ilicable UNIT PRICE Ilicable Ilicable UNIT PRICE Ilicable Ilicable Ilicable UNIT PRICE Ilicable Ilicable UNIT PRICE Ilicable Ilicable Ilicable Ilicable Ilicable Ilicable Ilicable Ilicable Inot Ilicable Inot Ilicable Inot Ilicable Inot Ilicable Inot Ilicable Inot Ilicable Ilicable Inot Ilicable Ilicable Ilicable Ilicable Ilicable Ilicable Inot Ino	REF. NO.	QUANTITY:	UNIT OF MEASURE:	UNIT PRICE	UNIT PRICE EXTENSION (Quantity times Unit Price)
licable UNIT PRICE Not licable UNIT PRICE Not licable UNIT PRICE Dicable UNIT PRICE Not licable UNIT PRICE Dicable UNIT PRICE Sicable UNIT PRICE Ilcable UNIT PRICE Not licable UNIT PRICE Not licable Ilcable UNIT PRICE Not	licable UNIT PRICE Not	licable UNIT PRICE Not licable UNIT PRICE Not licable UNIT PRICE Solicable UNIT PRICE Icable UNIT PRICE Icable UNIT PRICE Icable UNIT PRICE Not licable UNIT PRICE Not licable UNIT PRICE Not licable UNIT PRICE Not licable Icable UNIT PRICE Not licable Icable UNIT PRICE Not licable Icable Incable Incabl	Applicable	Not Applicable	Not Applicable	Not Applicable	Not Applicable
licable UNIT PRICE Not	licable UNIT PRICE Not licable UNIT PRICE Ilicable Ilicable UNIT PRICE Ilicable Ilicable UNIT PRICE Ilicable Ili	licable UNIT PRICE Ilicable Ilicable UNIT PRICE Ilicable Ilicable UNIT PRICE Ilicable Ilicab	CRIPTION:	☐ Base Bid or☐	1 Alt.# Not Applicable	Not Applicable	
licable LICabl	licable LICADLE LICADL	licable LICADLE LICADL	EF. NO.	QUANTITY:	UNIT OF MEASURE:	UNIT PRICE	UNIT PRICE EXTENSION (Quantity times Unit Price)
licable UNIT PRICE Not	licable UNIT PRICE Not	licable UNIT PRICE Not	Applicable	Not Applicable	Not Applicable	Not Applicable	Not Applicable
licable UNIT PRICE Not licable UNIT PRICE Not licable UNIT PRICE Dicable UNIT PRICE Ilicable UNIT PRICE OUNIT PRICE Not licable UNIT PRICE Not licable UNIT PRICE Not	licable licable UNIT PRICE Dicable UNIT PRICE Ilicable UNIT PRICE Not licable UNIT PRICE Ilicable UNIT PRICE Not licable UNIT PRICE Not licable UNIT PRICE Not licable ONIT PRICE Not licable ONIT PRICE Not licable ONIT PRICE Not pon actual quantities as verified by the Owne	licable UNIT PRICE Dicable UNIT PRICE Ilicable UNIT PRICE UNIT PRICE Not Slicable UNIT PRICE Ilicable UNIT PRICE Not Slicable Not Slicable UNIT PRICE Not Slicable Not Slicable UNIT PRICE Not	CRIPTION:	☐ Base Bid or □		Not Applicable	
licable UNIT PRICE Not	licable LICABLE UNIT PRICE Not licable Dicable Dicable Dicable Ilcable ONIT PRICE Not licable Don actual quantities as verified by the Owne	licable UNIT PRICE licable UNIT PRICE Ilicable UNIT PRICE Not Slicable UNIT PRICE UNIT PRICE Not licable UNIT PRICE Not licable UNIT PRICE Not licable UNIT PRICE Not pon actual quantities as verified by the Owne	REF. NO.	QUANTITY:	UNIT OF MEASURE:	UNIT PRICE	UNIT PRICE EXTENSION (Quantity times Unit Price)
licable UNIT PRICE Not licable UNIT PRICE Dicable UNIT PRICE Not licable UNIT PRICE Not licable UNIT PRICE Not licable UNIT PRICE Not	licable UNIT PRICE licable UNIT PRICE Not licable UNIT PRICE licable UNIT PRICE Not licable UNIT PRICE Not licable UNIT PRICE Not licable UNIT PRICE Not pon actual quantities as verified by the Owne	licable UNIT PRICE Not licable Don actual quantities as verified by the Owne	Applicable	Not Applicable	Not Applicable	Not Applicable	Not Applicable
licable UNIT PRICE Not	licable UNIT PRICE Dicable UNIT PRICE Not Dicable Dicable UNIT PRICE Not Dicable Dicable Not Di	licable UNIT PRICE Dicable UNIT PRICE Ilicable UNIT PRICE Ilicable UNIT PRICE Ilicable UNIT PRICE Ilicable Incable UNIT PRICE Ilicable Incable					
licable UNIT PRICE Not Licable UNIT PRICE Not Licable UNIT PRICE Not Licable Not Licable Licable Not Licable Licable Not Licable Not Licable L	UNIT PRICE licable UNIT PRICE Not licable UNIT PRICE Not licable UNIT PRICE Not licable UNIT PRICE Not licable OUNIT PRICE Not pon actual quantities as verified by the Owne	licable UNIT PRICE Not Licable Don actual quantities as verified by the Owne	CRIPTION:	☐ Base Bid or □	☐ Alt.# Not Applicable	Not Applicable	
licable UNIT PRICE Not licable UNIT PRICE Not licable UNIT PRICE Not licable UNIT PRICE Not	licable UNIT PRICE Not licable UNIT PRICE Ilicable UNIT PRICE Olicable UNIT PRICE Olicable UNIT PRICE Olicable Ounit Price Oun	licable UNIT PRICE Icable UNIT PRICE Icable UNIT PRICE Not Ilcable UNIT PRICE Not Ilcable UNIT PRICE Not Ilcable UNIT PRICE Not pon actual quantities as verified by the Owne	EF. NO.	QUANTITY:	UNIT OF MEASURE:	UNIT PRICE	UNIT PRICE EXTENSION (Quantity times Unit Price)
licable UNIT PRICE Not licable UNIT PRICE Jicable UNIT PRICE Not licable UNIT PRICE Not	licable UNIT PRICE Not licable UNIT PRICE Not licable UNIT PRICE Not licable UNIT PRICE Not pon actual quantities as verified by the Owne	licable UNIT PRICE Not licable UNIT PRICE Not licable UNIT PRICE Not licable UNIT PRICE Not pon actual quantities as verified by the Owne	Applicable	Not Applicable		Not Applicable	Not Applicable
licable UNIT PRICE Not Licable UNIT PRICE Not Licable UNIT PRICE Not Licable UNIT PRICE Not	licable UNIT PRICE Not Licable UNIT PRICE Not Licable UNIT PRICE Not Dicable UNIT PRICE Not Dicable ONIT PRICE Not Not	licable UNIT PRICE Not licable UNIT PRICE Not licable UNIT PRICE Not licable UNIT PRICE Not plicable Not plicable Not locable Not	CRIPTION:	☐ Base Bid or ☐	☐ Alt.# Not Applicable	Not Applicable	
licable UNIT PRICE Dicable UNIT PRICE Ilicable UNIT PRICE Not Ilicable UNIT PRICE Not	licable UNIT PRICE Not licable UNIT PRICE Not licable UNIT PRICE Not pon actual quantities as verified by the Owne	licable UNIT PRICE Not licable UNIT PRICE Not licable UNIT PRICE Not Dicable ONIT PRICE Not Not Dicable Not Don actual quantities as verified by the Owne	EF. NO.	QUANTITY:	UNIT OF MEASURE:	UNIT PRICE	UNIT PRICE EXTENSION (Quantity times Unit Price)
licable UNIT PRICE Not licable UNIT PRICE Not licable UNIT PRICE Not	licable UNIT PRICE Not licable UNIT PRICE Not pon actual quantities as verified by the Owne	licable UNIT PRICE Not licable UNIT PRICE Not Dicable UNIT PRICE Not pon actual quantities as verified by the Owne	Applicable	Not Applicable	Not Applicable	Not Applicable	Not Applicable
licable Not UNIT PRICE Not UNIT PRICE Not UNIT PRICE Not	licable UNIT PRICE Not Licable UNIT PRICE ONIT PRICE Dicable Don actual quantities as verified by the Owne	UNIT PRICE licable UNIT PRICE Olicable licable pon actual quantities as verified by the Owne	CRIPTION:	☐ Base Bid or☐	Alt.# Not Applicable	Not Applicable	
licable Not UNIT PRICE UNIT PRICE Not	licable UNIT PRICE licable pon actual quantities as verified by the Owner	licable UNIT PRICE Not plicable Unor price Not pon actual quantities as verified by the Owne	EF. NO.	QUANTITY:	UNIT OF MEASURE:	UNIT PRICE	UNIT PRICE EXTENSION (Quantity times Unit Price)
licable UNIT PRICE Not	licable UNIT PRICE Dicable Don actual quantities as verified by the Owne	licable UNIT PRICE Dicable Don actual quantities as verified by the Owne	Applicable	Not Applicable	Not Applicable	Not Applicable	Not Applicable
UNIT PRICE Not	ONIT PRICE Dicable Don actual quantities as verified by the Owne	ONIT PRICE Dicable Not pon actual quantities as verified by the Owne	CRIPTION:	☐ Base Bid or ☐	☐ Alt.# Not Applicable	Not Applicable	
blicable	olicable pon actual quantities as verified by the O	olicable pon actual quantities as verified by the O	REF. NO.	QUANTITY:	UNIT OF MEASURE:		UNIT PRICE EXTENSION (Quantity times Unit Price)
ling for "DESCRIPTION" is to be provided by the Owner.	ling for "DESCRIPTION" is to be provided by the Owner. Lantities are estimated. The contractor will be paid based upon actual quantities as verified by the Owner	ling for "DESCRIPTION" is to be provided by the Owner. Jantities are estimated. The contractor will be paid based upon actual quantities as verified by the Owner	Applicable	Not Applicable	Not Applicable	Not Applicable	Not Applicable
confiting one estimated. The contractor will be noted to not because the contract of worth of the contractor of the cont	напилем ате емплатеч. тне сопиластот wnr De paru Daseu upon actuar quantines as vermeu Dy ure Owner	напилем аге емплавси. тле сопиластот wn De paru Daseu upon actual quantines as vernieu by me Owner	ling for "DE	SCRIPTION" i	is to be provided by the	Owner.	,

BID BOND

FOR

COASTAL PROTECTION AND RESTORATION AUTHORITY

	Date:
KNOW ALL MEN BY THESE PRESENTS:	
That	of ,
as Principal, and	, as Surety,
are held and firmly bound unto the State of Louisiana,	Division of Administration, Coastal Protection and
Restoration Authority (Obligee), in the full and just su	um of five (5%) percent of the total amount of this
proposal, including all alternates, lawful money of the truly be made, we bind ourselves, our heirs, executors, severally firmly by these presents.	
Surety represents that it is listed on the curr Management Service list of approved bonding compar that the amount for which it obligates itself in this instr company with at least an A- rating in the latest printing qualifies by virtue of its Best's listing, the Bond amo surplus as shown in the latest A. M. Best's Key Rating 6	rument or that it is a Louisiana domiciled insurance g of the A. M. Best's Key Rating Guide. If surety bunt may not exceed ten percent of policyholders'
Surety further represents that it is licensed to Bond is signed by surety's agent or attorney-in-fact. The of attorney.	do business in the State of Louisiana and that this nis Bid Bond is accompanied by appropriate power
THE CONDITION OF THIS OBLIGATION submitting its proposal to the Obligee on a Contract for	IS SUCH that, whereas said Principal is herewith::
NOW, THEREFORE, if the said Contract be within such time as may be specified, enter into the C bond to secure the performance of the terms and condi Obligee, then this obligation shall be void; otherwise the	itions of the Contract with surety acceptable to the
PRINCIPAL (BIDDER)	SURETY
BY:	BY:
AUTHORIZED OFFICER-OWNER-PARTNER	AGENT OR ATTORNEY-IN-FACT(SEAL)

SURPLUS MARSH CREATION NEAR FRESHWATER BAYOU PROJECT

ME-25SF Project No.

Name of Project

STATE OF	 	
PARISH OF		

ATTESTATIONS AFFIDAVIT

Before me, the undersigned notary public, duly commissioned and qualified in and for the parish and state aforesaid, personally came and appeared Affiant, who after being duly sworn, attested as follows:

LA. R.S. 38:2227 PAST CRIMINAL CONVICTIONS OF BIDDERS

- A. No sole proprietor or individual partner, incorporator, director, manager, officer, organizer, or member who has a minimum of a ten percent (10%) ownership in the bidding entity named below has been convicted of, or has entered a plea of guilty or nolo contendere to any of the following state crimes or equivalent federal crimes:
 - (a) Public bribery (R.S. 14:118)
- (c) Extortion (R.S. 14:66)
- (b) Corrupt influencing (R.S. 14:120)
- (d) Money laundering (R.S. 14:23)
- B. Within the past five years from the project bid date, no sole proprietor or individual partner, incorporator, director, manager, officer, organizer, or member who has a minimum of a ten percent (10%) ownership in the bidding entity named below has been convicted of, or has entered a plea of guilty or nolo contendere to any of the following state crimes or equivalent federal crimes, during the solicitation or execution of a contract or bid awarded pursuant to the provisions of Chapter 10 of Title 38 of the Louisiana Revised Statutes:
 - (a) Theft (R.S. 14:67)
 - (b) Identity Theft (R.S. 14:67.16)
 - (c) Theft of a Business Record (R.S. 14:67.20)
 - (d) False Accounting (R.S. 14:70)
 - (e) Issuing Worthless Checks (R.S. 14:71)

- (f) Bank Fraud (R.S. 14:71.1)
- (g) Forgery (R.S. 14:72)
- (h) Contractors; Misapplication of Payments (R.S. 14:202)
- (i) Malfeasance in Office (R.S. 14:134)

SURPLUS MARSH CREATION NEAR FRESHWATER BAYOU PROJECT

ME-25SF Project No.

Name of Project

LA. R.S. 38:2212.10 Verification of Employees

- A. At the time of bidding, Appearer is registered and participates in a status verification system to verify that all new hires in the state of Louisiana are legal citizens of the United States or are legal aliens.
- B. If awarded the contract, Appearer shall continue, during the term of the contract, to utilize a status verification system to verify the legal status of all new employees in the state of Louisiana.
- C. If awarded the contract, Appearer shall require all subcontractors to submit to it a sworn affidavit verifying compliance with Paragraphs (A) and (B) of this Subsection.

LA. R.S. 23:1726(B) Certification Regarding Unpaid Workers Compensation Insurance

- A. R.S. 23:1726 prohibits any entity against whom an assessment under Part X of Chapter 11 of Title 23 of the Louisiana Revised Statutes of 1950 (Alternative Collection Procedures & Assessments) is in effect, and whose right to appeal that assessment is exhausted, from submitting a bid or proposal for or obtaining any contract pursuant to Chapter 10 of Title 38 of the Louisiana Revised Statutes of 1950 and Chapters 16 and 17 of Title 39 of the Louisiana Revised Statutes of 1950.
- B. By signing this bid /proposal, Affiant certifies that no such assessment is in effect against the bidding/proposing entity.

NAME OF BIDDER	NAME OF AUTHORIZED SIGNATORY OF BIDDER
DATE	TITLE OF AUTHORIZED SIGNATORY OF BIDDER
SIGNATURE OF AUTHORIZED SI	GNATORY OF BIDDER/AFFIANT
Sworn to and subscribed before	me by Affiant on the day of , 20
	Notary Public

FOR INFORMATION ONLY

This document will be prepared by the Coastal Protection and Restoration Authority in the form appropriate for the project.

CONTRACT BETWEEN OWNER AND CONTRACTOR AND PERFORMANCE AND PAYMENT BOND

	This agreement entered into this	day of	, 2013,
by	This agreement entered into this hereinafter called the "Contr	ractor", whose business address is	and the State of
Lou	isiana Coastal Protection and Restoration A	authority, herein represented by the co	ontracting officer executing this
con	tract, hereinafter called the "Owner".		
	Witnesseth that the Contractor and the	Owner in consideration of premis	ses and the mutual covenants:
cons	sideration and agreement herein contained, a		os and the mataar covenants,
buil	Statement of Work: The contractor shall f d, construct and complete in a thorough and		form all of the work required to
	Project No		
	State ID No	Site Code	
in s	rict accordance with Contract Documents pr	repared by the Owner.	
Spe Ford Proof ther	It is recognized by the parties herein that tation, the Plans, Specifications (includifications), Any Addenda thereto, Instruction, Bonds (Bid, Performance, and Payment), beed, Change Orders, and Claims, if any, in eby agree that they shall be bound by sail tained in the aforementioned Contract Documents at though said Contract Documents were	ading General Provisions, Special on to Bidders, this Contract, Adverting any Submitted Post-Bid Documentating and obligations upon the diduties and obligations. For these aments are incorporated herein by ref	l Provisions, and Technical sement for Bids, Affidavit, Bid ion, Notice of Award, Notice to e parties herein, and said parties purposes, all of the provisions
and	Time for Completion: The work shall be cashall be completed within consecutive		
eacl	<u>Liquidated Damages</u> : Contractor shall be consecutive calendar day which work is no		
	Compensation to be paid to the Contract sideration for the performance of the contesents the Contract Price.		
auth this obli Dol	Performance and Payment Bond: To these, a corporation organized and orized to transact business in the State of contract and of the Contract Documents or gates his said company, as Surety for the slars (\$). By issuance of this 38:2219.	I existing under the laws of the S Louisiana, as surety, who declared the mentioned herein, he hereby in his c aid Contractor, unto the said Owner	tate of, and duly hat having taken cognizance of apacity as its Attorney in Fact, up to the sum of

The condition of this performance and payment bond shall be that should the Contractor herein not perform the contract in accordance with the terms and conditions hereof, or should said Contractor not fully indemnify and save harmless the Owner, from all cost and damages which he may suffer by said Contractor's non-performance or should said Contractor not pay all persons who have and fulfill obligations to perform labor and/or furnish materials in the prosecution of the work provided for herein, including by way of example workmen, laborers, mechanics, and furnishers of materials, machinery, equipment and fixtures, then said Surety agrees and is bound to so perform the contract and make said payment(s).

Provided, that any alterations which may be made in the terms of the contract or in the work to be done under it, or the giving by the Owner of any extensions of time for the performance of the contract, or any other forbearance on the part of either the Owner or the Contractor to the other shall not in any way release the Contractor or the Surety from their liability hereunder, notice to the Surety of any such alterations, extensions or other forbearance being hereby waived.

The Contractor agrees to abide by the requirements of the following as applicable: Title VI and VII of the Civil Rights Act of 1964, as amended by the Equal Opportunity Act of 1972, Federal Executive Order 11246, the Federal Rehabilitation Act of 1973, as amended, the Vietnam Era Veteran's Readjustment Assistance Act of 1974, Title IX of the Education Amendments of 1972, the Age Act of 1972, and contractor agrees to abide by the requirements of the Americans with Disabilities Act of 1990.

Contractor agrees not to discriminate in its employment practices, and will render services under this contract without regard to race, color, sex, religion, national origin, genetic information, age or disabilities. Any act of discrimination committed by Contractor or failure to comply with these statutory obligations when applicable shall be grounds for termination of this contract.

In Witness whereof, the parties hereto on the day and year first above written have executed this agreement in Seven (7) counterparts, each of which shall, without proof or accountancy for the other counterparts, be deemed an original thereof.

WITNESSES:	STATE OF LOUISIANA COASTAL PROTECTION AND RESTORATION AUTHORITY
	BY:
	Jerome Zeringue, Executive Director
WITNESSES:	CONTRACTOR:
	BY:
WITNESSES:	SURETY:
	BY:

STATE OF LOUISIANA PARISH OF	
PROJECT NO	NAME
AFFID	AVIT
Before me, the undersigned authority, duly commiss aforesaid, personally came and appeared representation representation of the property	
PAR	Г І.
Section 2224 of Part II of Chapter 10 of Title 38 of the	Louisiana Revised Statutes, as amended.
(1) That affiant employed no person, corporation, findirectly, to secure the public contract under which he receive affiant whose services in connection with the construction project or in securing the public contract were in the regular	ction, alteration or demolition of the public building or
(2) That no part of the Contract price received by affirm, association, or other organization for soliciting the compensation to persons regularly employed by the affia alteration or demolition of the public building or project we	nt whose services in connection with the construction,
PART	ſII.
Section 2190 of Part I of Chapter 10 of Title 38 of the	Louisiana Revised Statutes, as amended.
That affiant, if an architect or engineer, or representate either directly or indirectly, in any corporation, firm, partner the construction of a public work when the architect or engineeither directly or indirectly, in connection with the public was	neer has performed architectural or engineering services,
For the purposes of this Section, a "substantial fina traded on the American Stock Exchange or the New York S	ncial interest" shall exclude any interest in stock being tock Exchange.
That affiant, if subject to the provisions of this secionvolved for the violation of this section.	ction, does hereby agree to be subject to the penalties
<u>-</u>	AFFIANT
SWORN TO AND SUBSCRIBED BEFORE ME TH	DAY OF, 2013.
	NOTARY

PART I GENERAL PROVISIONS

GP-1 DEFINITION OF TERMS

Whenever used in the Bidding Requirements or Contract Documents and printed with initial capital letters, the terms listed below will have the meanings indicated which are applicable to the singular or plural thereof. In addition to terms specifically defined, terms with initial capital letters in the Contract Documents include references to identified articles and paragraphs and the titles of other documents or forms.

Unless stated otherwise in the Contract Documents, words or phrases which have a well-known technical or construction industry or trade meaning are used in the Contract Documents in accordance with such recognized meaning.

- a. <u>Acceptance</u>: A written approval from the Engineer which certifies that specific items of work in the Contract have been completed and/or obligations have been fulfilled by the Contractor.
- b. <u>Addenda</u>: Those written or graphic documents which are issued prior to opening of Bids in accordance with the Bidding Requirements and clarify or change the bidding requirements or the proposed Contract Documents.
- c. <u>Application of Payment</u>: That form which is used by the Contractor to request partial and final payment and is deemed acceptable to the Owner. It shall be accompanied by any supporting documentation required by the Contract Documents.
- d. A.S.T.M.: American Society for Testing and Materials.
- e. <u>Bid</u>: An offer or proposal submitted on the prescribed form setting forth the prices for the Work.
- f. <u>Bidder</u>: The person, association of persons, firm, or corporation submitting a proposal for the Work.
- g. <u>Bidding Requirements</u>: The Advertisement for Bids, Instructions to Bidders, Form of Bid Security, if any, and Bid Form with any supplements.
- h. <u>Change Order</u>: A written order which is submitted to the Contractor, signed by the Owner, and authorizes an addition, deletion, or revision in the Work, or an adjustment in the contract price or the contract time issued after the effective date of the Contract.
- Claim: A written demand or assertion by Owner or Contractor seeking an adjustment of Contract Price or Contract Times, or both or other relief with respect to the terms of the Contract.
- j. <u>Contract</u>: The written agreement between the Owner and the Contractor which defines the work to be completed and shall be understood to include the Plans, Specifications, Instructions To Bidders, Agreement, Advertisement For Bids, Affidavit, Bid Form, Bid Bond, Performance and Payment Bond, Notice of Award, Notice to Proceed, and Change Orders, and Claims.

- k. <u>Contract Documents</u>: The Contract, all addenda which pertains to the Contract Documents, Bid Documents and specified Attachments accompanying the Bid and any post-bid documentation submitted prior to the Notice of Award, Contractor's Bid when attached as an exhibit to the Agreement, the Bonds (Bid and Performance/Payment), General Provisions, Special Provisions, Technical Specifications, Plans, and all Field or Change Orders issued after the execution of the Agreement. Shop Drawings and other submittals by the Contractor are not Contract Documents.
- 1. <u>Contract Price</u>: The moneys payable by the Owner to the Contractor for the Work in accordance with the Contract Documents as stated in the Contract.
- m. <u>Contract Time</u>: The number of calendar days specified in the Contract for completion of the Work, together with any extensions authorized through change orders.
- n. <u>Contractor</u>: The person, association of persons, firm, or corporation entering into the duly awarded Contract.
- o. <u>Contracting Agency</u>: The State of Louisiana, Coastal Protection and Restoration Authority (CPRA).
- p. <u>Day</u>: When any period of time is referred to in the Contract Documents using days, it will be computed to exclude the first day and include the last day of such period. If the last day of any such period falls on a Saturday, Sunday, or a legal holiday, that day will be omitted from the computation. A calendar day is measured as twenty-four (24) hour period starting at midnight and ending the following midnight.
- q. <u>Design Report</u>: A written report by the Engineer which provides the design methodology for the Work.
- r. <u>Effective Date of the Contract</u>: The date indicated in the Contract on which it becomes effective.
- s. <u>Engineer</u>: The State of Louisiana, Coastal Protection and Restoration Authority, or its designee.
- t. <u>Equipment</u>: All machinery, implements, and power-tools, in conjunction with the necessary supplies for the operation, upkeep, maintenance, and all other tools and apparatuses necessary for the proper construction and acceptable completion of the Work.
- u. <u>Extension of Contract</u>: Any extension of time for completion of Work beyond the Contract Time which is granted by the Owner, recommended by the Engineer and approved by the Coastal Protection and Restoration Authority in the form of a Change Order.
- v. <u>Federal Sponsor</u>: The federal agency which has been tasked, if applicable, to manage the implementation of the project.
- w. <u>Field Order</u>: A written order issued by the Engineer which requires minor changes in the Work but which does not involve a change in the Contract Price or Contract Time.

- x. <u>Laboratory</u>: The firm, company, or corporation which is used to test materials and is approved for use by the Engineer.
- y. <u>Laws and Regulations; Laws or Regulations</u>: Any and all applicable laws, rules, regulations, ordinances, codes, and orders of any and all governmental bodies, agencies, authorities, and courts having jurisdiction.
- z. <u>Materials</u>: Any substance used in the Work to build structures, but does not include material used in false work or other temporary structures not incorporated in the Work.
- aa. <u>Milestone</u>: A principal event specified in the Contract Documents relating to an intermediated completion date or time prior to the Contract Times.
- bb. <u>Notice of Award</u>: A written notice to the successful Bidder stating that the Bid has been accepted by the Owner and that the successful Bidder is required to execute the Contract and furnish the Payment and Performance Bond and Non-Collusion Affidavit.
- cc. <u>Notice to Proceed</u>: The written notice to the Contractor by the Owner which provides the starting date for the Contract Time.
- dd. Owner: The Owner is the State of Louisiana (State) which acts through the Contracting Agency.
- ee. <u>Performance and Payment Bond</u>: The approved form of security furnished by the Contractor and Surety for the faithful performance of the Work, and the payment for all labor, materials, and/or obligations incurred by the Contractor in the prosecution thereof.
- ff. <u>Plans</u>: That part of the Contract Documents prepared or approved by the Engineer which graphically shows the scope, intent, and character of the Work to be completed by the Contractor.
- gg. <u>Project Site</u>: The location where the Work is to be performed as stated in the Contract Documents.
- hh. Resident Project Representative: An authorized representative of the Engineer who is responsible to inspect the Work and materials furnished by the Contractor.
- ii. <u>Right-of-way</u>: That entire area reserved for constructing, maintaining, and protecting the proposed improvement, structures, and appurtenances of the Work.
- jj. <u>Samples</u>: Physical examples of materials, equipment, or workmanship that are representative of some portion of the Work and which establish the standards by which such portions of the Work will be judged.
- kk. <u>Shop Drawings</u>: All drawings, diagrams, illustrations, schedules, and other data or information which are specifically prepared or assembled by or for the Contractor and submitted by the Contractor to illustrate some portion of the Work to be performed.

- II. <u>Specifications</u>: That part of the Contract Documents consisting of written technical descriptions of materials, equipment, systems, standards, and workmanship as applied to the work to be performed and certain administrative details applicable thereto.
- mm. State: The State of Louisiana.
- nn. <u>Structures</u>: Bridges, plugs, weirs, bulkheads, berms, dams, levees, and other miscellaneous construction encountered during the Work and not otherwise classified herein.
- oo. <u>Subcontractor</u>: Any person, association of persons, firm, or corporation who contracts with the Contractor to perform any part of the project covered by the Contract.
- pp. <u>Submittals</u>: Certificates, samples, shop drawings, and all other project data which are submitted to the Engineer in order to verify that the correct products will be installed on the project.
- qq. <u>Successful Bidder</u>: The lowest responsible Bidder whom the Owner makes an award.
- rr. <u>Special Provisions</u>: That part of the Contract Documents which amends or supplements these General Provisions.
- ss. <u>Surety</u>: The corporate body, licensed to do business in Louisiana, bound with and for the Contractor's primary liability, and engages to be responsible for payment of all obligations pertaining to acceptable performance of the Work contracted.
- tt. <u>Temporary Structures</u>: Any non-permanent structure required while engaged in the prosecution of the Contract.
- uu. Work: All work specified herein or indicated on the Plans.
- vv. Work Plan: A written plan by the Contractor that details how the Work will be provided including layout drawings, projected schedule (Initial Progress Schedule), and a list of labor hours, materials, and equipment.

GP-2 BID REQUIREMENTS

The Contract and Bonds which govern the Work shall be performed in accordance with the Plans, Specifications, and the <u>Louisiana Standard Specifications for Roads and Bridges</u>, 2006 edition. The Bidder understands that all quantities for performing the Work have been estimated by the Engineer, and that the Bid shall be the sum of the quantities multiplied by their respective unit rates. The Contract shall be awarded by the Owner through a comparison of all bids. It is the responsibility of each Bidder before submitting a Bid to:

- a. Examine the Bidding Documents including the Plans and Specifications and any Addenda or related data identified in the Bidding Documents;
- b. Visit the Project Site to become familiar with the local conditions if they are believed to affect cost, progress, or the completion of the Work;

- c. Become familiar and satisfied with all federal, state, and local Laws and Regulations that may affect cost, progress, or the completion of the Work;
- d. Study and correlate all information known to the Bidder including observations obtained from Bidder's visits, if any, to the Project Site, with the Bidding Documents;
- e. Submit a written notice to the Engineer within three (3) days regarding any conflicts, errors, ambiguities, or discrepancies discovered in the Bidding Documents and confirm that the written resolution thereof by the Engineer is acceptable to the Bidder; and
- f. Determine that the Bidding Documents are generally sufficient to convey an understanding of all terms and conditions for completing the required Work.

The submission of a Bid will constitute an incontrovertible representation that the Bidder has complied with every requirement of these Specifications. The Bidder shall comply with all other requirements specified in the Advertisement For Bids and the Instruction To Bidders.

GP-3 AVAILABILITY OF PLANS AND SPECIFICATIONS

One (1) set of Plans and Specifications shall be furnished to each Bidder. Three (3) sets of the Plans and Specifications shall be furnished to the Contractor upon award of the Contract. Additional sets may be furnished to the Contractor upon request from the Engineering Division of the Coastal Protection and Restoration Authority, 450 Laurel Street, 11th Floor, Baton Rouge, Louisiana 70801.

GP-4 LAWS, REGULATIONS, STANDARDS, SPECIFICATIONS, AND CODES

Bidders are required to become familiar and remain in compliance with all Federal, State, and local laws, ordinances, and regulations and all orders and decrees of bodies or tribunals having any jurisdiction or authority which may affect those employed for the execution of the Work or which may affect the conduct of the Work. The Contractor shall indemnify the Owner and its representatives against any claim or liability arising from all violations of any laws, bylaws, ordinances, codes, regulations, orders, or decrees, whether by the Contractor or by the Contractor's employees. The filing of a bid will be presumptive evidence that the Bidder has complied with this requirement. The Owner will not be responsible for any inaccurate interpretations or conclusions drawn by the Contractor from information and documentation provided by the Owner.

References to standards, specifications, manuals, or codes of any technical society, organization, or association, or to Laws and Regulations, whether such reference be specific or by implication, may not be in effect at the time of opening the Bids (or on the Effective Date of the Contract if there were no Bids), except as may be otherwise specifically stated in the Contract Documents. No provision of any such standard, specification, manual, or code, or any instruction of a supplier shall be effective to change the duties or responsibilities of the Owner or Engineer, or any of their Subcontractors, consultants, agents, or employees from those set forth in the Bid Documents. No such provision shall be effective to assign to the Owner or Engineer, or any of their consultants, agents, or employees any duty or authority to supervise or direct the performance of the Contractor's obligations or any duty or authority to undertake responsibility inconsistent with the provisions of the Contract Documents.

The obligations imposed by these specifications are in addition to and are not to be construed in any way as a limitation of any rights available to the Engineer or Owner which are otherwise imposed by any laws or regulations or other provisions within the Contract Documents.

The Contractor shall abide by laws set forth in the Davis-Bacon Act of 1931 which states that all laborers and mechanics employed by recipients, the recipient's contractors, or subcontractors on this project shall be paid wages at rates no less than those prevailing on projects of a character similar in the locality as determined by the Secretary of Labor in accordance with Subchapter IV of Chapter 31 of Title 40 United States Code. Additionally, with respect to the labor standards specified in this section, the Secretary of Labor shall have the authority and functions set forth in Reorganization Plan Number 14 of 1950 (64 Stat. 1267; 5 U.S.C. App.) and The Copeland Act of Title 40 (40 U.S.C. § 3145). Prevailing Wage Determination Schedules, as determined by the United States Department of Labor, are Prevailing Wage Determination Schedules are subject to provided in the Appendix. modification by the United States Department of Labor. The Contractor is responsible for utilizing the most current Prevailing Wage Determination Schedule. These documents can be downloaded from the following link: http://www.wdol.gov/dba.aspx#3. Modifications to Prevailing Wage Determination Schedules shall be effective if received (or posted) no less than 10 days prior to bid opening.

GP-5 PRE-BID CONFERENCE AND SITE VISIT

A Pre-Bid Conference will be held at the location and on the date provided in the Advertisement For Bids. If the Pre-Bid Conference is stated in the Advertisement for Bids to be a MANDATORY Pre-Bid Conference, bids shall be accepted only from those bidders who attend the Pre-Bid Conference in its entirety. Failure to attend a mandatory Pre-Bid Conference in its entirety will result in a null or void Bid.

A site visit may also be held at the Project Site as specified in the Advertisement For Bids or at the Pre-Bid conference. If held, bidders will be required to furnish their own transportation to the Project Site. Representatives of the Owner and Engineer will attend the Pre-Bid conference and site visit, if held, to discuss the Work.

All questions shall be in writing and faxed or emailed to the Coastal Protection and Restoration contact person listed in the Advertisement For Bids after the Pre-Bid Conference and by the due date announced at the Pre-Bid conference. In order to ensure adequate response time, all questions and/or requests for clarification or interpretation of the Bid Documents should be received by the Coastal Protection and Restoration Authority at least seven days prior to the date for receipt of bids. Oral statements will not be binding or legally effective. The Coastal Protection and Restoration Authority will issue addenda in response to all questions arising at the Pre-Bid Conference and site visit to all prospective Bidders on record. All prospective Bidders on record may contact the Coastal Protection and Restoration Authority contact person for any additional information.

GP-6 NOTICE OF AWARD

The Owner, or its designated bidding agent (Division of Administration, Office of Facility Planning and Control), shall provide written notice to the Successful Bidder stating that the Owner will sign and deliver the Contract upon compliance with the conditions enumerated therein and within the time specified.

GP-7 NOTICE TO PROCEED AND CONTRACT TIME

The Contractor shall start the Work and begin the Contract Time on the dates provided in the Notice to Proceed. The Work shall be conducted using sufficient labor, materials, and equipment as necessary to ensure completion within the Contract Time. The Contract Time for completion of the Base Bid for the Work is provided in the Instructions To Bidders, unless an extension is granted to the Contract Time as specified in GP-44. If the Bid contains an Alternate Bid(s), and the Alternate Bid(s) is awarded and included in the Contract, the Contract Time associated with the Alternate Bid(s) will be as provided in the Special Provisions.

GP-8WORK PLAN

The Contractor shall develop a written Work Plan which accounts for all of the construction activities required by the Contract Documents. The Work Plan shall include a list of the individual construction tasks to be completed and the estimated dates for beginning and completing the tasks. It shall also include all other items which are applicable to completing the Work such as, but not limited to, the following:

- a. Typical report form for the Bi-Weekly Progress Meeting;
- b. Typical form for Daily Progress Report;
- c. Hurricane and Severe Storm Plan;
- d. Site-specific Health and Safety Plan;
- e. The delivery method and source(s) of all construction materials (company or producer name, mailing and physical address, phone number, and name of contact person).
- f. The personnel, material, subcontractors, fabricators, suppliers, types of equipment, and equipment staging areas the Contractor proposes to use for construction;
- g. Shop drawings, test results, and sample submittals;
- h. Survey layout and stakeout;
- i. All supplemental items specified in the Special Provisions.

The Work Plan shall be submitted to the Engineer prior to the Pre-Construction Conference by the date provided in the Special Provisions. The Engineer shall review the Work Plan and have the Contractor make any necessary revisions prior to acceptance of the plan. No payment for mobilization will be made until the Work Plan has been accepted by the Engineer.

GP-9 PROGRESS SCHEDULE

The Contractor shall develop a written Progress Schedule which provides for an orderly progression of the Work, submittals, tests, and deliveries in order to complete the Work within the specified Milestones and Contract Time. All of the items listed in the Work Plan shall be integrated into the Progress Schedule. The format of the schedule shall be composed using Microsoft Project®, or any other software deemed acceptable by the Engineer. It shall be updated weekly by the Contractor, at a minimum. The Progress Schedule shall also include, but not be limited to the following:

- a. All of the elements in the Work Plan, including updates;
- b. A work order issued from Louisiana One Call ordering all their subscribers in the project area to mark their utilities;
- c. A telephone log verifying that all property owners and utilities have been contacted. This log should list the time, date, and names of the personnel representing the property owners, utilities, and Contractor;

The following table defines the monthly anticipated adverse weather days that are expected to occur during the Contract Time and will constitute the baseline monthly weather time for evaluations. The schedule is based upon National Oceanic and Atmospheric Administration (NOAA) or similar data for the regional geographic area.

Monthly Anticipated Adverse Weather Calendar Days											
Jan.	Feb.	Mar.	Apr.	May	Jun.	Jul.	Aug.	Sep.	Oct.	Nov.	Dec.
5	5	4	4	4	5	7	7	5	3	3	4

The Progress schedule must reflect these anticipated adverse weather delays on all weather dependent activities. Adverse weather days must prevent Work for fifty percent (50%) or more of the work day and delay work critical to the timely completion of the project. The number of actual adverse weather days shall be calculated chronologically from the first to the last day of each month.

The Progress Schedule shall be submitted to the Engineer prior to the Pre-Construction Conference by the date provided in the Special Provisions. The Engineer shall perform a review and have the Contractor make any necessary revisions prior to acceptance of the schedule. Acceptance will not impose responsibility on the Owner or Engineer for the sequencing, scheduling, or progression of the Work. The Contractor is fully responsible for progression of the Work in order to maintain the compliance with the Progress Schedule.

GP-10 DAILY PROGRESS REPORTS

The Contractor shall record the following daily information on Daily Progress Reports:

- a. Date and signature of the author of the report;
- b. Dollar amount of all bid items that are fabricated, installed, backfilled, pumped, constructed, damaged, replaced, etc. The amount of material shall be expressed in the units stated in the bid:
- c. Field notes of all surveys;
- d. Notes on all inspections;
- e. Details of Health and Safety meetings;
- f. A brief description of any Change Orders, Field Orders, Claims, Clarifications, or Amendments:
- g. Condition of all navigation aides (I.E., warning signs, lighted marker buoys) and any repairs performed on them;
- h. Weather conditions (adverse weather day, wind speed and direction, temperature, wave height, precipitation, etc.);
- i. The amount of time lost to severe weather or personnel injury, etc;
- j. Notes regarding compliance with the Progress Schedule;
- k. Visitor log (Instructions for format will be furnished by the Field Engineer).

The daily progress reports shall be submitted to the Engineer at the Bi-Weekly Progress Meetings specified in GP-13 in both hard copy and digital format (Adobe Acrobat® Format, or approved equal). The typical form for Daily Progress Reports shall be developed by the Contractor and incorporated into the Work Plan.

GP-11 HURRICANE AND SEVERE STORM PLAN

The Contractor shall develop and maintain a written Hurricane and Severe Storm Plan. The Plan shall include, but not be limited to, the following:

- a. What type of actions will be taken before storm strikes at the Project Site. The plan should specify what weather conditions or wave heights will require shutdown of the Work and removal of equipment, personnel, etc.
- b. Notes from continuous monitoring of NOAA marine weather broadcasts and other local commercial weather forecasts.
- c. Equipment list with details on their ability to handle adverse weather and wave conditions.

- d. List of safe harbors or ports and the distance and travel time required to transfer equipment from the Project Site.
- e. Hard copies of any written approvals or operations schedules associated with the use of the safe harbors or ports.
- f. Method of securing equipment at the safe harbors or ports.
- g. List of tug boats and work boats and their respective length, horsepower, etc. which will adequately transfer the equipment to safe harbor or port under adverse weather conditions.
- h. Methods which will be used to secure equipment left onsite during adverse weather conditions.
- i. Evacuation or immediate reaction plans to be taken by personnel for sudden storm occurrences.
- j. Operations procedures which will be used to secure critical dredging equipment such as spuds, swing wires, anchor wires, or tugs during adverse weather conditions.
- k. Communications protocol with local law enforcement and fire and rescue agencies.

The Contractor shall incorporate the Hurricane and Severe Storm Plan into the Work Plan. The Owner and Engineer are not responsible for the adequacy of this plan.

GP-12 HEALTH AND SAFETY PLAN AND INSPECTIONS

The Contractor shall develop and maintain a written Health and Safety Plan which allows the Work to be performed in compliance with all applicable laws, ordinances, rules, and regulations of any government agency having jurisdiction over the safety of personnel or property. This includes maintaining compliance with the Code of Federal Regulations, Title 29, Occupational Safety and Health Administration (OSHA) and all applicable Health and Safety Provisions of the State of Louisiana.

The Contractor shall institute a daily inspection program to assure that the requirements of the Health and Safety Plan are being fulfilled. Inspections shall include the nature of deficiencies observed, corrective action taken or to be taken, location of inspection, date, and signature of the person responsible for its contents. The results of the inspections shall be recorded on Daily Progress Reports and kept at the Project Site during the Work.

The Contractor shall incorporate the Health and Safety Plan into the Work Plan. The Owner and Engineer are not responsible for the adequacy of this plan.

GP-13 PROGRESS MEETINGS AND REPORTS

The Engineer shall schedule meetings to review the progress of the Work, coordinate future efforts, discuss compliance with the Progress Schedule and resolve miscellaneous problems. The Engineer or Resident Project Representative, Contractor, and all Subcontractors actively working at the Project Site shall attend each meeting. Representatives of suppliers, manufacturers, and other Subcontractors may also attend at the discretion of the Contractor. The Contractor shall record the details of each meeting in a Progress Report. The format of this report shall be developed by the Contractor, approved by the Engineer, and included in the Work Plan. The progress meetings and reports shall be scheduled according to the Special Provisions.

GP-14 PRE-CONSTRUCTION CONFERENCE

A Pre-Construction Conference shall be held by the Contractor, Owner, Engineer, local stakeholders, and other appropriate personnel prior to starting construction on the date specified in the Special Provisions. This conference shall serve to establish a mutual understanding of the Work to be performed, the elements of the Progress Schedule and Work Plan, expectations for bi-weekly progress meetings, the Plans and Specifications, processing Applications for Payment, and any other items of concern. If any subcontractors are not present, another pre-construction conference will be required.

GP-15 CONTRACT INTENT

The Bid Documents are complementary; what is called for by one is as binding as if called for by all. Clarifications and interpretations or notifications of minor variations and deviations of the Contract Documents will be issued by Engineer as provided in these Specifications. Any labor, documentation, services, materials, or equipment that may reasonably be inferred from the Bid Documents or from prevailing custom or trade usage as being required to produce the intended result will be provided at no additional cost to the Owner.

GP-16 ENGINEER AND AUTHORITY OF ENGINEER

The Engineer will be the designated representative of the Owner, the initial interpreter of the Contract Documents and the judge over acceptability of all the Work. Claims, disputes, and other matters relating to the acceptability of the Work, performance by the Contractor or the interpretation of the requirements of the Contract Documents must be submitted to the Engineer in writing. Upon written request from the Contractor, the Engineer shall issue written clarifications or interpretations which are consistent with the overall intent of the Contract Documents. Such written clarifications and interpretations will be binding on the Owner and the Contractor. Either the Owner or the Contractor may make a Claim if a written clarification or interpretation justifies an adjustment in the Contract Price or Contract Times.

The Engineer has the authority to suspend the Work in whole or in part due to failure of the Contractor to correct conditions unsafe for workmen or the general public, carry out provisions of the Contract, perform conformance work, or to carry out orders. The Engineer shall submit a written order to the Contractor for work which must be suspended or resumed. Nothing in this provision shall be construed as establishing responsibility on the part of the Engineer for safety which is the responsibility of the Contractor.

The Engineer or Resident Project Representative shall keep a daily record of weather and flood conditions and may suspend the Work as deemed necessary due to periods of unsuitable weather, conditions considered unsuitable for execution of the Work, or for any other condition or reason deemed to be in the public interest.

GP-17 CONFORMITY WITH PLANS AND SPECIFICATIONS

All work and materials involved with the Work shall conform with the lines, grades, cross sections, dimensions, and other requirements shown on the Plans or indicated in these Specifications unless otherwise approved by the Engineer.

GP-18 CLARIFICATIONS AND AMENDMENTS TO CONTRACT DOCUMENTS

The Contract Documents may be clarified or amended by the Engineer to account for additions, deletions, and revisions to the Work after the Effective Date of the Contract. The clarifications and amendments shall be addressed by either a Change Order or a written clarification by the Engineer. The Contractor shall not proceed with the Work until the Change Order or clarification has been issued by the Engineer. The Contractor shall not be liable to the Owner or Engineer for failure to report any such discrepancy unless the Contractor had reasonable knowledge.

The Contractor may request a clarification or amendment for the following:

- a. Any conflict, error, ambiguity, or discrepancy within the Contract Documents; or
- b. Any conflict, error, ambiguity, or discrepancy between the Bid Documents and the provision of any Law or Regulation applicable to the performance of the Bid; or
- c. Any standard, specification, manual, or code (whether or not specifically incorporated by reference in the Bid Documents); or
- d. Instructions by a supplier.

The official form for a written clarification is provided in Appendix A. This form shall be filled out appropriately by the Contractor and submitted to the Engineer. The Engineer shall clarify the issue in writing on either the clarification form, Field Order or a Change Order and submit it to the Contractor.

GP-19 SUBCONTRACTS

The Contractor shall provide the names of all Subcontractors to the Engineer in writing before awarding any Subcontracts. The Contractor shall be responsible for the coordination of the trades and Subcontractors engaged in the Work. The Contractor is fully responsible to the Owner for the acts and omissions of all the Subcontractors. The Owner and Engineer will not settle any differences between the Contractor and Subcontractors or between Subcontractors. The Contractor shall have appropriate provisions in all Subcontracts to bind Subcontractors to the Contractor by the terms of the General Provisions and other Contract Documents, as applicable to the Work of Subcontractors. The provisions should provide the Contractor the same power regarding termination of Subcontracts that the Owner may exercise over the Contractor under any provisions of the Contract Documents.

GP-20 WORKERS, METHODS, AND EQUIPMENT

The Contractor shall provide competent, qualified, and trained personnel to perform the Work. The Contractor shall not employ any person found objectionable by the Engineer. Any person employed by the Contractor or any Subcontractor who, in the opinion of the Engineer, does not perform the Work in a proper, skillful, and orderly manner shall be immediately removed upon receiving a written order by the Engineer. The Engineer may also suspend the Work until the Contractor removes the employee or provides a suitable replacement. Such an employee shall not be re-employed in any portion of the Work without written approval from the Engineer.

The on-site superintendent for the Contractor shall be competent, English-speaking, and qualified to receive orders, supervise, and coordinate all Work for the Contractor and any Subcontractors. The qualifications of the superintendent must be established and approved by the Engineer prior to commencement of the Work. The superintendent shall be furnished by the Contractor regardless of how much Work may be sublet. In the performance of the Work under this Contract, the Contractor shall conduct operations to avoid interference with any other Contractors.

All equipment, products, and material incorporated into the Work shall be as specified, or if not specified, shall be new, of good quality, and protected, assembled, used, connected, applied, cleaned, and conditioned in accordance with the manufacturer's instructions, except as otherwise may be provided in the Bid Documents. All equipment shall be of sufficient size and mechanical condition to meet the requirements of the Work and produce a satisfactory quality of work. Equipment shall not damage adjacent property throughout the performance of the Work. The Plant and Equipment Schedule should be completed by the Contractor.

The Contractor shall be solely responsible for the means, methods, techniques, sequences, and procedures used to complete the Work in conformance with the Contract Documents.

The Contractor shall obtain permission from the Engineer if a method or type of equipment other than specified in the Contract is desired. The request shall be in writing and shall include a full description of the methods, equipment proposed, and reasons for the modification. A proposed item of material or equipment may be considered by the Engineer to be functionally equal to an item specified in the Contract if:

- a. It is at least equal in quality, durability, appearance, strength, and design characteristics:
- b. There is no increase in any cost including capital, installation, or operating to the Owner:
- c. The proposed item will conform substantially, even with deviations, to the detailed requirements of the item named in the Bid Documents.

If, after trial use of the substituted methods or equipment, the Engineer determines that the Work produced does not meet Contract requirements, the Contractor shall discontinue use of the substituted methods or equipment and shall complete the Work with the specified methods and equipment. The Contractor shall remove the deficient Work and replace it with Work of specified quality or take other corrective action as directed. No change will be made in basis of payment for construction items involved or in Contract Time as a result of authorizing a change in methods or equipment.

GP-21 ACCIDENT PREVENTION, INVESTIGATIONS, AND REPORTING

The Contractor shall be responsible to develop and maintain all safeguards and safety precautions necessary to prevent damage, injury, or loss throughout the performance of the Work. All accidents at the Project Site shall be investigated by the immediate supervisor of employee(s) involved and reported to the Engineer or Resident Project Representative within one (1) working day. A complete and accurate written report of the accident including estimated lost time days shall be submitted to the Engineer within four (4) calendar days. A follow-up report shall be submitted to the Engineer if the estimated lost time days differ from the actual lost time days.

GP-22 PRESERVATION AND RESTORATION OF PROPERTY, MONUMENTS, ETC.

The Contractor shall comply with all applicable laws, ordinances, rules, and regulations of any government agency having jurisdiction over the preservation and protection of public and private property. The Contractor shall install and maintain suitable safeguards and safety precautions during the Work as necessary to prevent damage, injury, or loss to property. This responsibility shall remain with the Contractor until the Work has been completed and accepted. Any damage, injury, or loss to property which is caused by the Contractor or Subcontractors shall be repaired or replaced at the expense of the Contractor.

The Contractor shall protect all land monuments, State and United States bench marks, geodetic and geological survey monuments, and property markers from disturbance or damage until an authorized agent has witnessed or otherwise referenced their location. The Contractor shall also provide protection for all public and private property including trees, utilities, pipes, conduits, structures, etc. These items shall not be removed unless directed by the Engineer.

The Contractor shall be responsible to completely repair all damages to public or private property due to any act, omission, neglect, or misconduct in the execution of the Work unless it is due to unforeseeable causes beyond the control of and without the fault or negligence of the Contractor, including but not restricted to acts of God, public enemies, or governmental authorities. The damage must be repaired at the expense of the Contractor before final acceptance of the Work can be granted by the Engineer. If the Contractor fails to repair the damage within forty-eight (48) hours, the Owner may independently proceed with the repairs at the expense of the Contractor by deducting the cost from the Contract. If the Contractor cannot provide for the cost of repairs, the Surety of the Contractor shall be held until all damages, suits, or claims have been settled.

GP-23 PROTECTION OF THE WORK, MATERIALS, AND EQUIPMENT

It shall be the responsibility of the Contractor to protect the Work, materials, and equipment from damages or delays due to inflows, tidal rise, and storm water runoff which may occur at the Project Site. The Owner shall not be held liable or responsible for these types of delays or damages.

GP-24 LAND RIGHTS

The Owner has been granted all of the temporary easements, servitudes, and right-of-way agreements from public and private landowners in order to perform the Work. A land rights memorandum which lists all known responsible contacts and required stipulations is provided in Appendix C. The Contractor is responsible to notify all of the contacts and abide by stipulations listed in that memorandum.

GP-25 UTILITIES

The Owner has been granted all of the temporary easements, servitudes, and right-of-way agreements from known public and private utilities in order to perform the Work. The utilities include, but are not limited to telephone, telegraph, power poles or lines, water or fire hydrants, water or gas mains and pipelines, sewers, conduits, and other accessories or appurtenances of a similar nature which are fixed or controlled by a city, public utility company or corporation.

The Contractor shall conduct the Work in such a manner as to cooperate and minimize inconveniences with utilities. Prior to commencement of the Work, the Contractor is responsible to notify all of the utilities and abide by stipulations required by the utility company(s). The Contractor shall also call Louisiana One Call at 1-800-272-3020 a minimum of 5 working days prior to construction to locate existing utilities at the Project Site.

Any damage to utilities that is caused by the Contractor within the Project Site shall be repaired at the expense of the Contractor. The Owner will not be responsible for any delay or damage incurred by the Contractor due to working around or joining the Work to utilities left in place or for making adjustments.

Any unidentified pipes or structures which may be discovered within the limits of the Project Site shall not be disturbed and shall be reported to the Engineer as soon as possible. Construction or excavation shall not be performed around unidentified utilities without prior approval from the Engineer.

GP-26 PERMITS

Federal and State permits that are required to perform the Work, such as the Department of the Army Permit, Coastal Use Permit, LDEQ Clean Water Permit, LDWF Fill Material License, and LADOTD highway crossing permit have been secured by the Owner. Permit conditions affecting the construction processes have been included in these Specifications. Copies of these permits will be provided to the Contractor at the pre-construction conference. These permits will not relieve the responsibility of the Contractor from obtaining any additional permits which may be needed to complete the Work. Copies of any special permits that are obtained by the Contractor must be submitted to the Owner. The Contractor shall conform to the requirements therein and display copies of the permits in a public setting at the Project Site at all times.

GP-27 PROJECT SITE CLEAN-UP

The Contractor shall keep the Project Site free from accumulations of waste material or trash at all times. All trash and waste materials shall be removed by the Contractor and disposed off-site in an approved waste disposal facility. In addition, all equipment, tools, and non-conforming work shall also be removed prior to the Work being accepted. No materials shall be placed outside of the Project Site.

GP-28 OWNER INSPECTION

The Owner, Resident Project Representative, and Federal Sponsor shall have the right to perform reasonable inspections and testing of the Work at the Project Site. Access shall be granted to the entire Project Site including all materials intended for use in the Work. The Contractor shall allow reasonable time for these inspections and tests to be performed. The inspections shall not relieve the Contractor from any obligation in accordance with the requirements of the Contract.

The Owner shall notify the Contractor prior to all tests, inspections, and approvals of the Work which are to be conducted at the Project Site. The Owner shall also provide the Contractor with the written results of all inspections and tests. Inspections, tests, or Payments made by the Owner shall not constitute acceptance of non-conforming Work of prejudice the Owner's rights under the Contract.

GP-29 DUTIES OF RESIDENT PROJECT REPRESENTATIVE

A Resident Project Representative shall be assigned by the Engineer to the Project Site to observe the Contractor and monitor the progress and manner in which the Work is being performed. The Resident Project Representative will also report to the Engineer and Contractor whenever materials or Work fail to comply with the Contract. The Resident Project Representative is authorized to reject any materials or suspend work which does not comply with the Contract until the issue is resolved by the Engineer.

However, the Resident Project Representative is not authorized to revoke, alter, enlarge, relax, or release any requirements of the Contract, or to approve or accept any portion of the Work, or to issue instructions contrary to the Plans and Specifications. The Resident Project Representative shall not manage or perform duties for the Contractor.

GP-30 CONSTRUCTION STAKES, LINES, AND GRADES

The Engineer shall direct the Contractor to all control points necessary for setting stakes and establishing lines and grades as shown on the Plans. The Contractor shall be responsible for laying out all of the Work. All layouts shall be witnessed and verified by the Engineer or Resident Project Representative prior to beginning the Work. The Contractor shall be responsible for proper execution of the Work according to the layouts after receiving verification from the Engineer.

The Contractor shall be responsible for furnishing and maintaining stakes such that the Work can be verified for acceptance. The Engineer may suspend the Work at any time if it cannot be adequately verified due to the number, quality, or condition of the stakes.

GP-31 CONTRACTOR'S RESPONSIBILITY FOR WORK

The Contractor shall execute all items covered by the Contract, and shall furnish, unless otherwise definitely provided in the Contract, all materials, implements, machinery, equipment, tools, supplies, transportation, and labor necessary to complete the Work. The Contractor shall pay constant attention to the progress of the Work and shall cooperate with the Engineer in every way possible. The Contractor shall maintain a complete copy of the Contract at all times, including the Plans, Specifications, and any authorized modifications.

GP-32 ENVIRONMENTAL PROTECTION

The Contractor shall comply with and abide by all federal, state, and local laws and regulations controlling pollution of the environment, including air, water, and noise. The Contractor shall take precautions to prevent pollution of waters and wetlands with fuels, oils, bituminous materials, chemicals, sewage, or other harmful materials and contaminants, and to prevent pollution of the atmosphere from particulate and gaseous matter, in accordance with all terms and conditions of federal, state, and local air and water pollution control laws and programs and their rules and regulations, including the federal Clean Air Act and the federal Clean Water Act.

The Contractor shall adhere to the provisions which require compliance with all standards, orders, or requirements contained under Section 306 of the Clean Air Act and Section 508 of the Clean Water Act, which prohibit the use under non-exempt Federal contracts, grants, or loans, of facilities included on the Environmental Protection Agency (EPA) list of Violating Facilities.

Construction operations in rivers, streams, lakes, tidal or coastal waters, reservoirs, canals, wetlands, and any other impoundments shall be restricted to areas where it is necessary to accomplish the Work and performed in accordance with any applicable federal, state, and local laws, regulations, permit requirements, and guidelines, and the Contractor shall conduct the Work in a manner that will not cause damaging concentrations of silt or pollution to water.

Contractor shall maintain and operate equipment to minimize noise, dust, and vibration near noise, dust and vibration-sensitive areas such as churches, hospitals, schools, and residential areas, and assure that any activities conducted near such areas are not unduly disruptive. Contractor shall maintain all equipment with properly functioning mufflers.

The Contractor shall be responsible for determining and utilizing any erosion and pollution control features or methods that may be necessary to comply with all federal, state, and local laws and regulations.

GP-33 SANITARY PROVISION

The Contractor shall provide and maintain sanitary accommodations for use by all employees and Subcontractors. Facilities shall comply with the requirements of the Louisiana State Board of Health and Hospitals and other authorities having jurisdiction. Committing public nuisance on the Project Site is prohibited.

GP-34 PAYMENT OF TAXES

The Contractor shall be responsible for all taxes and duties that maybe levied under existing State, Federal, and local laws during the completion of the Work. The Owner will presume that the amount of such taxes is included in the unit prices bid by the Contractor and will not provide additional reimbursement.

GP-35 RADIO AND TELEPHONES

The Contractor shall furnish and maintain radio and telephone equipment throughout the Contract Time which will allow communication between the Contractor and the Engineer or Resident Project Representative.

GP-36 NAVIGATION

All marine vessels shall comply with the following Federal Laws and Regulations:

- a. The International Navigational Rules Act of 1977 (Public Law 95-75, 91 Stat. 308, or 33 U.S.C. 1601-1608); and
- b. The Inland Navigation Rules Act of 1980 (Public Law 96-591, 94 Stat. 3415, 33 U.S.C. 2001-2038).

These rules can be found on the Internet at:

http://www.navcen.uscg.gov/mwv/navrules/navrules.htm. All marine vessels shall display the lights and day shapes required by Part C- Lights and Shapes of the Inland Navigation Rules. The location, type, color, and size of the lights and day shape shall be in accordance with Annex I - Positioning and Technical Details of Lights and Shapes. Any vessel engaged in dredging is considered a "Vessel restricted in her ability to maneuver" and shall display all the lights and shapes required in Rule 27, "Vessel Not Under Control."

GP-37 OBSTRUCTION TO NAVIGATION

The Contractor shall minimize all obstructions to navigation in compliance with pertinent U. S. Coast Guard regulations while conducting the Work. The Contractor shall promptly move any floating equipment or marine vessels which obstruct safe passage of other marine vessels. Upon completion of the Work, the Contractor shall remove all marine vessels and other floating equipment such as temporary ranges, buoys, piles, and other marks or objects that are not permanent features of the Work.

GP-38 MARINE VESSELS AND MARINE ACTIVITIES

All marine vessels operated by the Contractor shall possess a valid United States Coast Guard (USCG) inspection certificate and current American Bureau of Shipping (ABS) Classification. All officers and crew shall possess valid USCG licenses as required by USCG regulations. These certificates, classifications, and licenses shall be posted in a public area on board each vessel.

All marine vessels not subject to USCG certification or ABS Classification shall be inspected annually by a marine surveyor accredited by the National Association of Marine Surveyors (NAMS) or the Society of Accredited Marine Surveyors (SAMS). All inspections shall be documented using an appropriate report format. At a minimum, the inspections shall evaluate the structural integrity of the vessel and comply with the National Fire Protection Association Code No. 302- Pleasure and Commercial Motor Craft. The most recent inspection report shall be posted in a public area on board each vessel.

GP-39 RECORD KEEPING

The Contractor shall maintain orderly records of the Progress Schedule, Daily Progress Reports, Progress Meetings, correspondence, submittals, reproductions of original Contract Documents, Change Orders, Field Orders, certificates, additional drawings issued subsequent to the executed Contract, clarifications and interpretations of the Contract Documents by the Engineer, and other related documents at the Project Site until all of the Work is accepted by the Engineer.

GP-40 CERTIFICATES OF COMPLIANCE

Any certificates required for demonstrating proof of compliance of materials with specification requirements shall be executed in three (3) copies. Each certificate shall be certified by an authorized agent of the supplying company and shall contain the name and address of the Contractor, the project name and location, and the quantity and date of shipment. Copies of laboratory test reports submitted with certificates shall contain the name and address of the testing laboratory and the testing date. The Contractor shall also certify that all materials and test reports conform to the requirements of the Contract. Certification shall not be construed as relieving the Contractor from furnishing satisfactory material if the material is tested and determined to be in nonconformance.

GP-41 SUBMITTALS

The Contractor shall review all Submittals for compliance with the requirements of the Contract prior to delivery to the Engineer. Each Submittal shall contain a signed statement by the Contractor that it complies with the Contract requirements with any exceptions explicitly listed. The Contractor shall comply with these requirements for Submittals from Subcontractors, manufacturers, and suppliers.

All Submittals shall include sufficient data to demonstrate that the requirements of the Contract are met or exceeded. All submittals shall be legible and marked with the project title and clearly identify the item submitted. Each submittal package shall include an itemized list of the items submitted.

All Submittals will be reviewed within fourteen (14) days after being received by the Engineer. The Contractor shall allow the Engineer sufficient time for review, corrections, and resubmission of all Submittals prior to beginning the associated Work. The Contract Time shall not be extended based on incorrect or incomplete Submittals.

GP-42 CLAIMS FOR EXTRA COST

The Contractor is expected to complete the Work according to the Contract Price specified in the Bid Documents. If the Contractor deems additional compensation is due for work, materials, delays or other additional costs/or expenses not covered in the Contract or not ordered as extra work, the Contractor shall give the Engineer written notice thereof within fourteen (14) calendar days after the receipt of such instructions and, in any event, before commencing the procedure. The Contractor shall justify the claim for extra cost by providing supporting data and calculations. The Engineer shall determine whether the Contractor is entitled to be compensated for such extra cost and shall make any required adjustments of the Contract in accordance with GP-43. If no written claim is made within this fourteen (14) calendar-day period, the Contractor will be deemed to have waived any claim for extra cost for such work.

Claim for damages or delays of the Work shall not be made by the Contractor for a relocation of the construction operation or portions thereof to other locations within the geographical scope of the project, when in the opinion of the Engineer, such relocation is necessary for the most effective prosecution of the Work and may be accomplished without undue hardship.

GP-43 ALTERATION OF THE CONTRACT AND COMPENSATION

Using Change Orders, Field Orders, or Written Amendments, the Owner may order extra work or make changes by altering the details of construction, add to or deduct from the Work. The requirements and stipulations of these documents shall be binding on the Owner and Contractor throughout the remainder of the Contract. Any claim for an extension of Contract Time caused thereby shall be adjusted at the time of ordering such change.

The value of any such extra work or change shall be determined in one or more of the following ways and in the following priority:

- a. By application of the unit prices in the Contract to the quantities of the items involved or subsequently agreed upon; or
- b. By mutual acceptance between the Owner and Contractor of a lump sum.

If none of the above methods is agreed upon, the Contractor, provided he is so ordered by the Owner in writing, shall proceed with the Work on a "force account" basis. In such a case, the Contractor shall keep and preserve in such form as the Engineer may direct, a correct itemized account of the direct cost of labor, materials, equipment, together with vouchers bearing written certification by the Contractor. In any case, the Engineer shall certify to the amount, including an allowance of fifteen percent (15%) for jobsite and home office overhead indirect expenses and profit due to the Contractor. Where such change involves a subcontractor, an allowance of fifteen percent (15%) for overhead and profit shall be due the subcontractor and an allowance of ten percent (10%) shall be due the Contractor. Pending final determination of value, payments on account of changes shall be made on the Engineer's estimate and as approved in an executed Change Order.

If the Contractor is prevented from completing the Work according to the Contract Price due to the Owner, the Contractor may be entitled to any reasonable and necessary addition of cost as determined by the Engineer. Neither the Owner nor the Contractor shall be entitled to any damages arising from events or occurrences which are beyond their control, including but not limited to fires, floods, epidemics, abnormal weather conditions, acts of God, acts of war, and other like matters. The provisions of this section exclude recovery for damages caused by the Contractor and compensation for additional professional services by either party.

GP-44 EXTENSION OF CONTRACT TIME

The Contractor is expected to complete the Work within the Contract Time specified in the Bid Documents. A legitimate increase of the Contract time may be requested by the Contractor throughout the course of the Work. This Claim must be submitted to the Engineer in writing within fourteen (14) days of the event which caused the time delay to the Contractor. If an extension of Contract Time involves an increase in Contract Price, both claims shall be submitted together. The Contractor shall justify the increase of the Contract Time in the Claim using supporting data and calculations. The Engineer may deny the claim if there is insufficient information to make a determination. If the Claim is approved, the Engineer shall issue a Change Order within thirty (30) days of the Claim. The Contract Time shall be increased on a basis that is commensurate with the amount of additional or remaining Work. For example, the Contract Time can be increased where the number of actual adverse weather days exceeds the number of days estimated in the Contract.

GP-45 OWNER'S RIGHT TO TERMINATE CONTRACT FOR CAUSE OR CONVENIENCE

45.1 TERMINATION FOR CAUSE

The Owner shall submit a written notice to the Contractor and Surety which justifies placement of the Contractor in default if:

- a. The Work is not begun within the time specified in the Notice to Proceed; or
- b. The Work is performed with insufficient workmen, equipment, or materials to assure prompt completion; or
- c. The Contractor performs unsuitable, neglected or rejected work, refuses to remove materials; or
- d. The Work is discontinued; or
- e. The Work is not completed within the Contract Time or time extension; or
- f. Work is not resumed within a reasonable time after receiving a notice to continue; or
- g. The Contractor becomes insolvent or is declared bankrupt, or commits any act of bankruptcy or insolvency; or
- h. The Contractor allows any final judgment to stand unsatisfied for a period of ten (10) days; or
- i. The Contractor makes an assignment for the benefit of creditors; or
- j. The Work is not performed in an acceptable manner.

If the Contractor or Surety does not remedy all conditions cited in the written notice within ten (10) days after receiving such a notice, the Contractor will be in default and the Owner shall remove the Contractor from the Work. If the Contractor is placed into default, the Owner may obtain the necessary labor, materials, and equipment or enter into a new Contract in order to complete the Work. All costs incurred by the Owner for completing the Work under the new Contract will be deducted from the payment due the Contractor. If the expense exceeds the sum payable under the Contract, the Contractor and Surety shall be liable to pay the Owner the difference.

45.2 TERMINATION FOR CONVENIENCE

Owner may, at any time, terminate this Contract or any portion thereof, for Owner's convenience, upon providing written notice to the Contractor. In such case, Contractor shall be paid for all work completed through the date notice was provided (less payments already received) and reasonable demobilization and restocking charges incurred and reasonable overhead and profit based upon industry standards on the work performed. In no event shall the Contractor be entitled to payment of overhead and profit on work not performed. In the event it is determined that the Contractor was wrongfully terminated for cause, pursuant to Section GP 45.1 above, such termination shall be automatically converted to a termination for convenience under and payment made as provided under this Section.

GP-46 TEMPORARY SUSPENSION OF WORK

The Engineer shall have the authority to temporarily suspend the Work in whole or in part. A Field Order shall be issued to the Contractor for any of the Work that is suspended for periods exceeding one (1) calendar day. The Field Order shall include the specific reasons and details for the suspension. The Contract Time shall not be extended if the Work is suspended due to failure by the Contractor to comply with a Field Order or with the Plans and Specifications. If the Work is suspended in the interest of the Owner, the Contractor shall make due allowances for the lost time.

GP-47 NON-CONFORMING AND UNAUTHORIZED WORK

Work not conforming to the Plans, Specifications, Field Orders, or Change Orders shall not be accepted for payment. Unacceptable or unauthorized work shall be removed and replaced in an acceptable manner at the expense of the Contractor in order to obtain final acceptance of the Work.

If the Contractor should neglect to prosecute the work properly or fail to perform any provision of this Contract, the Owner after seven (7) calendar days written notice to the Contractor, may correct such deficiencies itself or by use of other contractors without prejudice to any other remedy it may have, and may deduct the cost thereof from the payment then or thereafter due to the Contractor.

GP-48 CONTRACTOR'S RIGHT TO TERMINATE CONTRACT

The Contractor may terminate the Contract or Work and recover payment from the Owner for labor and materials if the Work is stopped through no act or fault of the Contractor for more than three (3) months. For example, such an occurrence could be caused by a court order or other public authority. In any case, the Contractor shall submit a written notice to the Engineer at the beginning of the occurrence, and a written Claim to the Owner at the end of the occurrence.

GP-49 BREACH OF CONTRACT

The Owner shall submit a written Claim to the Contractor regarding any breach of the Contract. The Contractor must provide a written response to the Owner regarding the breach of Contract within ten (10) days after the Claim. This response must provide either an admission to the Claim or a detailed denial based on relevant data and calculations. The failure of the Contractor to provide a proper response within ten (10) days shall result in justification of the Claim by default.

GP-50 NO WAIVER OF LEGAL RIGHTS

The Owner shall not be prevented from recovering costs from the Contractor, Surety, or both due to failure of the Contractor to fulfill all of the obligations under the Contract. If a waiver is provided to the Contractor for a breach of Contract by the Owner, it shall not apply to any other breach of Contract. Final acceptance of the Work shall not prevent the Owner from correcting any measurement, estimate, or certificate. The Contractor shall be liable to the Owner without prejudice to the terms of the Contract or any warranty for latent defects, fraud, or gross negligence.

GP-51 LIABILITY FOR DAMAGES AND INJURIES

To the fullest extent permitted by Laws and Regulations, the Contractor shall indemnify and hold harmless the Owner, Engineer, and their officers, employees, representatives, and/or agents from all suits, actions, claims, costs, losses, demands, and judgments (including but not limited to fees and charges of engineers, architects, attorneys, and other professionals and all court or arbitration or other dispute resolution costs) brought because of injuries or damage sustained by an person or property due to the operations of Contractor; due to negligence in safeguarding the Work, or use of unacceptable materials in constructing the Work,; or any negligent act, omission, or misconduct of the Contractor; or claims or amounts recovered under the Workmen's Compensation Act or other law, ordinance, order, or decree; any money due the Contractor as considered necessary by the Owner for such purpose may be retained for use of the State or in case no money is due, the performance and payment bond may be held until such suits, actions, claims for injuries or damages have been settled and suitable evidence to that effect furnished to the Owner; except that money due the Contractor will not be withheld when the Contractor produces satisfactory evidence that adequate Workman's Compensation, Public Liability, and Property Damage Insurance are in effect.

The indemnification obligations of the Contractor shall not extend to the liability of the Owner, Engineer, and their affiliates arising out of the preparation or approval of the Plans, Specifications, maps, opinions, reports, surveys, or Change Orders, or for providing directions or instructions which are the primary cause of the injury or damage.

Should the Owner or Contractor suffer from any injury or damage due to an error, omission, or act of the other party or their legally liable affiliates, a written Claim shall be submitted to the other party within ten (10) days. The Claim shall provide all details regarding the injury or damage, the results of any investigations, and the action to be taken to prevent any reoccurrence.

GP-52 LIABILITY FOR LOSSES BY ACTS OF THE GOVERNMENT

The Owner shall not be liable for any loss or damage suffered by the Contractor arising out of a cessation of Work under this Contract due to any act or order of any local, state, or federal government agency. If this cessation occurs, the Contractor may request an extension of the Contract Time according to the provisions in GP-44 "Extension of Contract Time".

GP-53 SUBSTANTIAL COMPLETION

Upon notice from the Contractor that it believes the project has reached substantial completion, and before final acceptance, the Engineer will make an inspection of the Work. "Substantial Completion" is defined as the date on which the Work is complete in accordance with the Contract Documents in order that the Owner can occupy and use the project for its intended use. The date of Substantial Completion shall be specified in the Notice of Acceptance.

If the Owner or its representative determines the Project is substantially complete, the Owner shall issue a Notice of Acceptance identifying the date the Project reached Substantial Completion and attach a punch list identifying the remaining items that must be completed before final payment. The Owner will then file an official Notice of Acceptance with the Clerk of Court in the Parish where the work is performed and will forward one copy of the recorded acceptance to the Contractor and Engineer. If the inspection discloses any work as being unsatisfactory or incomplete and such work generates a formal punch list, the Engineer will give the Contractor instructions for correction of same, and the Contractor shall immediately comply with such instructions. Upon satisfactory completion of the corrections, when a "Punch List" is generated, the Engineer shall prepare a "Recommendation of Acceptance" incorporating the punch list and submit to the Owner. Upon approval of the Recommendation of Acceptance, the Owner may issue a Notice of Acceptance of the Contract which shall establish the date of Substantial Completion.

Any punch list generated by the Engineer shall be accompanied by a cost estimate to correct the particular items of work the Engineer has developed. The cost estimate shall be developed based on mobilization, labor, material, and equipment costs of correcting each punch list item and shall be retained from monies owed to the Contractor, above and beyond the standard retainage. The Engineer shall retain his working papers used to determine the punch list items cost estimates should the matter be disputed later. The Owner shall not withhold from payment more than the value of the punch list. Punch list items completed shall be paid upon the expiration of the forty-five (45) day lien period. After that payment, none of the remaining funds shall be due the Contractor until all punch list items are completed and are accepted by the Engineer.

If the dollar value of the punch list exceeds the amount of funds, less retainage amount, in the remaining balance of the Contract, the Project shall not be accepted as Substantially Complete. If the funds remaining are less than required to complete the punch list work, the Contractor shall pay the difference. The provisions listed above shall not be subject to waiver.

Warranties required by the Contract Documents shall commence on the date of Substantial Completion of the Work/project as provided in the Notice of Acceptance, unless otherwise agreed to in writing by the Owner and Contractor. In the instance where the Owner has accepted the Work/project as substantially complete and issued a Notice of Acceptance, and the Contractor must remain on the premises to complete the "Punch List" or for whatever reason, the Contractor shall maintain Commercial General Liability insurance, Auto Liability insurance and Worker's Compensation insurance as set forth herein until the expiration of the forty-five (45) day lien period or upon the completion of the work/project, whichever is later. Builder's Risk insurance, if applicable, may be cancelled only with the written permission of the Owner or the Owner's representative at Substantial Completion.

If the punch list is not completed within forty-five (45) days, through no fault of Owner or Engineer, the Owner may, but is not required, to place the Contractor in default. Thereafter, the Owner shall notify the Surety. If the Surety has not completed the punch list within forty-five days of receipt of notification, the Owner may, but is not required to, complete the remaining punch list items. Any costs incurred shall be paid for first out of any remaining Contract funds. If the costs incurred exceed the remaining Contract funds, the Contractor and its Surety shall be liable for such costs.

Upon completion of the punch list, Contractor shall request Final Inspection.

GP-54 FINAL INSPECTION AND ACCEPTANCE

Whenever the work provided for, or contemplated by the contract, have been satisfactorily completed, all punch list items completed and the final cleaning up is performed, the Engineer shall be notified in writing that said work is completed and ready for final inspection. The Engineer shall, unless otherwise provided, make the final inspection within a reasonable length of time after the receipt of such notification.

If all construction provided for in the contract is found completed to the Engineer's satisfaction, that inspection shall constitute the final inspection and the Engineer will make recommendation to the Owner for final acceptance and notify the Contractor in writing of this recommendation of acceptance.

GP-55 AS-BUILT DRAWINGS

The Contractor shall submit all originals and copies of the As-Built Drawings to the Engineer for review and acceptance in accordance with the Special Provisions. The As-Built Drawings shall provide complete data for quantities, dimensions, specified performance and design criteria, and similar items which clearly represent the services, materials, and equipment the Contractor has provided. All revision sheets shall be clearly stamped with the words "As-Built".

GP-56 COMPLETION OF CONTRACT

Notwithstanding any other provision of this Contract and all applicable and necessary time delays under Louisiana law, completion of the Contract requires all of the Work to be complete, inspected by the Engineer, accepted by the Owner as recommended by the Engineer, and after final payment is made. After the Contract is complete, the Contractor will then be released from further obligation except as set forth in the Contract Bond and Contractor's Guarantee.

GP-57 CONTRACTOR'S GUARANTEE

The Contractor is obligated to provide a written guarantee to the Owner that all of the Work conforms to the Contract Documents. The Work shall be guaranteed to survive for a minimum period of 1 year after final acceptance, unless otherwise specified in the Technical Specifications.

- a. The guarantee shall include:
 - A written warranty by the manufacturer for each piece of installed project equipment or apparatus furnished under the Contract.
 - 57.a.2 Any necessary repair of replacement of the warranted equipment during the guarantee period at no cost to the Owner.
 - 57.a.3 Satisfactory operation of installed equipment including, but not limited to, any mechanical and electrical systems furnished and constructed under the Contract during the guarantee period. The Contractor shall repair all equipment which fails due to defective materials or faulty workmanship during the guarantee period. The Contractor shall also be liable for all other ancillary expenses incurred by the Owner due to the failure.
- b. The guarantee shall exclude defects or damage caused by:
 - 57.b.1 Abuse or improper modification, maintenance, or operation by anyone other than the Contractor; or
 - 57.b.2 Wear and tear under normal usage.
- c. This obligation by the Contractor shall be absolute. The following actions will not constitute acceptance of non-conformance Work or release the Contractor from obligation to furnish the Work in accordance with the Contract Documents:
 - 57.c.1 Observations by the Owner or Engineer; or
 - 57.c.2 Recommendations by the Engineer or payment by the Owner; or
 - 57.c.3 Use of the Work by the Owner; or

- 57.c.4 Issuance of a notice of acceptance by the Owner pursuant to the provisions of GP-53, or failure to do so; or
- 57.c.5 Any inspection, test, or approval by others; or
- 57.c.6 Any correction to non-conforming work by the Owner.

GP-58 DISPUTE RESOLUTION

The parties shall use their best efforts to resolve all disputes in an amicable fashion. Prior to filing suit by either party with respect to any claims, or disputes arising between the parties, the disputes shall be submitted first to non-binding mediation. The mediation shall be conducted in accordance with the Construction Industry Mediation Rules of the American Arbitration Association. If the parties cannot agree to a private mediator, then the mediator shall be selected by the American Arbitration Association, upon the filing of a demand for mediation.

If the dispute is not resolved by mediation within 60 days from the request for mediation, then either party may institute legal proceedings. Any litigation involving the Owner and arising under or related to the Contract or the bidding or award thereof shall be instituted exclusively in the 19th Judicial District Court in and for the Parish of East Baton Rouge, State of Louisiana.

GP-59 PAYMENT

The Owner hereby agrees to pay to the Contractor as full compensation for all work performed under the contract, and/or supplemental agreements thereto, the monetary value of the actual quantities in the completed work according to the schedule of unit prices and/or lump sum prices set forth in attached bid proposal and/or duly authorized supplements thereto, and made a part of the Contract.

Partial payments under the Contract shall be made at the request of the Contractor not more than once each month, based upon partial estimates agreed to by the Contractor and Engineer and shall be furnished to the Engineer and approved by the Engineer prior to transmittal to the Owner for approval and payment.

The partial estimates will be approximately stated, and all partial estimates and payments shall be subject to corrections in the estimate rendered following the discovery of any error in any previous estimates.

The payment of the partial estimate shall be taken as verification that the work has been performed and that its quality is satisfactory, however it will in no way serve as a release to the Contractor for the responsibility of any portions thereof. The work and any particulars relating thereto shall be subject to revision and adjustment by the Engineer and/or the Owner at any time prior to final payment, regardless of any previous action taken.

There shall be reserved from the payments provided for the Contract ten percent (10%) for contracts less than \$500,000 or five percent (5%) for contracts of \$500,000 or more, of the estimates submitted, said sum to constitute a trust fund for the protection of and payment to any person or persons, mechanic, subcontractor or materialmen who shall perform any labor upon such contract, or the doing of said work, and all persons who shall supply such person or persons or subcontractors with provisions and supplies for the carrying on of such work, and shall be withheld for a minimum of forty-five (45) calendar days after final acceptance of the completed contract.

After the expiration of the forty-five (45) calendar day period, the reserve in excess of a sum sufficient to discharge the claims of materialmen and laborers who have filed their claims, together with a sum sufficient to defray the cost of such action and to pay attorneys' fees, shall be paid to the Contractor.

The Contractor shall be responsible for obtaining and furnishing a clear lien and privilege certificate to the Owner at the expiration of the retainage period, and prior to payment of any reserve withheld.

GP-60 PAYMENTS WITHHELD

In addition to the percentage provided for in Section GP-58 of these General Provisions and in accordance with any other provision of this Contract, the Owner may withhold such amounts from any payment as may be necessary to protect himself from loss on account of:

- a) Defective work not remedied;
- b) Claims filed or reasonable evidence indicating probable filing of claims;
- c) Failure of the Contractor to make payments properly to subcontractors or for material or labor:
- d) Reasonable evidence that the Work will not be completed within the Contract time and that the unpaid balance would not be adequate to cover damages for the anticipated delay;
- e) A reasonable doubt that the contract can be completed within the time period remaining under the contract:
- f) Damage to another contractor;
- g) Failure to submit required reports; or
- h) Modifications of the contract which necessitate the execution of change orders prior to payment of funds.

Furthermore, nothing contained in this Section shall be deemed to limit the right of the Owner to withhold liquidated damages, as stated in the Instructions to Bidders and as permitted under Section SP-7 of the Special Provisions, from any amounts which may be due and owing the Contractor for work performed under the contract.

GP-61 LIENS

Neither the final payment nor any part of the retained percentage shall come due until the Contractor shall deliver to the Owner a complete release of all liens arising out of this contract, or receipts in full in lieu thereof, and, if required by the Owner, an affidavit that so far as he has knowledge or information, the releases and receipts include all labor and material for which a lien could be filed; but if any subcontractor refuses to furnish a release or receipt in full, the Contractor may furnish a bond satisfactory to the Owner to indemnify the Owner against any lien, construction cost, or attorney's fees.

GP-62 EQUAL EMPLOYMENT OPPORTUNITY

The State of Louisiana is an equal opportunity employer, and looks to its Contractor, subcontractors, vendors and suppliers to take affirmative action to effect this commitment in its operations.

By submitting the bid proposal and executing the Contract, the Contractor agrees to abide by the requirements of the following as applicable: Title VI and VII of the Civil Rights Act of 1964, as amended by the Equal Opportunity Act of 1972, Federal Executive Order 11246, the Federal Rehabilitation Act of 1973, as amended, the Vietnam Era Veterans Readjustment Assistance Act of 1974, Title IX of the Education Amendments of 1972, and the Age Act of 1975, and the Contractor agrees to abide by the requirements of the Americans with Disabilities Act of 1990.

The Contractor agrees not to discriminate in its employment practices, and will render services the Contract, without regard to their race, age, color, religion, sex, national origin, veteran status, political affiliation or disabilities. Any act of discrimination committed by the Contractor, or failure to comply with these statutory obligations when applicable, shall be grounds for termination of the Contract.

GP-63 ANTI-KICKBACK CLAUSE

The Contractor agrees to adhere to the mandate dictated by the Copeland "Anti-Kickback" Act which provides that each contractor or subcontractor shall be prohibited from inducing, by any means, any person employed in the completion of the work, to give up any part of the compensation to which he is otherwise entitled.

GP-64 SUSPENSION/DEBARMENT

Contractor certifies, by signing and submitting any bid, that their company, any subcontractors, or principals are not suspended or debarred by the General Services Administration (GSA) in accordance with the requirements in OMB Circular A-133. A list of parties who have been suspended or debarred can be viewed via the internet at **www.epls.gov.**

Contractor agrees to secure from any contractor(s) and subcontractor(s) for the captioned project, certification that such contractor(s) and subcontractor(s) are not suspended, debarred or declared ineligible from entering into contracts with any department or agency of the Federal Government or of the State of Louisiana, or in receipt of a notice of proposed debarment or suspension.

Contractor shall provide immediate notice to Owner in the event of it or its contractor(s) or any subcontractor(s) being suspended, debarred or declared ineligible by any department or agency of the Federal Government or of the State of Louisiana, or upon receipt of a notice of a proposed debarment or suspension, either prior to or after execution of this Contract.

Upon receipt of notice of suspension, debarment, or declaration that Contractor or its contractor(s) or any subcontractor(s) is/are ineligible to enter into contracts with any department or agency of the Federal Government or of the State of Louisiana, either prior to or after execution of this Contract, Owner reserves the right to review cause for said debarment, suspension, or declaration of ineligibility, and to terminate this Contract pursuant to the terms of GP-45 OWNER'S RIGHT TO TERMINATE CONTRACT FOR CAUSE OR CONVENIENCE, or take such other action it deems appropriate under this Contract.

END OF PART I - GENERAL PROVISIONS

PART II - SPECIAL PROVISIONS

SP-1 Location Of Work

The Work site is located along the western bank of Freshwater Bayou (FWB) Canal in Vermilion Parish, between the FWB Lock and the Gulf Intracoastal Water Way (GIWW). The FWB Canal provides direct access from the GIWW to the Gulf of Mexico through a lock structure. The Project Site is accessible from the public boat launch at Intracoastal City, the GIWW, and thru the FWB lock. See Appendix E for directions to the boat launch at Intracoastal City.

SP-2 Work To Be Done

The Contractor shall provide all labor, materials, and equipment necessary to perform the Work. The Work shall include, but not be limited to, mobilization and demobilization at or to the Project Site, dredging and placement of fill material, construction of earthen containment dikes, installation of temporary dredge slurry pipeline, and installation of marsh settlement plates. The Work shall be performed in accordance with these Specifications and in conformity to lines, grades, and elevations shown on the Plans or as directed by the Engineer. Quantity calculations, layouts, shop drawings, and construction sequencing of these items shall be provided in the Work Plan. The major tasks associated with the Work are described as follows:

2.1 Description of Bid Variations

2.1.1 Base Bid

The Base Bid includes the construction of 9,955-linear feet of earthen containment dike, and the hydraulic dredging of approximately 494,000-cubic yards of marsh fill for the creation of approximately 50-acres of marsh.

2.1.2 Additive Alternate #1

Additive Alternate #1 includes the construction of an additional 329-linear feet of earthen containment and the additional hydraulic dredging of approximately 161,000-cubic yards of marsh fill for the creation of an additional 15-acres of marsh.

2.1.3 Additive Alternate #2

Additive Alternate #2 includes the construction of an additional 1,987-linear feet of earthen containment dike and the additional hydraulic dredging of approximately 268,000-cubic yards of marsh fill for the creation of an additional 31-acres of marsh.

2.2 Surveying

Prior to construction, the survey transects established in the design survey shall be resurveyed for bathymetry and topography. Settlement plates shall be surveyed during installation and throughout construction in the marsh fill areas. Prior to construction, the Contractor shall perform a magnetometer survey on the Freshwater Bayou borrow area, containment dike borrow areas, and any areas to be excavated along the pipeline corridor to verify pipeline or obstruction locations and ensure no unknown pipelines exist within the project area. The magnetometer survey shall be submitted to the Engineer prior to excavation or dredging of material. During construction, marsh fill area surveys for partial payment and quality control shall be performed as deemed necessary by the Contractor and as requested by the Engineer. After construction is complete, the Contractor shall perform an As-Built Survey, which shall be reviewed by the Engineer for acceptance of the Work.

2.3 Dredge Slurry Pipeline

Prior to construction of this project, a rock dike will be constructed along the West Bank of Freshwater Bayou Canal adjacent to the proposed Marsh Creation Site. The Contractor shall provide a proposed layout and method for crossing the rock dike in the Work Plan for approval by the Engineer.

2.4 Containment Dikes

Containment dikes are mandatory and shall be constructed from in-situ soils in order to create full perimeter containment for the fill area. The Contractor may construct internal training dikes as necessary to improve containment or dewatering of the fill containment areas, but at no cost to the Owner. The Contractor shall maintain the integrity of the containment dikes during construction.

2.5 Marsh Creation

Spoil material shall be dredged from the borrow area in Freshwater Bayou Canal and placed in the Marsh Creation Fill Site. The Contractor shall specify the size of the dredge(s) to be used to perform the Work in the Dredge Data Sheet and Work Plan. The material from the borrow area shall be pumped into the fill area as shown on the Plans.

2.6 Settlement Plates

Settlement plates shall be installed in the marsh fill areas as shown on the Plans.

2.7 Use of Equipment

The equipment used for the Work shall be operated within the boundaries of the Project Construction Limits and away from existing vegetated wetlands or any other sensitive areas. The Contractor shall be responsible for returning all disturbed wetlands to pre-existing conditions at no expense to the Owner.

The use of Flotation Channels on this project is prohibited.

SP-3 Bid Items, Contract Dates, And Deliverables

	LOCATION OR	
MILESTONE	RECIPIENT	DATE DUE
Advertisement for Bids	Publications	As Advertised
Mandatory Pre-Bid Conference	Provided in Advertisement	
and Recommended Site Visit	for Bids	Provided in Advertisement for Bids
Questions on Bid Documents	Deliver to CPRA	As Stated in Instructions to Bidders
Effective Date of Contract	Contractor and Owner	As Stated in Contract Between Owner and
		Contractor
Start of Contract Time	Contractor and Owner	As Stated in Notice to Proceed
Work Plan	Submit to Engineer	At Least 14-days Prior to Pre-Construction Conference
Progress Schedule	Submit to Engineer	At Least 14-Days Prior to Starting
		Construction, Monthly Thereafter
Pre-Construction Conference	Contractor and Engineer	As Determined by the Engineer After the
	_	Notice to Proceed is Issued
Pre-Construction Survey	Submit to Engineer	As Determined by the Engineer After the
Drawings		Pre-Construction Conference and Prior to
		Construction
Progress Meetings and Reports	At Project Site	Bi-Weekly or as Determined at the
		Pre-Construction Conference (See GP-13,
		GP-39)
As-Built Drawings	Deliver to Engineer	Prior to Final Inspection as Scheduled by the
		Engineer
End of Contract Time After	At Project Site	Base Bid:
Notice to Proceed		150-Calendar Days
		Additive Alternate No. 1:
		Additional 20-Calendar Days
		Additive Alternate No. 2:
		Additional 30-Calendar Days
Daily Progress Reports	Resident	By Noon Daily
	Project Representative	

SP-4 Deliverables

4.1 Prior to Construction

- 4.1.1 The Contractor shall submit the following documents to the Engineer prior to the Pre-Construction Conference specified in GP-14:
 - 4.1.1.1 Work Plan as specified in GP-8 and SP-6;
 - 4.1.1.2 Progress Schedule as specified in GP-9;
 - 4.1.1.3 Copy of typical Daily Progress Report as specified in GP-10.
 - 4.1.1.4 Hurricane and Severe Storm Plan as specified in GP-11;
 - 4.1.1.5 Health and Safety Plan as specified in GP-12.

- 4.1.2 The Contractor shall provide the following information to the Engineer at the Pre-Construction Conference specified in GP-14:
 - 4.1.2.1 Updates to all plans and schedules based on comments from the Engineer;
 - 4.1.2.2 Potential construction and access corridors (if needed, other than from what is provided) which may be approved on an as needed basis.

4.2 During Construction

The Contractor shall deliver copies of the following documents upon request by the Engineer, or as specified in these provisions:

- 4.2.1 The results of all surveys and calculations as specified in TS-210;
- 4.2.2 Progress Schedule as specified in GP-9;
- 4.2.3 Daily Progress Reports as specified in GP-10;
- 4.2.4 Copies of all inspection reports;
- 4.2.5 All Change Orders, Field Orders, Claims, Clarifications, and Amendments;
- 4.2.6 Results of any materials testing.

4.3 Administrative Records

4.3.1 Notice of Intent to Dredge

At least 30-days prior to commencement of Work on this Contract, the Contractor shall notify the U.S. Coast Guard, Sector New Orleans Command Center, at the address below, of his intended operations to dredge and request that it be published in the Local Notice to Mariners. This notification must be given in sufficient time so that it appears in the Notice to Mariners at least seven (7) days prior to the commencement of this dredging operation. A copy of the Department of the Army Permit and drawings shall be provided to the U.S. Coast Guard. A copy of the notification shall be provided to the Owner and Engineer.

U.S. Coast Guard Sector New Orleans Command Center 201 Hammond Hwy Metairie, LA 70005 Telephone: 504-846-5923

4.3.2 Relocation of Navigational Aids

Temporary removal of any navigation aids located within or near the areas required to be dredged or filled and material stockpile areas shall be coordinated by Contractor with the U.S. Coast Guard prior to removal. The Contractor shall not otherwise remove, change the location of, obstruct, willfully damage, make fast to, or interfere with any aid to navigation. The Contractor shall notify the Eighth U.S. Coast Guard District, New Orleans, Louisiana, in writing, with a copy to the Owner and Engineer, seven (7) days in advance of the time he plans to dredge or Work adjacent to any aids which require relocation to facilitate the Work. The Contractor shall contact the U.S. Coast Guard for information concerning the position to which the aids will be relocated.

4.3.3 Dredging Aids

The Contractor shall obtain approval for all dredging aids, including but not limited to temporary navigation aids, warning signs, buoys, and lights, he requires to conduct the Work specified in this Contract. The Contractor shall obtain a temporary permit from the U.S. Coast Guard for all buoys or dredging aid markers to be placed in the water prior to installation. The permit application shall state the position, color, and dates to be installed and removed for all dredging aid markers and be submitted to the U.S. Coast Guard. Dredging aid markers and lights shall not be colored or placed in a manner that they will obstruct or be confused with navigation aids. Copies of the application and permit shall be submitted to the Owner and Engineer seven (7) days prior to commencement of dredging operations.

4.3.4 Notification of Discovery of Historical or Cultural Sites

If during construction activities the Contractor observes items that may have prehistoric, historical, archeological, or cultural value, the Contractor shall immediately cease all activities that may result in the destruction of these resources and shall prevent his employees from trespassing on, removing, or otherwise damaging such resources. Such observations shall be reported immediately to the Owner and Engineer so that the appropriate authorities may be notified and a determination made as to their significance and what, if any, special dispositions of the finds should be made. The Contractor shall report any observed unauthorized removal or destruction of such resources by any person to the Owner and Engineer so the appropriate State of Louisiana authorities can be notified. The Contractor shall not resume Work at the site in question until State authorities have rendered judgment concerning the artifacts of interest.

4.4 Post Construction

The Contractor shall contact the Engineer by phone, a minimum of five (5) working days prior to the anticipated completion of the Work in order to schedule the final inspection and gain Acceptance by the Engineer. The following documents shall also be submitted to the Engineer:

- 4.4.1 Copies of all delivery slips, which shall include the source of construction materials, date of delivery, exact quantity, and size of materials delivered with each shipment to the Project Site;
- 4.4.2 As-Built Drawings as specified in TS-210.

4.5 Summary of Project Submittals

The following table is a summary of submittals required of the Contractor as part of this section and other sections of these Specifications:

SPECIFICATION	DELIVERABLE	SUBMITTAL
GP-9	Progress/Work Schedule	Prior to Pre-Construction Conference
GP-10	Daily Progress Reports	As Directed By the Engineer
GP-19	Names of All Subcontractors	Prior to Awarding Subcontracts
GP-54	Written Notice of Completion of Work	Upon Completion of Work

SP-5 Contact Information

Prior to Bid opening date, the Contractor shall send all questions and requests for clarification or interpretation of the Bid Documents in writing to the attention of Renee McKee of the Coastal Protection and Restoration Authority. The address and contact information is as follows:

Coastal Protection and Restoration Authority 450 Laurel Street, Suite 1501

Baton Rouge, LA 70801 Attn: Renee McKee

Tel: (225) 342-0811 / Fax: (225) 342-4674

E-Mail: cpra.bidding@la.gov

After execution of the Contract between Owner and Contractor, the successful Contractor shall contact the Engineers concerning bid documentation or questions. The addresses and contact information for the Engineers are listed as follows:

Project Engineer Field Construction Manager

Larry Cramer, PE, PLS Melvin Guidry

148-B Easy Street635 Cajundome Blvd.Lafayette, LA 70506Lafayette, LA 70506Tel: (337) 232-0777Tel: (337) 482-0682Fax: (337) 232-0851Fax: (337) 482-0685

The Owner and Engineer shall deliver all written Claims, Notices, Submittals, Plans, and other documents to the Contractor at the address indicated on the Bid.

SP-6 Work Plan Supplemental

The following items shall be included in the Work Plan in addition to those required by GP-8:

- 6.1 Dredge Data Sheet as specified in SP-9;
- 6.2 Layout and construction schedule for internal training dikes and/or containment dikes;
- 6.3 Layout and schedule for dredge slurry pipes;
- 6.4 Layout and schedule for discharge and dewatering of marsh creation areas.

SP-7 Failure To Complete On Time

For each day the Work remains incomplete beyond the Contract Time, as specified in SP-3, or Extension of Contract Time, as specified in GP-44, the sum of one-thousand four hundred fifty dollars (\$1,450) per calendar day will be deducted from any money due to the Contractor as liquidated damages. The Contractor and Surety shall be liable for any liquidated damages that are in excess of the amount due the Contractor.

SP-8 Transportation

The Contractor shall provide a safe and reasonable means of transportation to and from the marine access structure, staging area, and Project Site for the Engineer and the federal sponsor throughout the Work. The schedule and pickup location shall be arranged by the Engineer and the Contractor prior to mobilization. Upon request, overnight room and board shall be provided to these personnel by the Contractor if adequate facilities are available. The Contractor shall provide a boat for the exclusive use of the Engineer and/or Resident Project Representative to tour the Project Site during the Work. The boat shall have the following features:

- 8.1 An enclosed cabin space;
- 8.2 Capable of maintaining 25 knots (29 mph);
- 8.3 Six (6) passenger capacity;
- 8.4 Coast Guard certified;
- 8.5 Operable marine radio;
- 8.6 All safety equipment required by the Coast Guard for the size and type of that boat;
- 8.7 Draft of two feet (2') or less.

The Contractor shall also provide an airboat for inspecting the Marsh Creation Site. The airboat shall have the following features:

- 8.8 Three (3) passenger capacity;
- 8.9 Coast Guard certified;
- 8.10 Operable marine radio;
- 8.11 All safety equipment required by the Coast Guard for the size and type of boat.

The Contractor shall supply the fuel and maintain the boats. All mechanical malfunctions of the boat shall be repaired within twelve (12) hours. In the event that the Contractor refuses, neglects, or delays compliance with the requirements of this provision, the Owner may obtain and use other necessary boats at the expense of the Contractor. The costs associated with providing the boats shall be included in the lump sum price for Bid Item No. 1, "Mobilization and Demobilization".

SP-9 Dredge Data Sheet

The Contractor shall complete the dredge data sheet in Appendix B for each dredge that is proposed to be used to perform the Work and include it in the Bid. Submittal of a dredge data sheet shall constitute a certification that the described equipment is available to, and under control of, the Contractor. The Dredge Data Sheet is for informational purposes only and will not be used as a basis for Award. The data is pertinent to the evaluation of the proposed dredges and their capability to perform the Work. The bidder may only omit data or information that is considered to be proprietary.

SP-10 Office For Owner

The Contractor shall provide an office for the Engineer and Resident Project Representative at the Project Site if requested by the Engineer. This office shall be for the sole use of the Engineer or Resident Project Representative, suitably sized, and provided with lighting, heat, and air conditioning. The office furnishings shall include a work table, drafting table, stool, and two chairs.

In the event that the Contractor refuses, neglects, or delays compliance with the requirements of this provision, the Owner may obtain and use another necessary office at the expense of the Contractor. The cost for providing and furnishing this office shall be included in the contract lump sum price for Bid Item No. 1, "Mobilization and Demobilization".

SP-11 Oyster Lease Restrictions

There are no known existing oyster leases near or within the boundaries of the Project Site. Therefore, no oyster lease restrictions are provided for performing the Work within the boundaries of the Project Site.

SP-12 Landowner And Pipeline Requirements

The Owner has obtained all temporary easement, servitude, and right-of-way agreements required for construction of the project. The agreements executed with landowners for the Work at the site contain special requirements pertaining to access routes and insurance. A land rights memorandum is included in Appendix C. The Contractor shall abide by the stipulations set forth by the respective landowners (Grantors):

ADJACENT LANDOWNERS / LESSEES				
VERMILION CORPORATION	EXXON MOBIL CORPORATION			
115 Tivoli Street	c/o Peggy Carr			
Abbeville, LA 70510	396 West Greens Road			
Tel: (337) 893-0268	Houston, TX 77067			
Email: bayou@connections-lct.com	Tel: (713) 431-1486			
PIPELINE CONTACTS				
EL PASO / TENNESSEE GAS	UNOCAL / CHEVRON			
c/o Jeff Fawcett	c/o Danny Trahan			
Tel: (337) 738-6124	Tel: (337) 898-3038			
Email: jeff.fawcett@elpaso.com	Cell: (337) 523-4651			
TRANSCO / WILLIAMS	ACADIAN GAS / EPCO			
c/o Kevin Wilkerson	c/o Buddy Pierce			
Tel: (337) 457-3602	Tel: (337) 351-1439			

The Contractor shall add the landowners listed above as additional insured. It is also agreed and understood that the Contractor will at all times indemnify and hold harmless all landowners from and against any and all claims, demands, causes of action, judgments, liabilities, and expense of every nature, including attorney's fees, by reason of personal injury, death (including but not limited to injuries to and death of employees of the landowners and the Contractor's employees) or damage to property, (including environmental) which arises out of, results from, or is in any manner related to, directly or indirectly, any operations or acts hereunder, or to the exercise of your rights hereunder, or to your presence upon or use of the landowners' premises above referred to, or to the use or existence of your facilities on such premises. The indemnity provisions of this paragraph shall not apply if any such injury, death, damage, liability claim, or cause of action is caused by the negligence of the landowners, their employees, agents, or representatives.

The Contractor shall notify all pipeline companies at least seventy-two (72) hours in advance of any construction work. All pipelines located within one hundred fifty feet (150') of the marsh fill area, borrow area, and dredge slurry pipeline corridor shall be probed and their locations marked prior to excavation and installation of the dredge slurry pipeline, for the duration of construction activities. No excavation shall be permitted within fifty feet (50') of any pipeline in the dredge slurry pipeline corridor or the marsh creation areas. No hydraulic dredging shall be permitted within one hundred fifty feet (150') of any existing pipeline in Freshwater Bayou.

SP-13 General Provision Revisions

13.1 GP-4: Laws, Regulations, Standards, Specifications, and Codes:

Omit Paragraph 4.

SP-14 Sequence of Construction

The containment dike along Freshwater Bayou Canal shall be the last containment dike constructed to minimize interference and coordinate work with the "CIAP Freshwater Bayou Bank Stabilization Project", State Project No. TV-11b(EB). The Contractor shall allow the rock dike adjacent to the marsh creation site to be constructed prior to constructing the containment dike along Freshwater Bayou Canal.

SP-15 Insurance and Bonds

The Contractor shall purchase and maintain without interruption for the duration of the contract insurance against claims for injuries to persons or damages to property which may arise from or in connection with the performance of the Work hereunder by the Contractor, its agents, representatives, employees or subcontractors. The duration of the contract shall be from the inception of the contract until the date of final payment.

15.1 MINIMUM SCOPE AND LIMITS OF INSURANCE

15.1.1 Worker's Compensation

Worker's Compensation insurance shall be in compliance with the Worker's Compensation law of the State of Louisiana. Employers Liability is included with a minimum limit of \$500,000 per accident/per disease/per employee. If Work is to be performed over water and involves maritime exposure, applicable LHWCA, Jones Act or other maritime law coverage shall be included and the Employers Liability limit increased to a minimum of \$1,000,000. A.M. Best's insurance company rating requirement may be waived for Worker's compensation coverage only.

15.1.2 Commercial General Liability

Commercial General Liability insurance, including Personal and Advertising Injury Liability and Products and Completed Operations Liability, shall have a minimum limit per occurrence based on the project value. The Insurance Services Office (ISO) Commercial General Liability occurrence coverage form CG 00 01 (current form approved for use in Louisiana), or equivalent, is to be used in the policy. Claimsmade form is unacceptable.

The aggregate loss limit must apply to each project. ISO form CG 25 03 (current form approved for use in Louisiana), or equivalent, shall also be submitted. The State project number, including part number, and project name shall be included on this endorsement.

COMBINED SINGLE LIMIT (CSL) PER OCCURRENCE

The required minimum combined single limit amount of insurance shall be as provided below:

Initial Contract Amount	Minimum Insurance	
Up to \$1,000,000	\$1,000,000	
From \$1,000,001 to \$2,000,000	\$2,000,000	
Over \$2,000,000	\$5,000,000	

15.1.3 Automobile and Watercraft Liability

Automobile Liability Insurance and Watercraft Liability Insurance shall have a minimum combined single limit per occurrence of \$1,000,000. ISO form number CA 00 01 (current form approved for use in Louisiana), or equivalent, is to be used in the policy. This insurance shall include third-party bodily injury and property damage liability for owned, hired and non-owned automobiles and/or watercraft. If any non-licensed motor vehicles and/or watercraft are engaged in operations within the terms of the contract on the site of the work to be performed thereunder, such insurance shall cover the use of any such vehicles.

NOTE: If the Contractor does not own an automobiles and/or watercraft, and such vehicles are utilized in the execution of the contract, then hired and non-owned coverage is acceptable. If an automobiles and/or watercraft are not utilized in the execution of the contract, then automobile and/or watercraft coverage is not required.

15.1.4 Excess Umbrella

Excess Umbrella Insurance may be used to meet the minimum requirements for General Liability, Automobile Liability, and Watercraft Liability only.

15.1.5 Pollution Liability (required when asbestos or other hazardous material abatement is included in the contract)

Pollution Liability insurance, including gradual release as well as sudden and accidental, shall have a minimum limit of not less than \$1,000,000 per claim. A claims-made form will be acceptable. A policy period inception date of no later than the first day of anticipated Work under this contract and an expiration date of no earlier than 30 days after anticipated completion of all Work under the contract shall be provided. There shall be an extended reporting period of at least 24 months, with full reinstatement of limits, from the expiration date of the policy. The policy shall not be cancelled for any reason, except non-payment of premium.

15.1.6 Deductibles and Self-Insured Retentions

Any deductibles or self-insured retentions must be declared to and accepted by the Owner. The Contractor shall be responsible for all deductibles and self-insured retentions.

15.2 OTHER INSURANCE PROVISIONS

- 15.2.1 The policies are to contain, or be endorsed to contain, the following provisions:
 - 15.2.1.1 Worker's Compensation and Employers Liability Coverage
 - 15.2.1.1.1 The insurer shall agree to waive all rights of subrogation against the Owner, its officers, agents, employees and volunteers for losses arising from Work performed by the Contractor for the Owner.

15.2.1.2 General Liability Coverage

- 15.2.1.2.1 The Owner, its officers, agents, employees and volunteers are to be added as additional insureds as respects liability arising out of activities performed by or on behalf of the Contractor; products and completed operations of the Contractor, premises owned, occupied or used by the Contractor. ISO Form CG 20 10 (current form approved for use in Louisiana), or equivalent, is to be used.
- 15.2.1.2.2 The Contractor's insurance shall be primary as respects the Owner, its officers, agents, employees and volunteers. The coverage shall contain no special limitations on the scope of protection afforded to the Owner, its officers, officials, employees or volunteers. Any insurance or self-insurance maintained by the Owner shall be excess and noncontributory of the Contractor's insurance.
- 15.2.1.2.3 The Contractor's insurance shall apply separately to each insured against whom claim is made or suit is brought, except with respect to the policy limits.

15.2.1.3 All Coverages

- 15.2.1.3.1 Coverage shall not be canceled, suspended, or voided by either party (the Contractor or the insurer) or reduced in coverage or in limits except after 30 days written notice has been given to the Owner. Ten-day written notice of cancellation is acceptable for non-payment of premium. Notifications shall comply with the standard cancellation provisions in the Contractor's policy.
- 15.2.1.3.2 Neither the acceptance of the completed Work nor the payment thereof shall release the Contractor from the obligations of the insurance requirements or indemnification agreement.

- 15.2.1.3.3 The insurance companies issuing the policies shall have no recourse against the Owner for payment of premiums or for assessments under any form of the policies.
- 15.2.1.3.4 Any failure of the Contractor to comply with reporting provisions of the policy shall not affect coverage provided to the Owner, its officers, agents, employees and volunteers.

15.2.2 ACCEPTABILITY OF INSURERS

All required insurance shall be provided by a company or companies lawfully authorized to do business in the jurisdiction in which the Project is located. Insurance shall be placed with insurers with an A.M. Best's rating of A-:VI or higher. This rating requirement may be waived for Worker's compensation coverage only. If at any time an insurer issuing any such policy does not meet the minimum A.M. Best rating, the Contractor shall obtain a policy with an insurer that meets the A.M. Best rating and shall submit another certificate of insurance as required in the contract.

15.2.3 VERIFICATION OF COVERAGE

Contractor shall furnish the Owner with Certificates of Insurance reflecting proof of required coverage. The Certificates for each insurance policy are to be signed by a person authorized by that insurer to bind coverage on its behalf. The Certificates are to be received and approved by the Owner before Work commences and upon any contract renewal thereafter. The Certificate Holder must be listed as follows:

State of Louisiana Coastal Protection and Restoration Authority 450 Laurel Street, Suite 1501 Baton Rouge, LA 70801 Attn: Project # ME-25SF

In addition to the Certificates, Contractor shall submit the declarations page and the cancellation provision endorsement for each insurance policy. The Owner reserves the right to request complete certified copies of all required insurance policies at any time. Upon failure of the Contractor to furnish, deliver and maintain such insurance as above provided, this contract, at the election of the Owner, may be suspended, discontinued or terminated. Failure of the Contractor to purchase and/or maintain any required insurance shall not relieve the Contractor from any liability or indemnification under the contract. If the Contractor does not meet the insurance requirements at policy renewal, at the option of the Owner, payment to the Contractor may be withheld until the requirements have been met, OR the Owner may pay the renewal premium and withhold such payment from any monies due the Contractor, OR the contract may be suspended or terminated for cause.

15.2.4 SUBCONTRACTORS

Contractor shall include all subcontractors as insureds under its policies OR shall be responsible for verifying and maintaining the certificates provided by each subcontractor. Subcontractors shall be subject to all of the requirements stated herein. The Owner reserves the right to request copies of subcontractor's certificates at any time.

If Contractor does not verify subcontractors' insurance as described above, Owner has the right to withhold payments to the Contractor until the requirements have been met.

15.2.5 WORKER'S COMPENSATION INDEMNITY

In the event Contractor is not required to provide or elects not to provide Worker's compensation coverage, the parties hereby agree the Contractor, its Owners, agents and employees will have no cause of action against, and will not assert a claim against, the State of Louisiana, its departments, agencies, agents and employees as an employer, whether pursuant to the Louisiana Worker's Compensation Act or otherwise, under any circumstance. The parties also hereby agree that the State of Louisiana, its departments, agencies, agents and employees shall in no circumstance be, or considered as, the employer or statutory employer of Contractor, its Owners, agents and employees. The parties further agree that Contractor is a wholly independent Contractor and is exclusively responsible for its employees, Owners, and agents. Contractor hereby agrees to protect, defend, indemnify and hold the State of Louisiana, its departments, agencies, agents and employees harmless from any such assertion or claim that may arise from the performance of this contract.

15.2.6 INDEMNIFICATION/HOLD HARMLESS AGREEMENT

Contractor agrees to protect, defend, indemnify, save, and hold harmless, the State of Louisiana, all State Departments, Agencies, Boards and Commissions, its officers, agents, servants, employees and volunteers, from and against any and all claims, damages, expenses and liability arising out of injury or death to any person or the damage, loss or destruction of any property which may occur, or in any way grow out of, any act or omission of Contractor, its agents, servants and employees, or any and all costs, expenses and/or attorney fees incurred by Contractor as a result of any claims, demands, suits or causes of action, except those claims, demands, suits or causes of action arising out of the negligence of the State of Louisiana, all State Departments, Agencies, Boards, Commissions, its officers, agents, servants, employees and volunteers. Contractor agrees to investigate, handle, respond to, provide defense for and defend any such claims, demands, suits or causes of action at its sole expense and agrees to bear all other costs and expenses related thereto, even if the claims, demands, suits, or causes of action are groundless, false or fraudulent.

15.3 PERFORMANCE AND PAYMENT BOND

15.3.1 RECORDATION OF CONTRACT AND BOND [38:2241A(2)] The Owner shall record within thirty (30) days the Contract Between Owner and Contractor and Performance and Payment Bond with the Clerk of Court in the Parish in which the Work is to be performed.

SP-16 Increase Or Decrease Of Contract Quantities

Where the quantity of Work with respect to any item is covered by a unit price, such quantities are estimated quantities to be used when comparing bids and the right is reserved by the Owner to increase/decrease such quantities as may be necessary to complete the Work and/or remain within the funding limits. In the event of material underruns/overruns, the unit costs will be used to determine payment to the Contractor as long as the underrun/overrun remains within 25% of the the original contract quantity.

END OF PART II - SPECIAL PROVISIONS

PART III - TECHNICAL SPECIFICATIONS

TS-101 MOBILIZATION AND DEMOBILIZATION

101.1 Description

The Contractor shall provide all labor and equipment costs necessary to move personnel, equipment, supplies and incidentals to and from the Project Site, establish offices, buildings, and other facilities necessary for the Work, obtain bonds, required insurance and any other pre-construction expenses necessary to perform the Work. This section shall exclude the cost of construction materials.

101.2 Arbitrary Mobilization by Contractor

The Owner shall pay for only one mobilization and demobilization effort. Should the Contractor demobilize prior to completing the Work, subsequent remobilization shall be performed at no cost to the Owner.

101.3 Ratio of Mobilization (60%) and Demobilization (40%) Payment

Sixty percent (60%) of the mobilization/demobilization lump sum price will be paid to the Contractor upon complete mobilization to the Project Site. The remaining forty percent (40%) will be paid to the Contractor upon final acceptance of the work and removal of the all equipment and unused materials.

101.4 Justification of Costs

In the event the unit cost does not bear a reasonable relation to the amount of work for mobilization and demobilization in the Contract, the Engineer may require the Contractor to produce cost data to justify the unit cost in the Bid. Failure to justify such cost to the satisfaction of the Engineer will result in payment of actual mobilization costs, as determined by the Engineer at the completion of mobilization, and actual demobilization cost at the completion of the demobilization, and payment of the remainder of this item in the final payment under this contract. The determination of the Engineer is not subject to appeal.

101.5 Measurement and Payment

Payment for mobilization and demobilization shall be paid for at the contract lump sum price for Bid Item No. 101, "Mobilization and Demobilization". Payment shall constitute full compensation for moving personnel, equipment, supplies and incidentals to and from the job site and establishing offices, buildings and other facilities for the work, obtaining bonds, insurance and any other associated expenses.

TS-210 CONSTRUCTION SURVEYS

210.1 Scope

The Contractor shall furnish all of the materials, labor and equipment necessary to perform preconstruction, process and as-built Surveys of the baseline, transects, containment dikes, fill areas and the settlement plates as shown in the Plans. All surveys shall be performed by qualified personnel under the direct supervision and stamped by a professional land surveyor or professional engineer licensed in the State of Louisiana. Survey data shall reference the North American Datum of 1983, Louisiana South Zone, U. S. Survey Feet, and the North American Vertical Datum of 1988 (NAVD 88, 2006.81)(GEOID 03, 2004.65), U. S. Survey Feet. Horizontal and vertical control shall be established by using the monuments specified in Appendix F.

210.2 Pre-Construction Survey

The baseline, transects and benchmarks shown on the plans shall be surveyed after the Pre-Construction Conference and prior to construction. This survey shall be used to verify the alignment of the various project features and make modifications or adjustments as deemed necessary by the Engineer. Drawings of the plan views and cross sections and calculations of the projected quantities of materials shall be developed by the Contractor from this survey. Additionally, a magnetometer survey of the borrow area shall be performed prior to construction.

210.2.1 Temporary Bench Marks (TBM)

TBMs shall be installed at locations necessary to complete all surveys. The Contractor shall also install one TBM within the fill area at any location necessary to perform the survey. Horizontal and vertical coordinates shall be determined for all TBMs installed. The Contractor shall maintain the TBMs for the duration of the Work. In the event that a single TBM is disturbed and/or destroyed, the TBM shall be reinstalled at no cost to the Owner by qualified personnel that are approved by the Engineer. If multiple TBMs are destroyed, the Engineer may require the TBMs to be reinstalled by a professional surveyor licensed in State of Louisiana. The TBMs shall be shown on the plan view drawings.

210.2.2 Baseline

If necessary, an offset to the baseline shall be surveyed and staked at all points of inflection and at intersections with the transects, where possible to traverse over land, as shown in the Plans. The baseline shall be shown on the plan view drawings.

210.2.3 Fill Area Transects

The transects within the fill area shall be surveyed at 200-foot intervals and at each intersection with the fill area boundaries as shown on the Plans. These transects shall be surveyed after the containment dikes have been constructed to account for the containment dike borrow pits. The existing ground elevation, coordinates and identification number for each stake shall be recorded. Individual fill containment cells shall consist of 500' x 500' square areas having four (4) stakes with one (1) in each corner, where possible. Otherwise, each fill containment area shall consist of at least one (1) stake.

The Contractor shall create cross sections and plan views of the existing conditions within the fill area. The cross sections shall be consistent with the cross sections shown in the Plans. The plan views shall show all spot elevations and contours at ± 1.0 ' intervals, as well as the approximate location of all grade stakes.

The projected volumes for the entire fill area and all fill containment cells shall be calculated based on the target elevation. The volumes shall be determined using a method that is approved by the Engineer, such as the average end area or AutoCAD. These volumes shall be placed into a spreadsheet, such as Microsoft Excel or approved equivalent, which will be used to determine partial payment allocations during construction.

210.2.4 Borrow Area Transects

The transects within the borrow areas shall be surveyed as shown on the Plans. The elevation and coordinates for each survey point shall be recorded.

The Contractor shall create cross sections and plan views of the existing conditions within the borrow areas. The cross sections shall be consistent with the cross sections shown in the Plans. The plan views shall show all spot elevations and contours at ± 1.0 ' intervals.

The projected available volume for each borrow area shall also be calculated based on a proposed bottom elevation of -19.0' NAVD88. The volume shall be determined using a method that is approved by the Engineer, such as the average end area or AutoCAD Desktop.

210.2.5 Containment Dike Surveys

The alignment of all containment dikes within the fill area shall be surveyed and staked at 500-foot intervals and at all points of intersection as shown on the Plans. The elevation and coordinates for each stake shall be recorded. These surveys must be performed before the pre-construction surveys can be accepted.

The Contractor shall create cross sections and plan views of the proposed containment dikes within the fill area. The required volume for the dikes within each area shall also be calculated based on the cross section specified in the Plans. The volume shall be determined using a method that is approved by the Engineer, such as the average end area or AutoCAD.

210.2.6 Magnetometer Survey

A magnetometer survey shall be performed throughout the borrow area and along pipelines, where possible. Track lines shall form a grid pattern with a maximum offset of 500-feet apart and shall be oriented north/south and east/west. These track lines shall extend 25-feet beyond the outside edge of the borrow area. All pipelines shall also be probed and appropriately marked throughout construction according to United States Coast Guard Standards. The magnetometer survey shall show all track lines, coordinates, amplitudes, signature types, and signature widths of all hits. The survey shall also show the coordinates, top elevation and ground cover for all pipelines.

210.3 Process Surveys

The containment dikes, settlement plates, fill area, and borrow area shall be surveyed in order for the Contractor to receive partial payment during construction. All of the transects and alignments within the fill area and borrow area shall be surveyed at the same intervals as the Pre-Construction Survey.

210.3.1 Fill Area Surveys

The Engineer may require a waiting period for performing fill area surveys after the lift has been placed within a fill containment cell. Upon approval from the Engineer, the Contractor shall survey all four (4) of the stakes within that cell. The top of fill elevation, coordinates and identification number shall be recorded for each stake and used to create plan views, cross sections and volumes of the cell. The plan views and cross sections shall be consistent with the Pre-Construction Survey. The volume for each fill containment cell shall be determined by averaging the fill elevation of the four stakes and interpolating the volume from the spreadsheet developed during the preconstruction survey.

210.3.1.1 Containment Dike Surveys

After the containment dikes have been constructed around any fill containment cell, the toes and top centerline of the containment dikes shall be surveyed. Containment dikes which are common to adjacent fill containment cells are not required to be resurveyed. The elevation and coordinates shall be recorded and used to create plan views and cross sections of the containment dikes.

210.3.1.2 Settlement Plates

All settlement plates within any containment cell that has achieved the target elevation shall be surveyed. The existing ground elevation, top elevation, coordinates and identification number shall be recorded for each settlement plate and placed on the plan views.

210.3.2 Borrow Area Surveys

As dredging occurs, transects and alignments within the Borrow Area shall be surveyed at the same intervals as the pre-construction survey only for areas that have been dredged. The elevation and coordinates for each survey point shall be recorded and used to create plan views and cross-sections of the borrow areas. These plan views and cross-sections shall be used for partial payment and for comparisons of quantity of material dredged with the quantity of material placed.

210.4 As-Built Survey

Borrow areas, the fill area, and all containment dikes and settlement plates shall be surveyed after construction is completed. All of the transects and alignments within the borrow and fill areas shall be surveyed at the same intervals as the Pre-construction Survey. Final payment will not be received until the As-Built Survey and Work have been accepted by the Engineer.

210.4.1 Borrow Area Surveys

Borrow areas shall be surveyed after all dredging has been completed. The elevation and coordinates for each survey point shall be recorded and used to create plan views and cross sections of the final borrow areas.

210.4.2 Fill Area Surveys

For the fill area, the As-Built Survey shall incorporate the process surveys of the containment cells. It shall include the cross sections, plan views and volumes from the lift from the process surveys. The dates, elevations and volumes for each process survey shall be superimposed onto the corresponding fill containment cells on the plan views.

210.4.3 Containment Dike Surveys

For all of the containment dikes, the As-Built Survey shall incorporate the cross sections and plan views from the process surveys.

210.4.4 Settlement Plates

For all of the settlement plates, the As-Built Survey shall incorporate the data from the process surveys.

210.5 Deliverables

The pre-construction process and as-built surveys shall be stamped by a professional surveyor or professional engineer licensed in the state of Louisiana. The Contractor shall provide the details for the survey layout and stakeout in the Work Plan.

The pre-construction survey drawings and projected material quantities shall be submitted to the Engineer for review and approval by the date provided in SP-3. Three copies shall be provided on 11" x 17" paper and one digital copy provided in AutoCAD or an approved equal.

The process survey drawings and in-place material quantities shall be submitted to the Engineer for review immediately after they are completed in order to receive acceptance and payment. Three copies shall be provided on 11" x 17" paper and one digital copy provided in AutoCAD or an approved equal.

The as-built survey drawings and in-place material quantities shall be submitted to the Engineer by the date provided in SP-3 in order to receive acceptance and final payment. Three copies shall be provided on 11" x 17" paper and one digital copy provided in AutoCAD or an approved equal. The survey shall incorporate all field changes, change orders, and quantities of materials placed. All revisions shall be shown in red and be easily distinguishable from the original design.

Point files of the pre-construction, process and as-built surveys shall be included in the digital copies and shall contain the following information:

```
210.5.1 Point number;
210.5.2 Northing (NAD 83 US. FT.);
210.5.3 Easting (NAD 83 US. FT.);
210.5.4 Elevation (NAVD 88 FT.);
210.5.5 Description.
```

210.6 Measurement and Payment

Payment for Construction Surveys shall be paid for at the contract lump sum price for Bid Item No. 210, "Construction Surveys". Price and payment shall constitute full compensation for furnishing all labor, materials and equipment to perform the Pre-construction, Process and As-Built Surveys specified herein.

TS-230 GRADE STAKES AND FLAGGING

230.1 Scope

The Contractor shall furnish all of the materials, labor and equipment necessary to construct, install, survey, maintain and inspect all grade stakes until the fill area is completed and accepted according to the Plans and these Specifications.

230.2 Materials

Each stake shall be composed of a gauge sign attached to 2" x 4" x 13' (nominal length) untreated timber. The gauge sign shall consist of reflective sheeting applied to a rigid substrate of 4" x 0.120" x 4' fiberglass reinforced thermoset polyester laminate using a pressure sensitive urethane adhesive. The sheeting shall be engineer grade, white in color, and reflective as manufactured by Avery Dennison (T1500), or approved equal. The substrate shall be gray in color, dielectric, non-conductive, acrylic modified, UV stabilized for outdoor weatherability, and possess a tensile strength which exceeds 0.005" aluminum. The gauge sign shall be fastened to each stake using three 2" galvanized #8 wood screws and washers.

The background colors, border lines and elevation numbers on the gauge shall be applied to the sheeting using Avery 7TS ink, or approved equal. Background colors representing tolerance ranges shall be applied to the sheeting using transparent ink. Border lines shall be 1/8" thick applied in black ink. Elevation numbers shall be 2.5" high and placed immediately above each border line in black ink. The following elevations and background colors shall be shown on the gauge sign.

The target elevation for the lift of fill material shall consist of a green background between the elevation ranges and tolerance indicated on the plans. The warning elevations above the target elevation ranges shall consist of a yellow background as indicated on the plans.

The baseline station and transect station numbers shall be placed vertically between the top of the stake and top of the sign using a black permanent marker. The baseline station number shall be preceded by the letter "B" and the transect station numbers shall be preceded by the letter "T".

230.3 Installation

Grade stakes shall be installed along the baseline, where possible on land, and along the transects within the fill area at the same intervals and intersections as specified on the Plans. The stakes shall be embedded at least six feet into the soil. The elevation of the top of each stake and the distance from the top of the stake to the existing ground (tape down distance), the stake identification number, Northing and Easting coordinate in NAD 83 U.S. FT shall be recorded upon completion of installation.

230.4 Inspections

An initial inspection must be performed no more than 30-days prior to placement of fill and be witnessed by the Resident Project Representative. A second inspection must also be performed following lift and must be witnessed by the Resident Project Representative. All inspections shall include measurement of a minimum of 10% of the stakes for tape down distance, plumb, and distance from transect. The stakes' tape down distance nay not vary more than 1- inch from the initial tape down distance. The stakes' plumb angle may not vary by more than 15-degrees from the vertical. The stakes may not be located more than 5-feet out of line with transects. If these stakes are found to be beyond these required tolerances, all stakes in that respective fill area shall be surveyed and reset. The Contractor has the option of relocating damaged stakes by no more than 5-feet from their original locations, provided they are resurveyed.

The Contractor shall provide the Engineer with an electronic file containing the following information:

- Stake identification number (Baseline station number and transect station number);
- Northing Coordinate, NAD 83 U.S. FT.;
- Easting Coordinate, NAD 83 U.S. FT.;
- Elevation of the top of stake, NAVD 88 FT.;
- Tape down distance, Ft/Inches.

230.5 Measurement and Payment

Payment for Grade Stakes will be made at the contract unit price per each for Bid Item No. 230, "Grade Stakes and Flagging". Price and payment shall constitute full compensation for furnishing all labor, materials and equipment for construction, surveying, and maintenance of all required stakes and performing all Work specified within.

TS-330 HYDRAULIC DREDGING AND MARSH FILL

330.1 Scope

The Contractor shall furnish all of the materials, labor and equipment necessary to dredge borrow areas and place the material into the fill area in accordance with these specifications and in conformity to the lines, grades, elevations, and tolerances shown on the Plans. The fill must be dredged, pumped and placed in such a manner to insure that negative impacts caused by the project are minimized.

330.2 Equipment

The dredge equipment used for the Work shall be hydraulic suction dredges only. The use of any other type of dredge is prohibited. The Contractor shall determine and select the most appropriate size of the dredge with the highest priority being the integrity of the containment dikes. Other factors to be considered shall include safety, the environment, depth of draft, etc. The dredge shall be in satisfactory operating condition, capable of efficiently performing the Work as set forth in the Plans and these Specifications shall be subject to inspection by the Engineer or Resident Project Representative at all times. A Dredge Data Sheet which provides a complete description of the dredge (size, horsepower, production rate, draft, etc.) as specified in SP-9 shall be submitted in the Bid and included in the Work Plan.

Earth moving equipment shall be operated within the boundaries of the Project Site and away from existing vegetated wetlands, the bank line, or any other sensitive areas.

330.3 Navigation Depths

It is the responsibility of the Contractor to select equipment that can navigate from a maintained navigation channel to the Project Site without dredging an access channel. The equipment shall remain floating at all times during the Work and transit to the Project Site. Areas containing navigable depths shall not be impaired except as allowed by applicable laws or regulations. The Contractor shall obtain NOAA Nautical Charts and/or other charts to become familiar with the depths in the vicinity of the Project Site.

330.4 Materials

The materials to be dredged may consist of gravel, sand, silt, clay, muck or shell. Boring logs for the borrow areas are provided in Appendix G. Additional materials such as logs, stumps, snags, tires, scrap and other debris which are encountered shall be removed and properly disposed of by the Contractor.

330.5 Borrow Areas

Fill material may be dredged from within borrow areas to the lines, grades, and proposed depth of -19.0' NAVD88.

330.6 Fill Areas

Dredged material shall be deposited within the fill area as shown on the Plans. Placement in any other location is prohibited without prior written approval from the Engineer. Logs, stumps, snags, debris and other obstructions which are encountered will not receive separate payment for removal and disposal.

The fill area shall be constructed using a single lift with the target elevation for the single lift being 4.0' NAVD88. The single lift shall have a vertical elevation tolerance of five tenths of a foot (0.5'). The flow rate and slurry density shall be regulated to insure that the final fill elevation complies with the tolerances and the integrity of the containment dikes are maintained.

The discharge pipe outfall may need to be relocated in order to maintain compliance with the specified tolerances. The Contractor shall take the necessary precautions to avoid damaging the grade stakes while relocating the discharge pipe. Any damaged grade stakes shall be replaced by the Contractor at no additional cost to the Owner. Runoff of material onto adjacent marshes shall be prevented by maintaining a sufficient distance from the discharge pipe outfall to the edge of the existing marsh or containment dikes.

Construction access routes may be created to move labor and equipment to remote areas of the Project Site. These routes shall be limited to a 100-foot corridor that is located adjacent to the dredge discharge pipes. The operation of the land-based equipment shall be limited to within the fill area boundary. All access corridors shall be filled to meet the elevation tolerances by pumping additional material into the area while removing the discharge pipe.

The Contractor shall be responsible for the restoration of any damages caused by unnecessary and/or careless operation during construction. All disturbed wetlands shall be returned to existing conditions at the expense of the Contractor. Any material that is deposited outside the boundaries of the fill area shall be removed at the expense of the Contractor.

330.7 Dewatering

Spill boxes and weirs shall be used for controlled dewatering of the fill containment cells. Water must only be discharged from the fill areas into the additional permitted Marsh Creation Area west of the fill area as shown on the plans or other water bodies or marsh areas with prior approval from the Engineer.

330.8 Weirs

Weirs shall be designed by the Contractor in concurrence with the layout of the fill containment cells. The shop drawings and calculations for the design of the weirs shall be included in the Work Plan.

330.9 Acceptance

The Contractor shall allow time, as designated by the Engineer based on field observations, after the lift is placed for self weight consolidation, dewatering, etc., to occur. The Contractor shall perform a process survey according to TS-210 upon approval from the Engineer. All surveys shall be witnessed by the Engineer or Resident Project Representative. If the fill containment cell has undergone a considerable amount of settlement, or the elevation is out of tolerance, the Engineer may require the Contractor to place additional material prior to acceptance. The Engineer shall review the surveyed cross sections and calculated volumes of the fill containment areas on the Process and As-Built Surveys in order to determine acceptance.

330.10 Measurement and Payment

Payment for placement of the lift within the fill areas shall be paid for at the contract unit price per cubic yard for Bid Item No. 330, "Hydraulic Dredging and Marsh Fill (Cut Volume)" Payment shall constitute full compensation for dredging the borrow areas and placing fill in the designated fill areas and be based on the surveyed cross sections and calculated volumes as specified in TS-210. There will be no payment for over-dredging in excess of the lines, grades, and elevations shown on the plans and stated in these specifications. All costs associated with the dewatering operations and the weirs shall be included in this bid item.

TS-401 CONTAINMENT DIKES

401.1 Scope

The Contractor shall furnish all of the materials, labor and equipment necessary to construct and maintain the containment dikes in accordance with the Specifications and in conformity to the lines, grades, elevations, and tolerances shown on the Plans. The containment dikes shall be maintained by the Contractor until the fill area has been completed and accepted according to the Plans and these Specifications.

401.2 Materials

The material used to construct the containment dikes shall be taken from the in situ soils adjacent to the containment dikes and inside the fill area. Boring logs for the fill area are provided in Appendix G.

401.3 Construction

The Contractor shall construct the containment dikes according to the alignment and cross section shown on the Plans. The containment dikes for each fill containment cell must be constructed and surveyed prior to placement of fill into that cell. The containment dikes shall be maintained until the fill area has been accepted.

401.4 Equipment

Containment dikes shall only be constructed and maintained using a track hoe mounted to marsh buggy.

401.5 Dewatering

Spill boxes and weirs shall be used for controlled dewatering of the fill containment cells. Water must only be discharged from the fill areas into the additional permitted Marsh Creation Area west of the fill area as shown on the plans or other water bodies or marsh areas with prior approval from the Engineer.

401.6 Weirs

Weirs shall be designed by the Contractor in concurrence with the layout of the fill containment cells. The shop drawings and calculations for the design of the weirs shall be included in the Work Plan.

401.7 Access

All containment dikes shall be accessed through open water to the greatest extent possible. Access which requires travel across existing marsh must first be approved by the Engineer. Access through any marsh located outside of the project boundary is prohibited unless approved by the Engineer.

401.8 Measurement and Payment

Payment for this item will be made at the contract price per linear foot for Bid Item No. 401, "Containment Dikes". Price and payment shall constitute full compensation for furnishing all labor, materials and equipment for construction and maintenance of all required containment and performing all work specified herein.

TS-501 MARSH SETTLEMENT PLATES

501.1 Scope

The Contractor shall furnish all of the materials, labor and equipment necessary to construct, install, survey and maintain the settlement plates in accordance with the Plans and these Specifications.

501.2 Materials

Plates shall be fabricated with a 4' x 4' x 1/4" steel plate and a 3" diameter galvanized riser pipe welded to the center of the plate using a 3/16" continuous fillet. The pipe will be 8' in length and the top will be closed with a threaded or welded galvanized cap. After fabrication, the plates shall be hot dipped galvanized.

501.3 Zinc Coating

A zinc coating shall be applied in a manner and thickness quality conforming to ASTM A 123. In any case where the zinc coating becomes damaged, the damaged area shall be re-galvanized with a suitable low-melting zinc base alloy as recommended by the American Hot-Dip Galvanizers Association. One coat of a vinyl wash primer followed by a red top coat shall be applied over the zinc coat. All painting shall conform to the latest edition of the LA DOTD Standard Specification Section 811 and 1008, or approved equivalent.

501.4 Installation

Settlement plates shall be installed within 100 feet of the existing geotechnical borings inside the fill area as shown on the Plans. Leveling of the plate bed shall be accomplished by removing the minimum amount of earth necessary to produce a level foundation and in a manner such that the densities of the plate bed and undisturbed adjacent ground remain the same. Leveling of the plate bed by the addition of any material will not be permitted. The Contractor shall exercise care when placing fill on the settlement plates.

501.5 Maintenance

The Contractor shall maintain all marsh settlement plates until the Work is accepted. Damaged settlement plates shall be repaired or replaced by the Contractor at no expense to the Owner.

501.6 Measurement and Payment

Payment for this item will be made at the contract unit price per each for Bid Item No. 501, "Settlement Plates". Price and payment shall constitute full compensation for furnishing all labor, materials and equipment for construction and maintenance of all required containment and performing all work specified herein. No payment shall be made for settlement plates that are rejected or damaged due to fault or negligence by the Contractor.

APPENDIX A CPRA FORMS

Attachment 1 Interpretation or Clarification By Engineer Form

Surplus Marsh Creation Near Freshwater Bayou (ME-25SF) Project
Interpretation or Clarification by Engineer
Number ()
Date:
Subject:
SUMMARY OF MATTER BY CONTRACTOR
INTERPRETATION OR CLARIFICATION OF MATTER BY ENGINEER

Attachment 2 Change Order Form

CHANGE ORDER NO. X

OWNER:	State of Louisiana, Coastal Protection and Restoration Authority
CONTRACTOR:	
PROJECT:	Surplus Marsh Creation Near Freshwater Bayou Project (ME-25SF)
FILE NO:	
PURCHASE ORDER NO:	
ENGINEER:	CPRA/Sellers & Associates, Inc.

The following changes are hereby proposed to be made to the Contract Documents:

•

Description: See attached summary.

Attachments (list documents supporting change):

• N/A

Change in Contract Price	Change in Contract Time
Original Contract Price	Original Contract Time (calendar days)
Net Increase (Decrease) from previous	Net Increase (Decrease) from previous
Change Orders	Change Orders (days)
	Contract Time prior to this Change Order
Contract Price prior to this Change Order	(calendar days)
	Net Increase (Decrease) of this Change Order
Net Increase (Decrease) of this Change Order	(days)
	Contract Time with this Change Order
Contract Price with this Change Order	(calendar days)

RECOMMENDED:	RECOMMENDED:	ACCEPTED:
By: CPRA Design Engineer	By:CPRA Construction Manager	By:Contractor
Date:	Date:	Date:

Attachment 3 Change Order Summary Form

SURPLUS MARSH CREATION NEAR FRESHWATER BAYOU PROJECT (ME-25SF) FILE NO: XXXX, PURCHASE ORDER NO: XXXX

SUMMARY OF CHANGE ORDER NO. XX

ITEM	DESCRIPTION	UNIT	ORIGINAL	ADJUSTED	UNIT	AMOUNT	AMOUNT
NO.			QUANTITY	QUANTITY	PRICE	OVERRUN	UNDERRUN
Total Amount Overrun \$0.00							
Total Amount Underrun						\$0.00	
Net Increase (Decrease) of this Change Order					\$0.00		

JUSTIFICATION:

APPENDIX B

DREDGE DATA SHEET AND PLANT AND EQUIPMENT SCHEDULE

DREDGE DATA SHEET

DREDGE INFORMATION:

Owned:	Leased:	Leased From:
Dredge name: _		
Minimum width	n of channel in which dred	ge can successfully operate and make a 180 degree turn:
Maximum draft	of dredge:	
Loaded freeboar	rd:	
Minimum depth	n in which the dredge can s	successfully operate:
Depth range to	which dredge will dig:	
Maximum _		Minimum:
Maximum effec	ctive dredge swing, in degr	rees, and reach in feet:
Length of dredg	ge spuds:	
Length and bear	m of dredge hull:	
Length of dredg	ge ladder:	
Inside diameter	of pump discharge:	
Inside diameter	of pump suction inlet:	
Suction lift (Ele	evation of main dredge pur	mp relative to the water surface level):
Diameter of pur	mp impeller eye:	
Outside diamete	er of pump impeller:	
Brake horsepov	wer and corresponding e	engine RPMs (during dredging operations) applied to pump
impeller at rateo	d drive of the prime mover	during dredging operations:
Cutter head type	e and diameter:	
Brake horsepow	ver applied to cutter head o	luring dredging operations:
Pump engine(s)	horsepower and correspon	nding RPM:
Completion date	e of each dredge pump eng	gine re-build:

DREDGE DATA SHEET

	oring equipment on-board the dredge (measuring cy/hr of material
dredged):	
THE DREDGE MAY BE INSPEC	TED AT (list location of equipment):
DREDGE OWNER INFORMATION	ON:
Firm name	
Business address:	
Street	
Parish/County	<u>-</u>
	Zip+4
Telephone ()	Facsimile ()

SURPLUS MARSH CREATION NEAR FRESHWATER BAYOU (ME-25SF) PLANT AND EQUIPMENT SCHEDULE

Type	Capacity	Manufacturer	Age & Condition	Location
UDMENT C	AFFCORY			
Туре	Capacity	Manufacturer	Age & Condition	Location
				Location
				Location
Туре	Capacity		Age & Condition	Location

NOTE: The Plant and Equipment Schedule is for information purposes only. The information submitted is pertinent to the evaluation of the proposed dredges and their capability to perform the Work as required and as agreed to by the Bidder through the submittal of a Proposal. The Bidder may only omit information that he/she considers proprietary. Provide separate table for each category of equipment including dredging, excavating, material handling, pile driving, barges, loading, grading, earthworks, trucking, etc. Specify production rate of equipment. Use separate line for each major item. Use additional pages if necessary.

(CONTRACTOR TO INCLUDE WITH WORK PLAN)

APPENDIX C LANDRIGHTS MEMORANDUM



Memorandum(s) of Agreement

CWPPRA Section 303(e) approval

Right(s) of Entry for Construction

Mineral Operations Agreement(s)

State of Louisiana

BOBBY JINDAL GOVERNOR

MEMORANDUM

February 5, 2013

TO:	Craig Rabalais TV-11B (EB) and ME-25 (SF) Proj	ect Manager
FROM:	V. J. Marretta W CPRA Real Estate/Land Rights Div	ision
RE:	Notice of Landrights Completion Freshwater Bayou Bank Stabilizatio Marsh Creation Near Freshwater Ba Vermilion Parish, Louisiana	5
order to mo	we forward with advertising, selection ing information is being transmitted via	onfirm that all of the necessary landrights have been acquired in of a construction contractor and construction of the projects, this memorandum, or has already been forwarded to you under
X	Servitude Agreement(s) Corps of Engineers Consent Oil/Gas Operator Agreement(s)	X Grants of Particular Use State Land Office Letter of No Objection Assignment of Rights to Federal Sponsor

NOTE: No dredging over any pipeline rights-of-ways can be permitted. Although no dredging will occur within pipeline/utility rights-of-ways, special care and extremely close coordination by the construction contractor with the pipeline/utility companies will be crucial in order to avoid impacting the pipelines/utilities within or near the project area. Due to the limited time available to obtain landrights coverage for same, the contractor(s) will need to acquire any permission for crossings of lines outside of those that may not have been previously found. It is recommended that confirmation in the field, including, but not limited to, use of a magnetometer survey(s) be a requirement of the contractor(s) to ensure that any lines in the area are identified and will not be impacted. The conveyance of sediment, if via pipeline, will need to be floated over pipelines that may potentially be impacted by same. Verification of pipelines, their depths and draft of the equipment to be used will be essential. The assumption resulting from current investigations does not include oil and gas operations that might commence in the future.

Landrights Certification Letter

Pipeline Notice of Construction

Pipeline Letter of Consent

Surface Lease

Land Rights Completion Memo Freshwater Bayou Bank Stabilization Project TV-11B (EB) Marsh Creation Near Freshwater Bayou Project ME-25 (SF) February 5, 2013 2

The construction contractor will also need to contact Louisiana One Call at (800) 272-3020 at least two (2) business days prior to construction.

The agreements secured from all necessary landowners provide the necessary landrights for the projects to be constructed. This information has been sent electronically, which includes landowner contacts, for your reference and use. Please let me know if you have any questions.

VJM

Rudy Simoneaux, CPRA Project Engineer
 Cynthia Wallace, CPRA, Counsel, Real Estate/Landrights Division
 Jim Altman, CPRA Land Manager

TV-11B (EB) & ME-25 (SF)\Correspondence\ Landrights Completion Memo 2-05-2013.doc

TEMPORARY EASEMENT, SERVITUDE AND RIGHT-OF-WAY AGREEMENT

MARSH CREATION NEAR FRESHWATER BAYOU PROJECT ME-25 (SF)

VERMILION PARISH, LOUISIANA

STATE OF LOUISIANA

PARISH OF VERMILION

THIS AGREEMENT, made and entered into this 19th day of December, 2012, by and between: EXXON MOBIL CORPORATION, a New Jersey corporation, with the business address of P. O. Box 4610, Houston, Texas 77210-4610, herein represented by M. Michael McNulty, its Agent and Attorney-in-Fact; and VERMILION CORPORATION, authorized to and doing business in the State of Louisiana, Parish of Vermilion, with the business address of 115 Tivoli Street, Abbeville, Louisiana 70510, hereinafter represented by Porteus Burke, its President, hereinafter collectively called the "GRANTOR" (whether one or more), as owner and surface lessee, respectively, of the below described property; and

The STATE OF LOUISIANA herein represented by and appearing as follows through:

The COASTAL PROTECTION AND RESTORATION AUTHORITY ("CPRA"), as authorized and directed by the policy of the Coastal Protection and Restoration Authority Board, herein represented by and appearing through the Executive Director of CPRA, Jerome Zeringue, domiciled in East Baton Rouge Parish, Louisiana, with offices located at 450 Laurel Street, Suite 1200, Baton Rouge, Louisiana, 70801, and whose mailing address is P.O. Box 44027, Baton Rouge, Louisiana, 70804-4027, appearing pursuant to the provisions of La. R.S. 49:214.1, et seq., as amended by Act 523 of the 2009 Regular Session and as amended by Act 604 of the 2012 Regular Session of the Louisiana Legislature;

The above mentioned hereinafter collectively referred to as "STATE".

WITNESSETH: For and in consideration of the promises and undertakings by STATE to GRANTOR herein, and further for other good and valuable consideration, including the potential benefits to GRANTOR'S property interests resulting from the hereinafter described project, the receipt and adequacy of which are hereby acknowledged, GRANTOR hereby grants unto STATE, its successors, assigns or transferees, the temporary rights-of-way, servitudes and easements (hereinafter called "the Agreement"), together with the right to enter in, on, and over, GRANTOR'S property interests, for integrated coastal protection purposes as defined in La. R.S. 49.214.2(10) as part of the Marsh Creation Near Freshwater Bayou Project ME-25 (SF) (hereinafter called the "Project") located in, on, or over GRANTOR'S property interests. The Project will be publicly funded and shall be located on the following described property interest, including expressly, but not limited to, any interest in lands or water-covered lands which might be owned by GRANTOR (hereinafter called "said Lands"), to-wit:

Lands located in Sections 29, 31 and 32, T16S-R2E; and, in Sections 1, 12 and 13, T17S-R1E; and, in Sections 6, 7 and 18, T17S-R2E, all in Vermilion Parish, Louisiana, as shown on the attached map labeled Exhibit A.

GRANTOR hereby warrants that GRANTOR understands the Project and accepts any and all impacts to said Lands resulting from construction and implementation of the Project.

I. This Agreement grants the rights to enter said Lands (further identified on Exhibit A attached hereto and made a part hereof), to perform construction, operation, modification, monitoring, and maintenance and such other activities described on Exhibit B (attached hereto and made a part hereof), necessary to complete the Project.

- II. STATE agrees to give reasonable notice to GRANTOR prior to initiation of access to the said Lands for the purpose of implementing, constructing, operating, modifying, monitoring and maintaining the Project.
- III. To the extent permitted by Louisiana law, STATE shall indemnify and hold harmless GRANTOR against and from all costs, expenses, claims, demands, penalties, suits, fines, and actions of any kind and nature arising from the Project and caused by the actions and fault of STATE or its agents, employees, contractors, successors, assigns and transferees, including any court costs and reasonable and actual litigation expenses and attorneys' fees. However, nothing herein shall be construed as indemnifying or holding GRANTOR or any third person not a party hereto harmless against its own fault or negligence or that of its agents, employees, contractors, successors, assigns and transferees. Should work on said Lands be performed via contract, STATE shall ensure that the contractor lists GRANTOR as an additional insured on any policies carried by the contractor, including completed operations coverage. The STATE acknowledges, declares and stipulates that GRANTOR has provided this Agreement at no cost to the STATE under the provisions of La. R.S. 49:214.6.10 C, as amended by 2010 Acts No. 734. This clause shall survive the term of this Agreement.
- IV. STATE shall be responsible for repair in like manner of any fences, bridges, roads, and other similar facilities and appurtenances located on said Lands which may be damaged or destroyed by STATE, or its designees while on said Lands, but such repair shall be to that condition which existed immediately prior to STATE's activities. STATE shall remove or dispose of all debris associated with construction, operation and maintenance of the Project.
- V. STATE acknowledges that La. R.S. 49:214.5.5 provides that no rights whatsoever shall be created in the public, whether such rights be in the nature of ownership, servitude or use, with respect to any private lands or waters utilized, enhanced, created, or otherwise affected by activities of any governmental agency, local, state, or federal, or any person contracting with same for the performance of any activities, funded in whole or in part, by expenditures from the Coastal Protection and Restoration Fund or expenditures of federal funds. The STATE further agrees that in the event legal proceedings are instituted by any person seeking recognition of a right of ownership, servitude, or use in or over private property solely on the basis of the expenditure of funds from the Coastal Protection and Restoration Fund or expenditure of federal funds, that the STATE shall indemnify and hold harmless the owner of such property for any costs, expense, or loss related to such proceeding, including court costs and attorney fees. To the extent permitted by La. R.S. 49:214.5.5, the servitude and right-of-way rights granted herein shall be considered real rights and covenants running with the land.
- VI. It is understood GRANTOR shall retain the limits of its title and all property rights (subject to the rights of STATE herein) in and to said Lands, and all minerals in, on and under said Lands are not affected in any way hereby. However, no structures and/or appurtenances constructed hereunder pursuant to the Project on said Lands shall be adjusted, removed and/or interfered with by GRANTOR, or anyone holding rights by, through or under GRANTOR.
- VII. Subject to the above, in its exercise of the rights herein granted, STATE agrees not to unreasonably interfere with (a) oil and gas operations, (b) agricultural operations, (c) hunting, trapping and alligator egg operations, and (d) fishing, crabbing, or shrimping, now occurring, or authorized to occur, on said Lands. STATE specifically acknowledges the continuing right of GRANTOR, its heirs, successors, assigns, transferees or lessees, to use, occupy and enjoy all of said Lands, for all purposes, in such manner at such times as they, or any of them, shall desire to use same, including, but without limitation, for the purpose of conducting oil, gas or other mineral operations on any of said Lands, for the exploration, discovery, production, storage, transportation and disposition of oil, gas, sulphur or other minerals, under oil, gas and mineral leases or otherwise, and for the purpose of farming, grazing, hunting and trapping fur-bearing animals, alligator egg operations, fishing, crabbing, or shrimping thereon, provided, however, that such use, occupation, and enjoyment shall not unreasonably interfere with the lawful activities of STATE pursuant to this Agreement.

WITNESSES.

VIII. GRANTOR does not warrant title. GRANTOR specifically does not warrant or represent the correctness of any survey, or any of the plats attached hereto which purport to show the location of said Lands. If at any time any questions or litigation should arise as to the ownership of any part of the property covered hereby, or as to any boundary or limit of any part of the separate and various Lands covered by this Agreement, this Agreement shall not be construed to be, or permitted to serve as, evidence or as a basis of waiver of any legal rights against any party hereto, or prevent any party hereto from establishing its ownership, or having the boundaries or limits of its property determined, in any lawful manner, anything herein contained to the contrary notwithstanding.

- IX. STATE may assign or transfer, in whole or in part, any or all of its rights hereunder, but only to the extent necessary to implement the purposes of the Project on the said Lands.
- X. This Agreement shall become effective upon the date of the signature of STATE, and shall remain in effect for a term of twenty-five (25) years, unless sooner released by STATE.
- XI. This Agreement shall be binding upon, and inure to the benefit of, the parties hereto, their heirs, successors in interest, transferees and assigns.
- XII. This Agreement may be executed in any number of counterparts, each of which shall constitute an original document which shall be binding upon any of the parties executing same. To facilitate recordation of this agreement, the parties hereto agree that individual signature and acknowledgment pages from the various counterparts may be merged and combined with signature and acknowledgment pages from other counterparts.

XIII. This Agreement does not confer or waive any rights except as provided herein.

IN WITNESS WHEREOF, GRANTOR has executed this Agreement in the presence of the undersigned witnesses on the date below:

CD ANTOD

Print:	Date: /2-/9-/Z
Propy L Com	Title: Agent and Attorney-in-Fact
Print: Lawren Wymes	M. MICHAEL MCNULTY
S. ynes	By: TH. Which It The Sty
	EXXON MOBIL CORPORATION
WIINESSES:	GRANIOR:

W.	ľ	N	ES	S	ES	:
VV.	u	IN.	LO	S	LO	

" " 1" I

GRANTOR:

VERMILION CORPORATION

Print: Shirley S. Moore

Luida Landry Hamas

Print: Linda Landry Thomas

PORTEUS BURKE

itle: President

Date: December 20, 2012

The remainder of this page left intentionally blank.

IN WITNESS WHEREOF, STATE has executed this Agreement in the presence of the undersigned witnesses on the date below:

WITNESSES.

4.2

Print: (111

Print.

COASTAL PROTECTION AND RESTORATION AUTHORITY

JEROME ZERINGUE

Title: Executive Director

Date: January 18, 2013

The remainder of this page left intentionally blank.

CORPORATE ACKNOWLEDGMENT

STATE OF TEXAS

COUNTY OF HARRIS

BEFORE ME, the undersigned authority, duly commissioned and qualified in and for said County and State aforesaid, on this day of commissioned and qualified in and for said County and State aforesaid, on this day of commissioned and qualified in and for said County and State aforesaid, on this day of commissioned and appeared M. Michael McNulty, to me known, who, being by me duly sworn, declared and acknowledged to me, Notary, that he is the Agent and Attorney-in-Fact of the EXXON MOBIL CORPORATION, that as such duly authorized officer, by and with authority of the Board of Directors of said corporation, he signed, and executed the foregoing instrument, as the free and voluntary act and deed of said corporation, for and on behalf of said corporation, and for the object and purposes therein set forth.

Print: Marisa W. Dolar NOTARY PUBLIC

Notary or Bar #12558001-DMy commission expires: $0^2/10/2014$ (SEAL)



STATE OF LOUISIANA

PARISH OF VERMILION

Print: Mary K. Cestia

Notary or Bar # 01479
My commission expires: Lipon Death

77

Exxon Mobil-Vermilion Corp Servitude Marsh Creation Near Freshwater Bayou Project ME-25 (SF)	Page 7
WITNESS ACKNOW	WLEDGMENT
STATE OF	
PARISH/COUNTY OF	
BEFORE ME, the undersigned Notary, duly coparish/County and State aforesaid, on this	ommissioned and qualified in and for said day of
the foregoing instrument and that the same was sign who signed and executed the foregoing instrument	as his free and voluntary set and deed in the
presence of and in	the presence of the other subscribing witness
or witnesses.	the presence of the other subscribing witness
or malesses.	SUBSCRIBING WITNESS Print:
X	
SWORN TO AND SUBSCRIBED before me	Print:NOTARY PUBLIC
Notary Number:	

ACKNOWLEDGMENT

COTA	TIT	OF	TA	TTTC	TANTA	
SIA	LIE	OF	LO	UIS	IANA	۱

PARISH OF EAST BATON ROUGE	
BEFORE ME, the undersigned authority, do Parish and State aforesaid, on this \(\sum_{\infty} \) day of appeared Jerome Zeringue , me known, who of the Coastal Protection and Restoration Authority foregoing instrument on behalf of said State pursuant to the authority granted to him by sai instrument to be the free act and deed of said State	declared that he is the Executive Director, of ority, State of Louisiana, that he executed the Agency and that the instrument was signed d State Agency and that he acknowledged the
Notary or Bar #	Print Name: Cynthia M. Wallace Notary Public, LSBA# 19359 My commission for the second sec
My commission expires: with life (SEAL)	My commission is for life

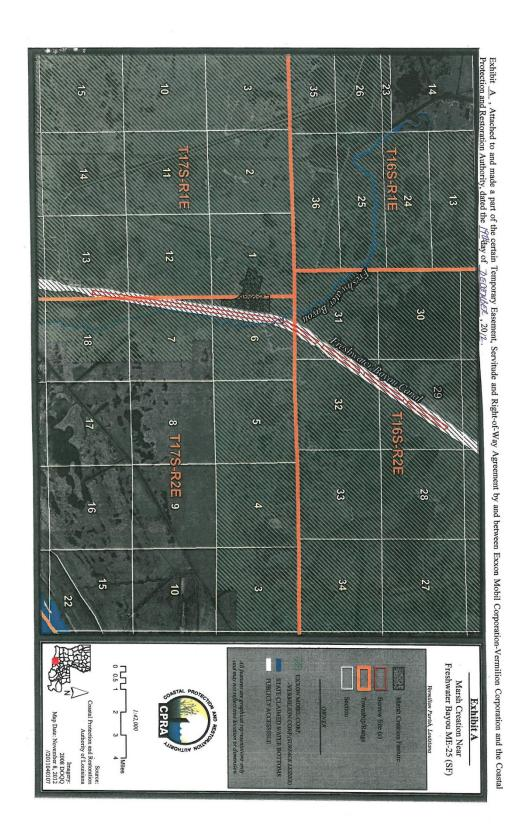


Exhibit B

For Marsh Creation Near Freshwater Bayou Project ME-25 (SF)

Exhibit B., Attached to and made a part of the certain Temporary Easement, Servitude and Right-of-Way Agreement by and between Exxon Mobil Corporation-Vermilion Corporation and the Coastal Protection and Restoration Authority, dated the 19 day of December, 20 /z.

Project Activities and Features

- a. The right to dredge sediment (including the necessary excavation and/or filling) and to deposit said dredged sediment and/or fill material, over and across the Freshwater Bayou Canal bankline by either natural or mechanical means, including the right to alter water contours and undertake management practices to enhance or extend the beneficial use of dredged or sediment deposition for wetland creation, restoration and enhancement at the designated site shown on Exhibit A;
- The right to convey dredged sediment (via dredge pipe) from Freshwater Bayou Canal into the Marsh Creation site shown on Exhibit A;
- The right to construct (including the necessary excavation and/or filling) and/or repair earthen containment;
- The right to construct, locate, maintain and service required monitoring devices and equipment on said Lands and on other lands as may be owned by GRANTOR;
- The right to post signs or notices on or near appropriate project features on said Lands, as may be deemed necessary by STATE;
- f. The right to alter or remove features and/or appurtenances constructed on said Lands by STATE pursuant to the Project;
- g. The right to enter said Lands for the purpose(s) of conducting surveys, inspections and investigations required by STATE to evaluate the effectiveness of project features in repairing/improving wetland and/or restored land quantity and quality on said Lands;
- h. The right to enter and traverse said Lands to access project features located on adjacent Lands; and
- i. The right to make modifications to the above, but only insofar as changes pertain to materials for project features and minor changes to project feature locations, as may be deemed necessary by STATE to fully and properly implement and repair the Project.

Marsh Creation Near Freshwater Bayou Project ME-25 (SF) Exxon Mobil-Vermilion Corp. Servitude (Exhibit B) Page 1

Additional Terms and Conditions

- Notwithstanding anything to the contrary in Article VI. of this Agreement, GRANTOR shall further have and expressly reserves unto itself, its heirs, successors, assigns, transferees or lessees, the right to alter the marsh creation feature and/or levees, bulkheads, dams or other similar features that may be placed across any canal or other waterway on the Lands (collectively, "features"), subject to the following conditions:
 - a. The only allowable purpose of such alteration is for necessary access for the exploration and production of oil and/or gas which is not otherwise available;
 - b. GRANTOR where practicable, shall provide STATE with sixty (60) days advance written notice of its intent to alter said features, except where emergency conditions require a rapid response, in which event GRANTOR shall provide written notice to STATE within forty-eight (48) hours after a decision is made to take emergency action. For non-emergency activities, GRANTOR agrees to consider and use alternate locations, if determined in good faith to be technically and economically feasible in the sole opinion of Exxon Mobil Corporation in consultation with STATE, to avoid alteration of said features:
 - c. For said features, the alteration shall consist of the removal of the features to establish a canal not to exceed eighty (80) feet wide. Dredged earthen material and/or sediment is to be used so as to establish and maintain a continuous spoil bank around the canal, as shown on Exhibit C;
 - d. Within three (3) months after production has ceased, or within three (3) months after a well is determined to be a dry hole, GRANTOR shall:
 - establish an earthen, rock plug or other suitable canal closure approved by the STATE across the canal as shown on Exhibit D in accordance with specifications (including gradation of rock, foundation support, e.g. geotextile, and dimensions) to be provided by the STATE; or
 - establish a concrete sheet pile wall or other suitable closure approved by the STATE across the canal in accordance with specifications to be provided by the STATE; and
 - Any such alteration, including subsequent restorations, or rebuilding of features, shall be implemented at no cost to STATE.
- 2. Notwithstanding anything to the contrary in Exhibit B of this Agreement, the rights granted shall be subject to the prior right of approval by GRANTOR so as to avoid interference with GRANTOR's use and assure adherence to the Project and to the intent of this Agreement. Any changes or deviation in the Project shall be reviewed and approved by GRANTOR, which such approval shall not be unreasonably delayed or refused.
- Notwithstanding anything to the contrary in Article I. of this Agreement, GRANTOR
 reserves all rights and privileges in the Lands as may presently exist without abridging
 the rights and privileges herein acquired by STATE.
- Notwithstanding anything to the contrary in Article IV. of this Agreement, STATE will
 be responsible for repair of existing levees and ditches that may be impacted by the
 STATE's construction of the Project.

Marsh Creation Near Freshwater Bayou Project ME-25 (SF) Exxon Mobil-Vermilion Corp. Servitude (Exhibit B) Page 2

- 5. Notwithstanding anything to the contrary in Article VIII. of this Agreement, this servitude is made without any warranty or representation as to title, peaceable possession or fitness of the Lands for any intended purpose or otherwise. STATE acknowledges that it has been given the opportunity to inspect said Lands and accepts the condition of same for all purposes.
- 6. Notwithstanding anything to the contrary in Article X. of this Agreement, it is provided that if STATE should fail to commence work or improvements on said Lands to implement the Project within five (5) years of STATE's execution hereof, this servitude shall automatically terminate and STATE shall have no further rights hereunder. STATE may terminate the Project due to lack of funding or otherwise, and thereby terminate implementation and/or repair of said Project. This servitude shall expire in the event STATE terminates the Project effective on the date of Project termination.
- Notwithstanding anything to the contrary in Article X. of this Agreement, STATE further agrees to maintain said Project in good repair and fit for the uses contemplated herein, although at the termination of this Agreement, it is understood and agreed that STATE may leave any features built under the terms of this Agreement in place, but that GRANTOR does not assume any obligation to maintain said features. STATE shall retain said obligation.
- This Temporary Easement, Servitude and Right-of-Way Agreement is subject to the provisions contained in CUP 20100240, attached hereto as Exhibit E.

Marsh Creation Near Freshwater Bayou Project ME-25 (SF) Exxon Mobil-Vermilion Corp. Servitude (Exhibit B) Page 3

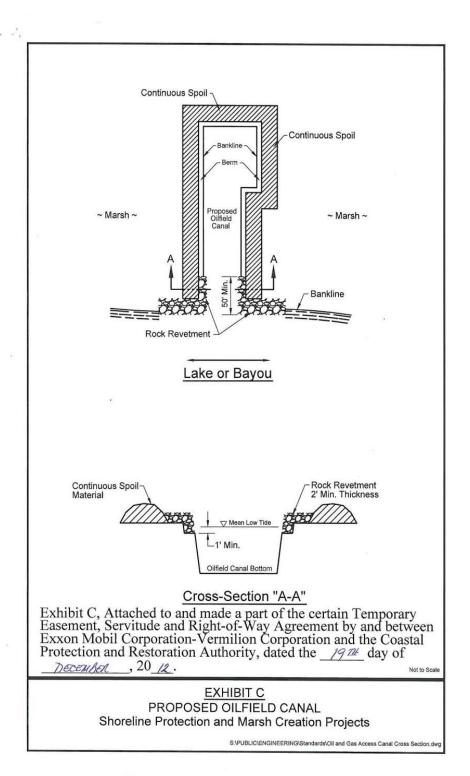
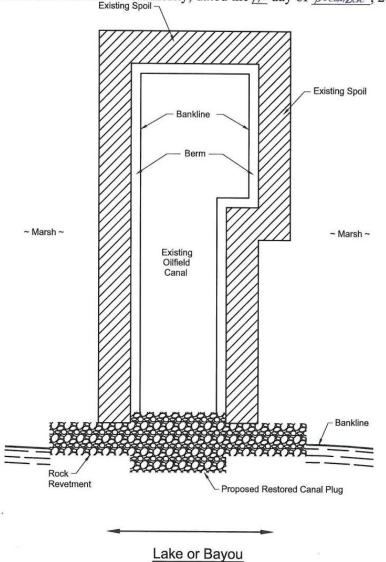


Exhibit D, Attached to and made a part of the certain Temporary Easement, Servitude and Right-of-Way Agreement by and between Exxon Mobil Corporation-Vermilion Corporation and the Coastal Protection and Restoration Authority, dated the 1900 day of December , 20/2.



Not to Scale

EXHIBIT D PROPOSED RESTORED CANAL PLUG Shoreline Protection and Marsh Creation Projects

S:\PUBLIC\ENGINEERING\Standards\Oil and Gas Access Canal Plug.dwg

Exhibit E, Attached to and made a part of the certain Temporary Easement, Servitude and Right-of-Way Agreement by and between Exxon Mobil Corporation-Vermilion Corporation and the Coastal Protection and Restoration Authority, dated the 1974day of DECEMBER



DEPARTMENT OF NATURAL RESOURCES OFFICE OF COASTAL MANAGEMENT

P.O. BOX 44487 BATON ROUGE, LOUISIANA 70804-4487 (225)342-7591 1-800-267-4019

COASTAL USE PERMIT/CONSISTENCY DETERMINATION

C.U.P. No.:

P20100240

C.O.E. No.:

MVN-2010-00547-WOO

NAME:

VERMILION PARISH POLICE JURY

c/o OFFICE OF COASTAL PROTECTION AND RESTORATION P.O. BOX 44027

BATON ROUGE, LA 70804

Attn: Kristi Cantu

LOCATION:

Vermilion Parish, LA

Vermillon Pansh, La
The North project site is approx. 12 mile easterly of White Lake, and the South project site is approx. 10
miles southeasterly of White Lake. The North site baseline reference begins at Lat 29° 45' 20.5"N, Long
92° 12' 08.8"W, and ends at Lat 29° 46' 17.1"N, Long 92° 10' 35.7"W. The dredging of the canal in the
South site begins at Lat 29° 33' 16.3"N, Long 92° 18' 16.3"W, and ends at Lat 29° 37' 05.8"N, Long 92° 16'
35.5"W; the marsh creation site is centered at Lat 29° 35' 06"N, Long 92° 18' 08"W.

DESCRIPTION:

CIAP Freshwater Bayou Bank Stabilization (TV-11b)(EB) and Surplus Marsh Creation Near Freshwater Bayou (ME-25SF). Proposed construction of a foreshore rock dikes to stabilize the banklines along two areas of Freshwater Bayou Canal. This project has two areas: a North project site and a South project site. The North project site consists of 16,265 linear feet of rock dike construction, and the dredging of an optional flotation channel to accommodate the rip rap barge. The South project site consists of 19,645 linear feet of rock dike construction, the parallel and adjacent dredging of approx. 25,372 linear feet of Freshwater Bayou Canal to place material in a marsh creation site (approx. 115 acres), and the dredging of an optional flotation channel to accommodate the rip rap barge. Approx. 1,394,200 cubic yards of material will be excavated by dredging operations and the marsh creation containment dike. Approx. 203,670 cubic yards of rip rap will be used to construct the rock dike for bankline stabilization.

In accordance with the rules and regulations of the Louisiana Coastal Resources Program and Louisiana R.S. 49, Sections 214.21 to 214.41, the State and Local Coastal Resources Management Act of 1978, as amended, the permittee agrees to:

- Carry out, perform, and/or operate the use in accordance with the permit conditions, plans and specifications approved by the Department of Natural Resources
- Comply with any permit conditions imposed by the Department of Natural Resources.
- Adjust, after or remove any structure or other physical evidence of the permitted use if, in the opinion of the Department of Natural Resources, it proves to be beyond the scope of the use as approved or is abandoned. 4. Provide, if required by the Department of Natural Resources, an acceptable surety bond in an appropriate amount to ensure

adjustment, alteration, or removal should the Department of Natural Resources determine it necessary.

5. Hold and save the State of Louisiana, the local government, the department, and their officers and employees harmless from any damage to persons or property which might result from the use, including the work, activity, or structure permitted.

6. Certify that the use has been completed in an acceptable and satisfactory manner and in accordance with the plans and specifications approved by the Department of Natural Resources. The Department of Natural Resources may, when

specifications approved by the Department of Natural Resources. The Department of Natural Resources may, when appropriate, require such certification to be given by a registered professional engineer.

7. All terms of the permit shall be subject to all applicable federal and state laws and regulations.

8. This permit, or a copy thereof, shall be available for inspection at the site of work at all times during operations.

9. The applicant will notify the Office of Coastal Management of the date on which initiation of the permitted activity described under the "Coastal Use Description" began. The applicant shall notify the Office of Coastal Management by mailing the enclosed green initiation card on the date of initiation of the coastal use.

10. Unless specified elsewhere in this permit, this permit authorizes the initiation of the coastal use described under "Coastal Use Description" for two (2) years from the date of the signature of the Secretary or his designee on the original permit which was November 28, 2010. If the coastal use is not initiated within this two (2) year period, then this permit will expire and the applicant will be required to submit a new application. Initiation of the coastal use, for the purposes of this permit, means the actual physical beginning of the use of activity for which the permit is required. Initiation does not include preparatory activities, such as movement of equipment onto the coastal use site, expenditure of funds, contracting out of work, or performing activities which by themselves do not require a permit. In addition, the permittee must, in good faith, and with due diligence, reasonably progress toward completion of the project once the coastal use has been initiated.

11. The following special conditions must also be met in order for the use to meet the guidelines of the Coastal Resources Program:

Exhibit E

2 of 4

C.U.P. No .:

o.: P20100240

C.O.E. No.:

MVN-2010-00547-WOO



a. The requirement for compensatory mitigation for impacts to marsh habitat resulting from the referenced project will be determined after one full growing season (March 1 to November 1) following the completion of the permitted activities. This assessment shall include both primary impacts and secondary impacts which may result from the permitted activities.

If OCM determines that compensatory mitigation is required, permittee shall submit a compensatory mitigation plan for approval within 30 days of notification of the compensatory mitigation requirements by OCM. All necessary approvals shall be obtained for the compensatory mitigation plan and the plan shall be implemented as directed by OCM. Permittee should be aware that compensatory mitigation projects may be required to be maintained for as many as 20 years for marsh mitigation projects and 50 years for forested wetland mitigation projects. A processing fee will be assessed for the determination of compensatory mitigation requirements and evaluation of the proposed compensatory mitigation plan in accordance with LAC Title 43, Part I, Chapter 7, §724.D. This fee shall apply regardless of which compensatory mitigation option is selected and does not include the cost incurred to implement the required compensatory mitigation.

- This permit does not convey any property rights, mineral rights, or exclusive privileges; nor does it authorize injury to property.
- c. All logs, stumps and other debris unearthed during dredging shall be removed to an approved disposal site on land.
- No wheeled or tracked vehicles are to be used in any phase across vegetated wetland areas.
- e. The use of airboats shall be limited to one pass ingress and one pass egress.
- f. Structures must be marked/lighted in accordance with U. S. Coast Guard regulations.
- g. That permittee shall insure that all sanitary sewage and/or related domestic wastes generated during the subject project activity and at the site, thereafter, as may become necessary shall receive the equivalent of secondary treatment (30 mg/l BOD5) with disinfection prior to discharge into any of the streams or adjacent waters of the area or, in the case of total containment, shall be disposed of in approved sewerage and sewage treatment facilities, as is required by the State Sanitary Code. Such opinion as may be served by those comments offered herein shall not be construed to suffice as any more formal approval(s) which may be required of possible sanitary details (i.e. provisions) scheduled to be associated with the subject activity. Such shall generally require that appropriate plans and specifications be submitted to the Department of Health and Hospitals for purpose of review and approval prior to any utilization of such provisions.
- h. The area where the project is located is all part of the aboriginal homelands of the Chitimacha Tribe of Louisiana. As such, large villages, burial sites, and sacred sites were in place in that entire area. If at any time during the course of the work, any traditional cultural properties are discovered, Permittee shall immediately contact Kimberly S. Walden (Cultural Director) or Melanie Aymond (Research Coordinator) at (337) 923-9923 or (337) 923-4395. Office hours are Monday through Thursday from 7:30 A.M. 5:00 P.M. and on Friday between 7:30 A.M. 11:30 A.M. If traditional cultural properties are discovered on the weekend or after business hours, the notification shall be made the next business morning.
- As-built drawings shall be submitted within 30 days of completion of this project to the Louisiana Department of Natural Resources, Office of Coastal Management, PO Box 44487, Baton Rouge, LA 70804-4487.
- j. All structures built under the authorization and conditions of this permit shall be removed from the site within 120 days

C.

3 of 4

C.U.P. No.: P20100240

C.O.E. No.: MVN-2010-00547-WOO



of abandonment of the facilities for the herein permitted use, or when these structures fall into a state of disrepair such that they can no longer function as intended. This condition does not preclude the necessity for revising the current permit or obtaining a separate Coastal Use Permit, should one be required, for such removal activities.

- Permittee is subject to all applicable state laws related to damages which are demonstrated to have been caused by this action.
- Permittee shall allow representatives of the Office of Coastal Management or authorized agents to make periodic, unannounced inspections to assure the activity being performed is in accordance with the conditions of this permit.
- Permittee shall comply with all applicable state laws regarding the need to contact the Louisiana One Call (LOC) system (1-800-272-3020) to locate any buried cables and pipelines.
- This permit authorizes the initiation of the Coastal Use described under "Coastal Use Description" for two (2) years from the date of the signature of the Secretary or his designee on the original permit which was November 28, 2010. Initiation of the Coastal Use, for purposes of this permit, means the actual physical beginning of the use or activity for which the permit is required. Initiation does not include preparatory activities, such as movement of equipment onto the Coastal Use site, expenditure of funds, contracting out of work, or performing activities which by themselves do not require a permit. In addition, Permittee must, in good faith and with due diligence, reasonably progress toward completion of the project once the Coastal Use has been initiated. If the Coastal Use is not initiated within his two (2) year period, an extension may be granted pursuant to the requirements contained in the Rules and Procedures for Coastal Use Permits (Title 43:1.723.D.). Please note that a request for permit extension MUST be made no sooner than one hundred eighty (180) days and no later than sixty (60) days prior to the expiration of the permit.

The expiration date of this permit is five (5) years from the date of the signature of the Secretary or his designee on the original permit which was November 28, 2010.

Upon expiration of this permit, a new Coastal Use Permit will be required for completion of any unfinished or uncommenced work items and for any maintenance activities involving dredging or fill that may become necessary. Other types of maintenance activities may also require a new Coastal Use Permit.

By accepting this permit the applicant agrees to its terms and conditions. I affix my signature and issue this permit this 28th day of November, 2010.

THE DEPARTMENT OF NATURAL RESOURCES

Karl L. Morgan, Acting Administrator Office of Coastal Management

Karl L May

This agreement becomes binding when signed by Administrator of the Office of Coastal Management Permits/Mitigation Division, Department of Natural Resources.

Attachments

Page: 4 of 4

C.U.P. No.: P20100240

C.O.E. No.: MVN-2010-00547-WOO




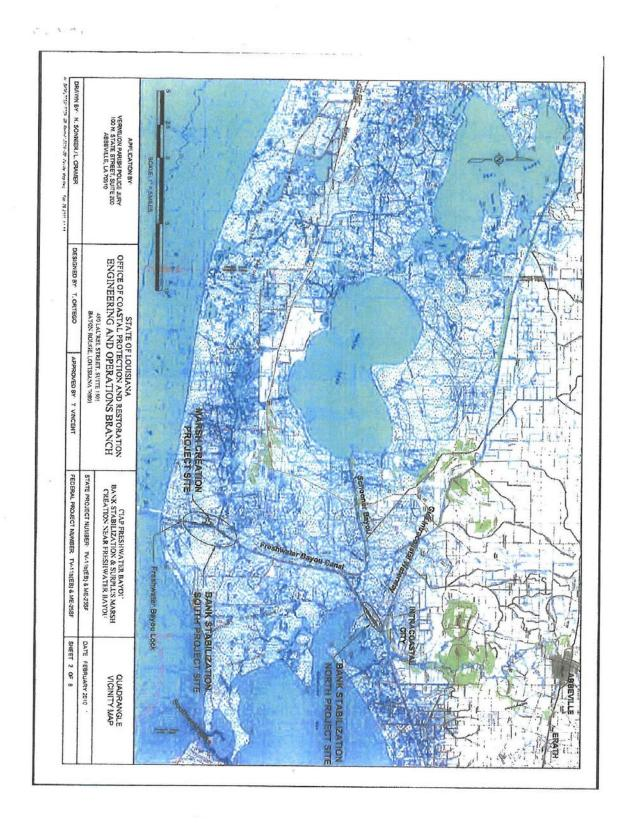
Final Plats:

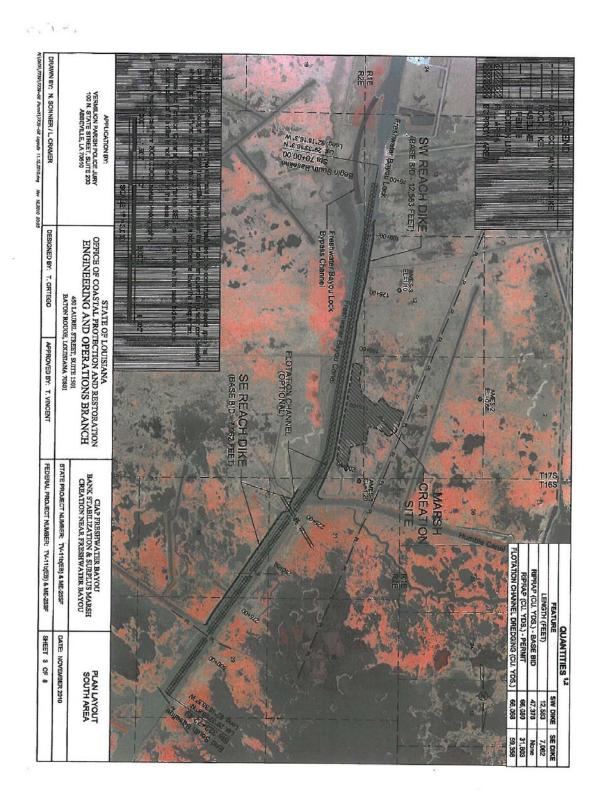
1) P20100240 Final Plats 11/17/2010

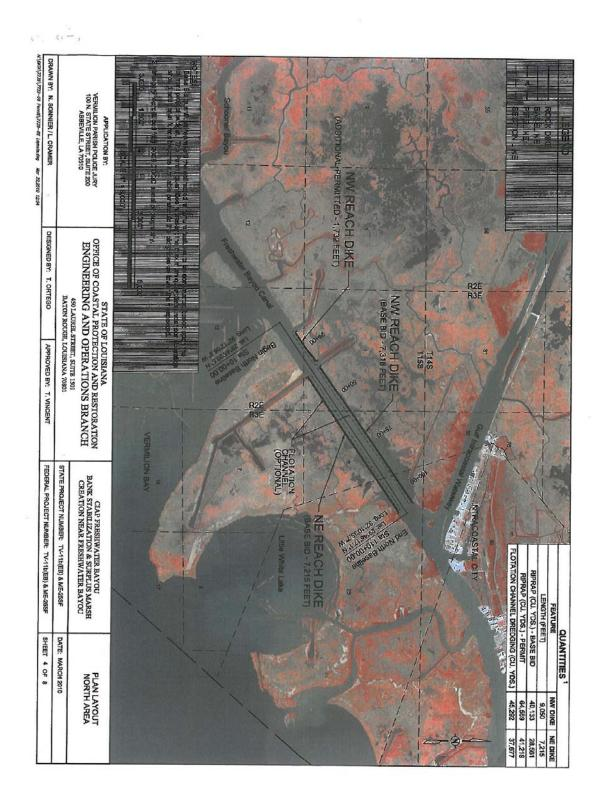
cc: Pete Serio, COE w/attachments
Dave Butler, LDWF w/attachments
Stephen Broussard, LED w/attachments
Peggy Rooney, OCM w/attachments
Charlie Mestayer, OCM/FI w/attachments

VERMILION PARISH POLICE JURY w/attachments










t[A474]7739]7729-08 Permit[7739-08 Logouts 11.15.2010.dwg DRAWN BY: N. SONNIER / L. CRAMER VERMILION PARISH POLICE JURY 100 N. STATE STREET, SUITE 200 ASBEVILLE, LA 70510 APPLICATION BY: CREATION AREA ADDITIONAL DESIGNED BY: T. ORTEGO STATE OF LOUISIANA
OFFICE OF COASTAL PROTECTION AND RESTORATION
ENGINEERING AND OPERATIONS BRANCH 450 LAUREL STREET, SUITE 1501 BATON ROUGE, LOUISIANA 70801 APPROVED BY: T. VINCENT FEDERAL PROJECT NUMBER: TV-11b(EB) & ME-25SF STATE PROJECT NUMBER: TV-11b(EB) & ME-25SF BANK STABILIZATION & SURPLUS MARSH CREATION NEAR FRESHWATER BAYOU MARSH CREATION ONTAINMENT DIKE NON-MEGETATED WATERBOOTTOM AREA (ACRES)
IMPACTED WETLAND AREA (ACRES)
IMPACTED WETLAND AREA (ACRES)
IMARCH CONTAINMENT DOKE EMBON (PEET)
MARCH CONTAINMENT DOKE FILL (OU, YDS.)
MARCH CORETION BONROW (CU, YDS.) PERMITTED MARSH CREATION AREA SPOIL AND MARSH CREATION FILL ADDITIONAL FEATURE QUANTITIES SHEET 5 OF 8 DATE: NOVEMBER 2010 PLAN LAYOUT MARSH CREATION AREA 0 561,636 1,089,127 BASE BID T16S - RZE-SECTION 31 13,732 TOTAL ERMITTED 115

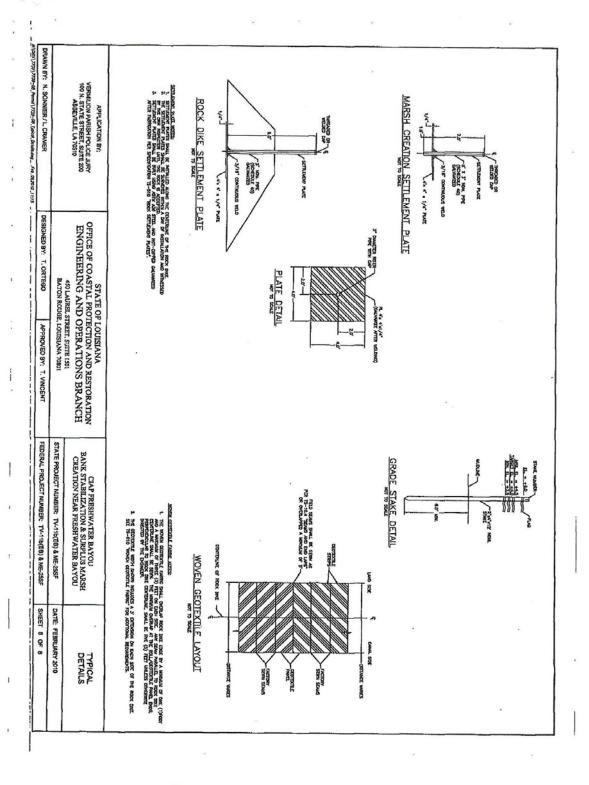
6" = 11" v



DRAWN BY: N. SONNIER / L. CRAMER VERMILION PARISH POLICE JURY 100 N. STATE STREET, SUITE 200 ABBEVILLE, LA 70510 ELEVATION, FEET (NAVD 68) -15.00 -100.00 -15.00 -250.00 APPLICATION BY: 5.00 6.00 6.00 -10.00 -10.00 5.00 5.00 -15.00 -5.00 90.00 -300.00 FRESHWATER NEW HOH WATER \$\frac{1}{2} \tag{1.2} NEW LOW WATER \$\frac{1}{2} \tag{4.3} -200.00 50,00 -250.00 MEAN HIGH WATER Y +12 DESIGNED BY: T. ORTEGO STATE OF LOUISIANA
OFFICE OF COASTAL PROTECTION AND RESTORATION
ENGINEERING AND OPERATIONS BRANCH -150,00 -200.00 9,0 MEAN LOWWATER Q 0.3 450 LAUREL STREET, SUITE 1501 BATON ROUGE, LOUISIANA 70801 NE REACH DIKE TYPICAL SECTION EL. +4.00 SE REACH DIKE TYPICAL SECTION EL. +4.00 NW REACH DIKE TYPICAL SECTION EL. +4.00 100.00 -150.00 50,00 APPROVED BY: T. VINCENT CALU DES 100.00 -100,00 60.00 FEDERAL PROJECT NUMBER: TV-11b(EB) & ME-25SF STATE PROJECT NUMBER: TV-11b(EB) & ME-25SF CIAP FRESHWATER BAYOU BANK STABILIZATION & SURPLUS MARSH CREATION NEAR FRESHWATER BAYOU 150,00 0.00 -50.00 MEAN LOW WATER V -0.3 200.00 50.00 0.00 HORIZONTAL GRAPHIC SCALE VERTICAL GRAPHIC SCALE 100.00 50.00 10.00 8 00.0 -10.00 SHEET 7 OF 8 DATE: FEBRUARY 2010 ELEVATION, FEET (NAVD 88) TYPICAL SECTIONS 100.00 0.00 -10.00 90.00 g **∐**ĝ

e - 1 - = =

96



Vermilion Parish Louisiana

Juanu (Meany Induana)

I celtify that this is a true copy of the original filling that was Recorded on 1/29/2013 at 3.47 PM in C0 #

2013000975

Deputy Clerk

APPENDIX D GOVERNMENT PERMITS

BOBBY JINDAL GOVERNOR



PEGGY M. HATCH SECRETARY

RECEIVED 2010 JUL 16 AM 9: 2

State of Louisiana

DEPARTMENT OF ENVIRONMENTAL QUALITY ENVIRONMENTAL SERVICES

JUL 0 9 2010

Louisiana Office of Coastal Protection and Restoration P.O. Box 44027 Baton Rouge, LA 70804

Attention: Kristi Cantu, Agent for the Vermilion Parish Police Jury

RE: Water Quality Certification (WQC 100324-02/AI 94676/CER 20100001)

Corps of Engineers Permit (MVN-2010-0547-WOO)

Coastal Management Permit (P20100240)

Vermilion Parish

Dear Ms. Cantu:

The Louisiana Department of Environmental Quality (the Department) has reviewed your application to dredge waterbottoms and place spoil and fill material for erosion control and coastal marsh restoration at two sites along Freshwater Bayou Canal.

Based on the information provided in the application, the Department made a determination that the requirements for a Water Quality Certification have been met and concludes that the placement of the fill material will not violate water quality standards of Louisiana as provided for in LAC 33:IX.Chapter 11. Therefore, the Department hereby issues a Water Quality Certification to the Vermilion Parish Police Jury.

Sincerely,

Melvin C. Mitchell, Sr.

Administrator

Water Permits Division

MCM/jjp

c: Corps of Engineers- New Orleans District Coastal Management Division

Post Office Box 4313 • Baton Rouge, Louisiana 70821-4313 • Phone 225-219-3181 • Fax 225-219-3309 www.deq.louisiana.gov



DEPARTMENT OF NATURAL RESOURCES OFFICE OF COASTAL MANAGEMENT

P.O. BOX 44487 BATON ROUGE, LOUISIANA 70804-4487 (225)342-7591 1-800-267-4019

COASTAL USE PERMIT/CONSISTENCY DETERMINATION

C.U.P. No.:

P20100240

C.O.E. No.:

MVN-2010-00547-WOO

NAME:

VERMILION PARISH POLICE JURY

c/o OFFICE OF COASTAL PROTECTION AND RESTORATION

P.O. BOX 44027

BATON ROUGE, LA 70804

Attn: Kristi Cantu

LOCATION:

Vermilion Parish, LA

The North project site is approx. 12 mile easterly of White Lake, and the South project site is approx. 10 miles southeasterly of White Lake. The North site baseline reference begins at Lat 29° 45' 20.5"N, Long 92° 12' 08.8"W, and ends at Lat 29° 46' 17.1"N, Long 92° 10' 35.7"W. The dredging of the canal in the South site begins at Lat 29° 33' 16.3"N, Long 92° 18' 16.3"W, and ends at Lat 29° 37' 05.8"N, Long 92° 16'

35.5"W; the marsh creation site is centered at Lat 29° 35' 06"N, Long 92° 18' 08"W.

DESCRIPTION:

CIAP Freshwater Bayou Bank Stabilization (TV-11b)(EB) and Surplus Marsh Creation Near Freshwater Bayou (ME-25SF). Proposed construction of a foreshore rock dikes to stabilize the banklines along two areas of Freshwater Bayou Canal, This project has two areas: a North project site and a South project site. The North project site consists of 16,265 linear feet of rock dike construction, and the dredging of an optional flotation channel to accommodate the rip rap barge. The South project site consists of 19,645 linear feet of rock dike construction, the parallel and adjacent dredging of approx. 25,372 linear feet of Freshwater Bayou Canal to place material in a marsh creation site (approx. 115 acres), and the dredging of an optional flotation channel to accommodate the rip rap barge. Approx. 1,394,200 cubic yards of material will be excavated by dredging operations and the marsh creation containment dike. Approx. 203,670 cubic yards of rip rap will be used to construct the rock dike for bankline stabilization.

In accordance with the rules and regulations of the Louisiana Coastal Resources Program and Louisiana R.S. 49, Sections 214.21 to 214.41, the State and Local Coastal Resources Management Act of 1978, as amended, the permittee agrees to:

- 1. Carry out, perform, and/or operate the use in accordance with the permit conditions, plans and specifications approved by the Department of Natural Resources.
- 2. Comply with any permit conditions imposed by the Department of Natural Resources.
- 3. Adjust, alter or remove any structure or other physical evidence of the permitted use if, in the opinion of the Department of Natural Resources, it proves to be beyond the scope of the use as approved or is abandoned.
- 4. Provide, if required by the Department of Natural Resources, an acceptable surety bond in an appropriate amount to ensure adjustment, alteration, or removal should the Department of Natural Resources determine it necessary.
- 5. Hold and save the State of Louisiana, the local government, the department, and their officers and employees harmless from any damage to persons or property which might result from the use, including the work, activity, or structure permitted.
- 6. Certify that the use has been completed in an acceptable and satisfactory manner and in accordance with the plans and specifications approved by the Department of Natural Resources. The Department of Natural Resources may, when appropriate, require such certification to be given by a registered professional engineer.
- 7. All terms of the permit shall be subject to all applicable federal and state laws and regulations.
- 8. This permit, or a copy thereof, shall be available for inspection at the site of work at all times during operations.
- 9. The applicant will notify the Office of Coastal Management of the date on which initiation of the permitted activity described under the "Coastal Use Description" began. The applicant shall notify the Office of Coastal Management by mailing the enclosed green initiation card on the date of initiation of the coastal use.
- 10. Unless specified elsewhere in this permit, this permit authorizes the initiation of the coastal use described under "Coastal Use Description" for two (2) years from the date of the signature of the Secretary or his designee on the original permit which was November 28, 2010. If the coastal use is not initiated within this two (2) year period, then this permit will expire and the applicant will be required to submit a new application. Initiation of the coastal use, for the purposes of this permit, means the actual physical beginning of the use of activity for which the permit is required. Initiation does not include preparatory activities, such as movement of equipment onto the coastal use site, expenditure of funds, contracting out of work, or performing activities which by themselves do not require a permit. In addition, the permittee must, in good faith, and with due diligence, reasonably progress toward completion of the project once the coastal use has been initiated
- 11. The following special conditions must also be met in order for the use to meet the guidelines of the Coastal Resources Program:

2 of 4

C.U.P. No.: P20100240

C.O.E. No.:

MVN-2010-00547-WOO



The requirement for compensatory mitigation for impacts to marsh habitat resulting from the referenced project will be determined after one full growing season (March 1 to November 1) following the completion of the permitted activities. This assessment shall include both primary impacts and secondary impacts which may result from the permitted

If OCM determines that compensatory mitigation is required, permittee shall submit a compensatory mitigation plan for approval within 30 days of notification of the compensatory mitigation requirements by OCM. All necessary approvals shall be obtained for the compensatory mitigation plan and the plan shall be implemented as directed by OCM. Permittee should be aware that compensatory mitigation projects may be required to be maintained for as many as 20 years for marsh mitigation projects and 50 years for forested wetland mitigation projects. A processing fee will be assessed for the determination of compensatory mitigation requirements and evaluation of the proposed compensatory mitigation plan in accordance with LAC Title 43, Part I, Chapter 7, §724.D. This fee shall apply regardless of which compensatory mitigation option is selected and does not include the cost incurred to implement the required compensatory mitigation.

- This permit does not convey any property rights, mineral rights, or exclusive privileges; nor does it authorize injury to property.
- All logs, stumps and other debris unearthed during dredging shall be removed to an approved disposal site on land.
- No wheeled or tracked vehicles are to be used in any phase across vegetated wetland areas.
- The use of airboats shall be limited to one pass ingress and one pass egress.
- Structures must be marked/lighted in accordance with U. S. Coast Guard regulations.
- That permittee shall insure that all sanitary sewage and/or related domestic wastes generated during the subject project activity and at the site, thereafter, as may become necessary shall receive the equivalent of secondary treatment (30 mg/l BOD5) with disinfection prior to discharge into any of the streams or adjacent waters of the area or. in the case of total containment, shall be disposed of in approved sewerage and sewage treatment facilities, as is required by the State Sanitary Code. Such opinion as may be served by those comments offered herein shall not be construed to suffice as any more formal approval(s) which may be required of possible sanitary details (i.e. provisions) scheduled to be associated with the subject activity. Such shall generally require that appropriate plans and specifications be submitted to the Department of Health and Hospitals for purpose of review and approval prior to any utilization of such provisions.
- The area where the project is located is all part of the aboriginal homelands of the Chitimacha Tribe of Louisiana. As such, large villages, burial sites, and sacred sites were in place in that entire area. If at any time during the course of the work, any traditional cultural properties are discovered, Permittee shall immediately contact Kimberly S. Walden (Cultural Director) or Melanie Aymond (Research Coordinator) at (337) 923-9923 or (337) 923-4395. Office hours are Monday through Thursday from 7:30 A.M. - 5:00 P.M. and on Friday between 7:30 A.M. - 11:30 A.M. If traditional cultural properties are discovered on the weekend or after business hours, the notification shall be made the next business morning.
- As-built drawings shall be submitted within 30 days of completion of this project to the Louisiana Department of Natural Resources, Office of Coastal Management, PO Box 44487, Baton Rouge, LA 70804-4487.
- All structures built under the authorization and conditions of this permit shall be removed from the site within 120 days

3 of 4

C.U.P. No.: P20100240

C.O.E. No.:

MVN-2010-00547-WOO



of abandonment of the facilities for the herein permitted use, or when these structures fall into a state of disrepair such that they can no longer function as intended. This condition does not preclude the necessity for revising the current permit or obtaining a separate Coastal Use Permit, should one be required, for such removal activities.

- Permittee is subject to all applicable state laws related to damages which are demonstrated to have been caused by this action.
- Permittee shall allow representatives of the Office of Coastal Management or authorized agents to make periodic, unannounced inspections to assure the activity being performed is in accordance with the conditions of this permit.
- Permittee shall comply with all applicable state laws regarding the need to contact the Louisiana One Call (LOC) system (1-800-272-3020) to locate any buried cables and pipelines.
- This permit authorizes the initiation of the Coastal Use described under "Coastal Use Description" for two (2) years from the date of the signature of the Secretary or his designee on the original permit which was November 28, 2010. Initiation of the Coastal Use, for purposes of this permit, means the actual physical beginning of the use or activity for which the permit is required. Initiation does not include preparatory activities, such as movement of equipment onto the Coastal Use site, expenditure of funds, contracting out of work, or performing activities which by themselves do not require a permit. In addition, Permittee must, in good faith and with due diligence, reasonably progress toward completion of the project once the Coastal Use has been initiated. If the Coastal Use is not initiated within this two (2) year period, an extension may be granted pursuant to the requirements contained in the Rules and Procedures for Coastal Use Permits (Title 43:I.723.D.). Please note that a request for permit extension MUST be made no sooner than one hundred eighty (180) days and no later than sixty (60) days prior to the expiration of the permit.

The expiration date of this permit is five (5) years from the date of the signature of the Secretary or his designee on the original permit which was November 28, 2010.

Upon expiration of this permit, a new Coastal Use Permit will be required for completion of any unfinished or uncommenced work items and for any maintenance activities involving dredging or fill that may become necessary. Other types of maintenance activities may also require a new Coastal Use Permit.

By accepting this permit the applicant agrees to its terms and conditions.

I affix my signature and issue this permit this 28th day of November, 2010.

THE DEPARTMENT OF NATURAL RESOURCES

Karl L. Morgan, Acting Administrator Office of Coastal Management

Karl L May

This agreement becomes binding when signed by Administrator of the Office of Coastal Management Permits/Mitigation Division, Department of Natural Resources.

Attachments

4 of 4

C.U.P. No.: P20100240

C.O.E. No.: MVN-2010-00547-WOO



Final Plats:

1) P20100240

Final Plats

11/17/2010

cc: Pete Serio, COE w/attachments Dave Butler, LDWF w/attachments Stephen Broussard, LED w/attachments Peggy Rooney, OCM w/attachments Charlie Mestayer, OCM/FI w/attachments

VERMILION PARISH POLICE JURY w/attachments

RECEIVED Site Copy

DEPARTMENT OF THE ARMY PERMIT

Permittee: Vermilion Parish Police Jury

Permit No. MVN-2010-00574-WOO

Issuing Office: New Orleans District

NOTE: The term "you" and its derivatives, as used in this permit, means the permittee or any future transferee. The term "this office" refers to the appropriate district or division office of the Corps of Engineers having jurisdiction over the permitted activity or the appropriate official of that office acting under the authority of the commanding officer.

You are authorized to perform work in accordance with the terms and conditions specified below.

Project Description: Conduct dredge and fill operations as required to implement the CIAP Freshwater Bayou Bank Stabilization & Surplus Marsh Creation Restoration Project (TV-11b)(EB), in accordance with drawings attached in eight sheets; sheets 1,2 6,7 and 8 dated February 2010, sheets 3 and 5 dated November 2010, and sheet 4 dated March 2010.

Project Location: Along Freshwater Bayou, south of Intracoastal City, Louisiana in Vermilion Parish.

Permit Conditions:

General Conditions:

- 1. The time limit for completing the work authorized ends on <u>JUNE 30, 2016.</u> If you find that you need more time to complete the authorized activity, submit your request for a time extension to this office for consideration at least 1 month before the above date is reached.
- 2. You must maintain the activity authorized by this permit in good condition and in conformance with the terms and conditions of this permit. You are not relieved of this requirement if you abandon the permitted activity, although you may make a good faith transfer to a third party in compliance with General Condition 4 below. Should you wish to cease to maintain the authorized activity or should you desire to abandon it without a good faith transfer, you must obtain a modification of this permit from this office, which may require restoration of the area.
- 3. If you discover any previously unknown historic or archeological remains while accomplishing the activity authorized by this permit, you must immediately notify this office of what you have found. We will initiate the Federal and State coordination required to determine if the remains warrant a recovery effort or if the site is eligible for listing in the National Register of Historic Places.

ENG FORM 1721, Nov 86

(33 CFR 325 (Appendix A))

1

- 4. If you sell the property associated with this permit, you must obtain the signature of the new owner in the space provided and forward a copy of the permit to this office to validate the transfer of this authorization.
- If a conditioned water quality certification has been issued for your project, you must comply with the conditions specified in the certification as special conditions to this permit. For your convenience, a copy of the certification is attached if it contains such conditions.
- 6. You must allow representatives from this office to inspect the authorized activity at any time deemed necessary to ensure that it is being or has been accomplished in accordance with the terms and conditions of your permit.

Special Conditions: Page 4

Further Information:

- 1. Congressional Authorities: You have been authorized to undertake the activity described above pursuant to:
- (X) Section 10 of the Rivers and Harbors Act of 1899 (33 U.S.C. 403).
- (X) Section 404 of the Clean Water Act (33 U.S.C. 1344).
- () Section 103 of the Marine Protection, Research and Sanctuaries Act of 1972 (33 U.S.C. 1413).
- 2. Limits of this authorization.
- a. This permit does not obviate the need to obtain other Federal, State, or local authorizations required by law.
- b. This permit does not grant any property rights or exclusive privileges.
- c. This permit does not authorize any injury to the property or rights of others.
- d. This permit does not authorize interference with any existing or proposed Federal project.
- 3. Limits of Federal Liability. In issuing this permit, the Federal Government does not assume any liability for the following:
- a. Damages to the permitted project or uses thereof as a result of other permitted or unpermitted activities or from natural causes.
- b. Damages to the permitted project or uses thereof as a result of current or future activities undertaken by or on behalf of the United States in the public interest.
- c. Damages to persons, property, or to other permitted or unpermitted activities or structures caused by the activity authorized by this permit.
- d. Design or construction deficiencies associated with the permitted work.

ENG FORM 1721, Nov 86

(33 CFR 325 (Appendix A))


- e. Damage claims associated with any future modification, suspension, or revocation of this permit.
- 4. Reliance on Applicant's Data: The determination of this office that issuance of this permit is not contrary to the public interest was made in reliance on the information you provided.
- 5. Reevaluation of Permit Decision. This office may reevaluate its decision on this permit at any time the circumstances warrant. Circumstances that could require a reevaluation include, but are not limited to, the following:
- a. You fail to comply with the terms and conditions of this permit.
- b. The information provided by you in support of your permit application proves to have been false, incomplete, or inaccurate (See 4 above).
- c. Significant new information surfaces which this office did not consider in reaching the original public interest decision.

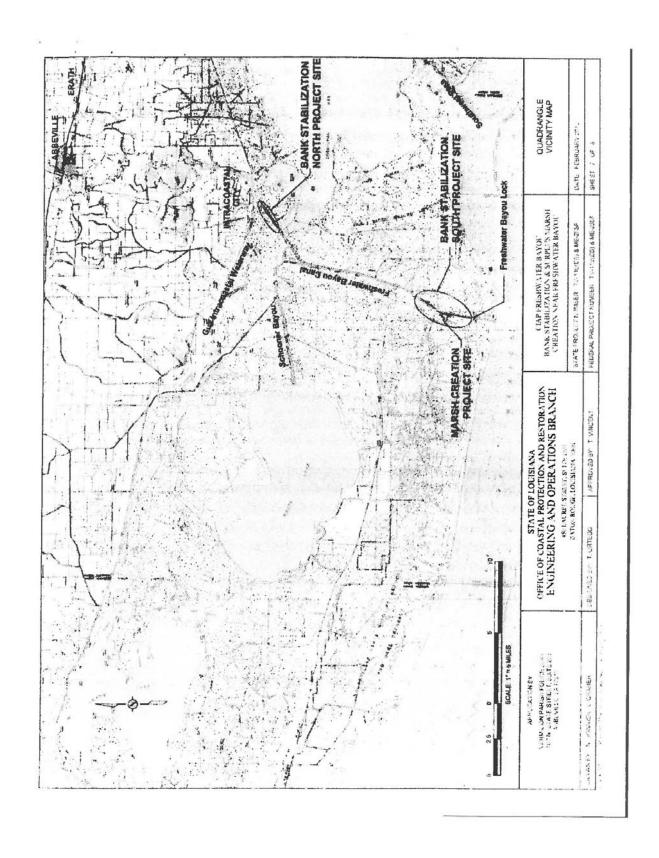
Such a reevaluation may result in a determination that it is appropriate to use the suspension, modification, and revocation procedures contained in 33 CFR 325.7 or enforcement procedures such as those contained in 33 CFR 326.4 and 326.5. The referenced enforcement procedures provide for the issuance of an administrative order requiring you to comply with the terms and conditions of your permit and for the initiation of legal action where appropriate. You will be required to pay for any corrective measures ordered by this office, and if you fail to comply with such directive, this office may in certain situations (such as those specified in 33 CFR 326.4 and 326.5).


209.170) accomplish the corrective measures by contract of	or otherwise and bill you for the cost.
 Extensions. General condition 1 establishes a time limit are circumstances requiring either a prompt completion of the Corps will normally give favorable consideration to a reque 	for the completion of the activity authorized by this permit. Unless the ne authorized activity or a reevaluation of the public interest decision, t st for an extension of this time limit.
	ept and agree to comply with the terms and conditions of this permit.
x Kristi Cantu	X
This permit becomes effective when the Federal official, de	signated to act for the Secretary of the Army, has signed below.
Ronnie W. Duke, Chief, Western Evaluation Section	<u>January 30, 2012</u> (DATE)
for Edward R. Fleming, District Commander	
conditions of this permit will continue to be binding on the nev	still in existence at the time the property is transferred, the terms an wowner(s) of the property. To validate the transfer of this permit and thems and conditions, have the transferee sign and date below.
TRANSFEREE)	(DATE)


SPECIAL CONDITIONS: MVN 2010-00574-WOO


- 7. If the proposed project, or future maintenance work, involves the use of floating construction equipment (barge mounted cranes, barge mounted pile driving equipment, floating dredge equipment, dredge discharge pipelines, etc.,) in the waterway, you are advised to notify the US Coast Guard, Marine Safety Office, Waterways Management Section so that a Notice to Mariners, if required, may be prepared. Notification, with a copy of the permit and drawings, should be mailed to the Commander (oan), Eighth Coast Guard District, Sector New Orleans Command Center, 201 Hammond Highway, Metairie, Louisiana 70005, about one month before you plan to start work. Telephone inquiries can be directed to (504) 846-5923.
- 8. The permittee understands and agrees that, if future operations by the United States require the removal, relocation, or other alteration, of the structure or work herein authorized, or if, in the opinion of the Secretary of the Army or his authorized representative, said structure or work shall cause unreasonable obstruction to the free navigation of the navigable waters, the permittee will be required, upon due notice from the Corps of Engineers, to remove, relocate, or alter the structural work or obstructions caused thereby, without expense to the United States. No claim shall be made against the United States on account of any such removal or alteration.
- 9. Your use of the permitted activity must not interfere with the public's right to free navigation on all navigable waters of the United States.
- 10. You must install and maintain, at your expense, any safety lights, signs, and signals prescribed by the US Coast Guard, through regulations or otherwise, on your authorized facilities.
- 11. The elevation of existing, healthy marsh in or near the project area should be used as the reference/target elevation for the placement of fill in areas that are predominantly open water.
- 12. Pre- and post-construction photographs shall be provided to ensure that there has not been excessive deposition of fill material into vegetated areas.
- 13. Permittee shall assure water exchange with newly created wetland area by gapping retainment dike (125 feet gap every 500 feet of length) when soil conditions support such interchange not to exceed three years following construction.
- 14. Our Real Estate Division has indicated that your project is located in an area over which the federal government holds a real estate interest. No work may be performed under this permit until a real estate instrument has been issued by our Real Estate Division. If you require further information regarding the Real Estate instrument, call (504) 862-1701.
















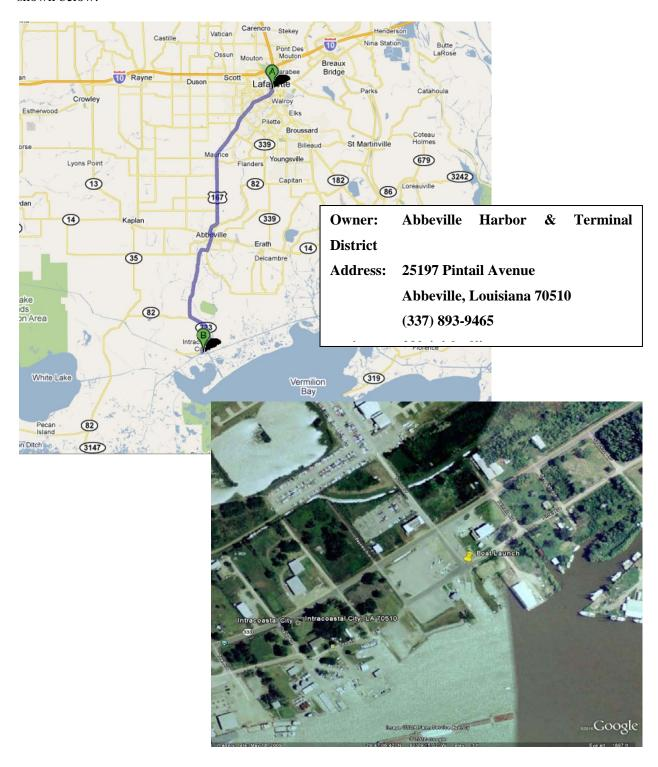




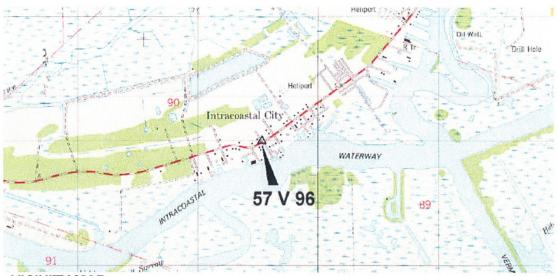
APPENDIX E DIRECTIONS TO BOAT LAUNCH

Directions to Public Boat Launch at Intracoastal City

From Lafayette take La Hwy 167 South to Abbeville. Take left at La Hwy 14 and then turn right on La Hwy 82. Continue thru Abbeville and continue south on La Hwy 82 until reaching the intersection of La Hwy 333. Continue south on La Hwy 82 to Intracoastal City. The boat launch is located on the left as shown below.



APPENDIX F SURVEY CONTROL



VICINITY MAP Scale: 1" = 2000'

Reproduced from USC&GS "INTRACOASTAL CITY, LA" Quadrangle

Station Name: "57 V 96"

Monument Location: Located at the intersection of LA Hwy 333 and Oyster Lane in Intracoastal City, Louisiana, 23 feet west-southwest of the centerline of Oyster Lane and 53 feet north-northwest of the centerline of LA Highway 333.

Monument Description: Standard survey disk set in top of concrete monument stamped "57 V 96 1968"

Re-Adjusted: January 2008

Monument Established By: National Geodetic Survey

Published NAD83 Geodetic Position (NSRS2007)

Lat. 29° 47' 04.17551" N Long. 92° 09' 24.36806" W

Published NAD83 Datum LSZ (1702) Ft (NSRS2007)

468,060.50 E= 3,019,628.79

Published NAVD88 Height (2004.65)

Adjusted NAVD88 Height (2006.81)

Elevation = 3.17 feet (0.965 mtrs)

Ellipsoid Height = -25.292 mtrs Geoid03 Height = -26.257 mtrs (2004.65)



Adjusted Position Established by John Chance Land Surveys, Inc. for CPRA-OCPR



VICINITY MAP

Image Reproduced from Google Earth™

Station Name: "876 6072 A"

Monument Location: Located at the northwest corner of the Freshwater Bayou Locks near Freshwater City, Louisiana. Prior to access, please notify Lockmaster Casey Shultz at 337 737-2478.

Monument Description: A standard brass cap set in top of concrete lock structure.

Stamping: "876 6072 A"

Date: November 2008

Monument Established By: NOAA-NGS

Adjusted NAD83 Geodetic Position (NSRS2007)

Lat. 29° 33' 06.35562" N Long. 92° 18' 18.87936" W

Adjusted NAD83 Datum LSZ (1702) Ft (NSRS2007)

N= 383,801.19 E= 2,971,813.60

Adjusted NAVD88 Height (2006.81)

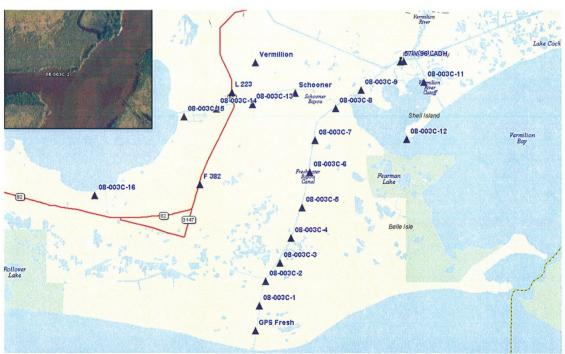
Elevation = 7.28 feet (2.218 mtrs)

Ellipsoid Height = -23.324 mtrs. Geoid03 Height = -25.542 mtrs. (2004.65)

OPUS Average for Comparison Only
NAVD88 Height (2004.65)
Elevation = 7.34 feet (2.236 mtrs)



Adjusted position determined by John Chance Land Surveys, Inc. for Louisiana Department of Natural Resources, Coastal Engineering Division



VICINITY MAP

Station Name: 08-003C-2

Station Location: To reach the station by boat from the north end of freshwater bayou lock, proceed north 2.84 miles to the mark and station on the left. The mark is surrounded by two metal T-posts painted yellow. The mark is located 5' west of the west edge of rip rap on the west bank of freshwater bayou.

Station Description: COE Brass Disk on a 8' iron rod set flush with the ground, stamped "08-003C-2 (2008), surrounded by two metal T-posts painted yellow

Job #: 08-003C Date: 02/06/2008

Station Established By: EMC Inc.

Horizontal Position Established By: GPS Network Vertical Position Established By: GPS Network

NAD 83 Geodetic Position

Lat. 29ø35'43.51262"N Long. 92ø17'44.34517"W

NAD 1983 Datum LSZ (1702) Feet

N= 399649.837 E= 2974996.979

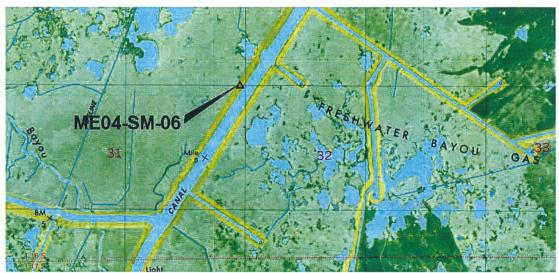
NAVD88 (Feet) /Geoid 03 / Epoch 2006.81

Elevation = 2.978



Adjusted Position Established by EMC, Inc. for the U.S. Army Corps of Engineers, District New Orleans, Survey Section

Ref. No. TV7



VICINITY MAP Scale: 1" = 2000'

Reproduced from USC&GS "MULBERRY ISLAND EAST" Quadrangle

"ME04-SM-06" **Station Name:**

Monument Location: The station is located at mile 5.4 of Freshwater Bayou Canal in Freshwater Bayou Oil & Gas Field, Vermilion Parish, Louisiana, behind a protective rock barrier on the west spoil bank of Freshwater Bayou.

Monument Description: Standard brass survey disk attached to a steel rod to refusal within a 6" PVC sleeve set in concrete and stamped "TIGRE".

Stamping: "TIGRE"

Surveyed: July 2001

Re-Adjusted: January 2008

Monument Established By: John Chance Land Surveys, Inc.

Adjusted NAD83 Geodetic Position NSRS2007)

29° 36' 17.13334"N Long. 92° 17' 16.94426"W

Adjusted NAD83 Datum LSZ (1702) Ft (NSRS2007)

403,025.61 E= 2,977,444.27

Adjusted NAVD88 Height (2006.81)

Elevation = 2.18 feet (0.665 mtrs.)

Ellipsoid Height: -25.031 mtrs

Geoid03 Height: -25.696 mtrs (2004.65)

FOR REFERENCE ONLY

LCZ Adjusted NAVD88 Height (Geoid99)

Elevation = 2.73 feet (0.833 mtrs)



Adjusted Position Established by John Chance Land Surveys, Inc. for Louisiana Department of Natural Resources, CED

APPENDIX G SOIL BORING LOGS

SOIL CLASSIFICATION CHART ADDITIONAL MATERIAL SYMBOLS SYMBOLS TYPICAL SYMBOLS TYPICAL MAJOR DIVISIONS DESCRIPTIONS GRAPH LETTER DESCRIPTIONS GRAPH LETTER , <u>v.</u> WELL-GRADED GRAVELS, GRAVEL SAND MIXTURES GW CLEAN Cement Concrete GRAVEL GRAVELS AND GRAVELLY SOILS . . GP Asphalt Concrete AC SILTY GRAVELS, GRAVEL - SAND -SILT MIXTURES GRAVELS WITH GM Crushed Rock/ CR Quarry Spalls CLAYEY GRAVELS, GRAVEL - SAND CLAY MIXTURES GC Topsoil/ TS Forest Duff/Sod WELL-GRADED SANDS, GRAVELLY SANDS SW CLEAN SANDS SAND AND SANDY SOILS (LITTLE OR NO FINES) 0 POORLY-GRADED SANDS. GRAVELLY SAND SP Measured groundwater level in exploration, well, or piezometer SILTY SANDS, SAND + SILT MIXTURES SM SANDS WITH Groundwater observed at time of CLAYEY SANDS, SAND - CLAY MIXTURES SC Perched water observed at time of exploration ML A Measured free product in well or SILTS CL LIQUID LIMIT LESS THAN 50 FINE GRAINED AND CLAYS Graphic Log Contact SOILS Distinct contact between soil strata or OL ORGANIC SILTS AND ORGANIC SILTY CLAYS OF LOW PLASTICITY geologic units Approximate location of soil strata change within a geologic soil unit INORGANIC SILTS, MICACEOUS OR DIATOMACEOUS SILTY SOILS MH SILTS AND CLAYS **Material Description Contact** INORGANIC CLAYS OF HIGH PLASTICITY LIQUID LIMIT GREATER THAN 50 CH Distinct contact between soil strata or ORGANIC CLAYS AND SILTS OF MEDIUM TO HIGH PLASTICITY geologic units OH Approximate location of soil strata change within a geologic soil unit HIGHLY ORGANIC SOILS PT PEAT, HUMUS, SWAMP SOILS WITH HIGH ORGANIC CONTENTS NOTE: Multiple symbols are used to indicate borderline or dual soil classifications Laboratory / Field Tests Percent fines Sampler Symbol Descriptions AL CA CP CS Atterberg limits Chemical analysis 2.4-inch I.D. split barrel Laboratory compaction test Consolidation test Standard Penetration Test (SPT) DS HA MC MD OC PM PP Direct shear Hydrometer analysis Shelby tube Moisture content Moisture content and dry density Piston Organic content Permeability or hydraulic conductivity Pocket penetrometer 8 Direct-Push SA TX UC Sieve analysis Bulk or grab Triaxial compression Unconfined compression Vane shear Blowcount is recorded for driven samplers as the number of blows required to advance sampler 12 inches (or Sheen Classification distance noted). See exploration log for hammer weight NS No Visible Sheen and drop. Slight Sheen A "P" indicates sampler pushed using the weight of the MS Moderate Sheen HS Heavy Sheen drill rig. Not Tested NOTE: The reader must refer to the discussion in the report text and the logs of explorations for a proper understanding of subsurface conditions. Descriptions on the logs apply only at the specific exploration locations and at the time the explorations were made; they are not warranted to be representative of subsurface conditions at other locations or times.

KEY TO EXPLORATION LOGS								
Louis J CAPOZZOLI a subsidiary of GeoEngineers and Associates	FIGURE B-1							

Date(s) Drilled	11/23/2008	1/23/2008 Logged By OS Checked By				
Drilling Contractor	Louis J. Capozzoli and Associates/GeoEngineers	Drilling Method	Rotary Wet Bore	Sampling Methods	Shelby	
Auger Data	N/A	Hammer Data	N/A	Drilling Equipment	Barge Mounted Rig	
Total Depth (ft)	48	Surface Elevation (ft)	7.3 (Est.)	Groundwater Elevation (ft)	Not Measured	
Vertical Datum	MLG	Datum/ System	NAD 27	Latitude: Longitude:	N29°46'16.43" W92°10'50.02"	

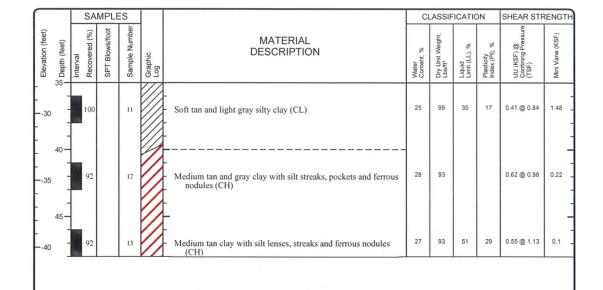
\cap		SA	MPL		П		CI	ASSIF	ICATIO	ON	SHEAR STE	RENGTH
Elevation (feet)	O Depth (feet)	Interval Recovered (%)	SPT Blows/foot	Sample Number	Graphic Log	MATERIAL DESCRIPTION	Water Content, %	Dry Unit Weight, Lbs/ft²	Liquid Limit (LL), %	Plasticity Index (PI), %	UU (KSF) @ Confining Pressure (TSF)	Mini Vane (KSF)
ŀ	0-					Zero (0) feet is at top of casing						
!]					2 feet from top of casing to barge deck]
-5 - -	-					3 feet from barge deck to water surface						-
ŀ	5-	\neg	-			2 feet from water surface to mudline Mudline						_
-0 -	-					No sample recovered						-
-	10-	33	-	1		- Dark gray organic matter (OH) (organic content 39.1%)	469		460	246		0.02
-5	-	92		2		Very soft dark gray slightly organic clay (CH)	92	48			0.03 @ 0.15	0.32 _
-	15-	100		3		Very soft gray clay (CH) (organic content 5.4%)	37	84	50	28	0.09 @ 0.2	0.22
10		100		4		- Very soft gray clay (CH)	35	87			0.11 @ 0.26	0.42
-	20-	58		5		- Soft gray clay with silt pockets and streaks (CH)	29	93	52	31	0.28 @ 0.32	0.22
-	-	69		6		Medium tan and gray slightly silty clay (CL)	21	100			0.81 @ 0.38	1.62
- -15	-	75		7		Stiff tan and gray clay with silt streaks (CH)	21	100	55	34	1.15 @ 0.43	2.1
-	25-	88		8		Stiff tan and gray slightly silty clay (CL)	21	101			1.09 @ 0.49	0.84
20	-	83		9		Medium tan and light gray slightly silty clay with ferrous nodules (CL)	24	100	43	20	0.58 @ 0.55	0.44
-	30-	\$45°				<u>-</u>						-
	-	88		10		- Medium tan and light gray very silty clay with ferrous nodules (CL)	26	98			0.54 @ 0.69	0.1 _
	Not	e: Sur	face el	evatio	n is me	asured at the top of casing.	'	1	1	1	1	1
\succeq						LOG OF BORING B-1						=

CAPOZZOLI a subsidiary of GeoEngineers and Associates

Project: Freshwater Bayou Shoreline Protection Project - LDNR

Project Location: Vermilion Parish, Louisiana

Project Number: 16715-007-00



LOG OF BORING B-1 (continued)

CAPOZZOLI a subsidiary of GeoEngineers and Associates

Project: Freshwater Bayou Shoreline Protection Project - LDNR

Project Location: Vermilion Parish, Louisiana

Project Number: 16715-007-00

Sheet 2 of 2

Date(s) Drilled	11/20/2008	Logged By	OS	Checked By	CLE
Drilling Contractor	Louis J. Capozzoli and Associates/GeoEngineers	Drilling Method	Rotary Wet Bore	Sampling Methods	Shelby
Auger Data	N/A	Hammer Data	N/A	Drilling Equipment	Barge Mounted Rig
Total Depth (ft)	50	Surface Elevation (ft)	7.1 (Est.)	Groundwater Elevation (ft)	Not Measured
Vertical Datum	MLG	Datum/ System	NAD 27	Latitude: Longitude:	N29°37'16.73" W92°16'29.97"

	SA	MPLI	ES			CI	ASSIF	ICATIO	NC	SHEAR STE	RENG
Elevation (feet) O Depth (feet)	Interval Recovered (%)	SPT Blows/foot	Sample Number	Graphic Log	MATERIAL DESCRIPTION	Water Content, %	Dry Unit Weight, Lbs/ft³	Liquid Limit (LL), %	Plasticity Index (PI), %	UU (KSF) @ Confining Pressure (TSF)	Mini Vane (KSF)
0-					Zero (0) feet is at top of casing						
-5 -					2 feet from top of casing to barge deck				-		
_					-						
-					3 feet from barge deck to water surface						
5-				\vdash	3 feet from oarge deck to water surface						
-					p-1						
-0 -											
_					5.6.4.6						
10-	Н				5 feet from water surface to mudline Mudline						
-					No sample recovered						
5 -	Н										
-					No sample recovered						
15—					No sample recovered						
10 -	38		1		Very soft gray clay with silt traces (CH) (organic content 5.4%)	54	67	61	36	0.12 @ 0.23	0.2
20-	96		2		- Very soft gray clay (CH)	47	69			0.17 @ 0.26	0.0
15 -	100		3		 Very soft gray slightly organic clay with silt streaks and pockets (CH) 	86	53			0.19 @ 0.32	0.0
-15	100		4		- Very soft gray silty clay (CL)	37	84	39	18	0.22 @ 0.38	0.0
25—	100		5		Very soft gray clay with silt traces and shells (CH)	59	70			0.22 @ 0.43	0.0
20 -	100		6		- Soft gray clay with silt traces (CH)	51	72			0.26 @ 0.49	0.0
30-	100		7		Very soft gray clay with silt traces (CH)	54	69	52	31	0.09 @ 0.55	0.0
25 -											
_	100	1	8		- Very soft gray clay with silt traces and shells (CH)	53	71			0.14 @ 0.69	0.6
35 – Not	e: Sur	face el	evatio	n is me	assured at the top of casing.		'	1			

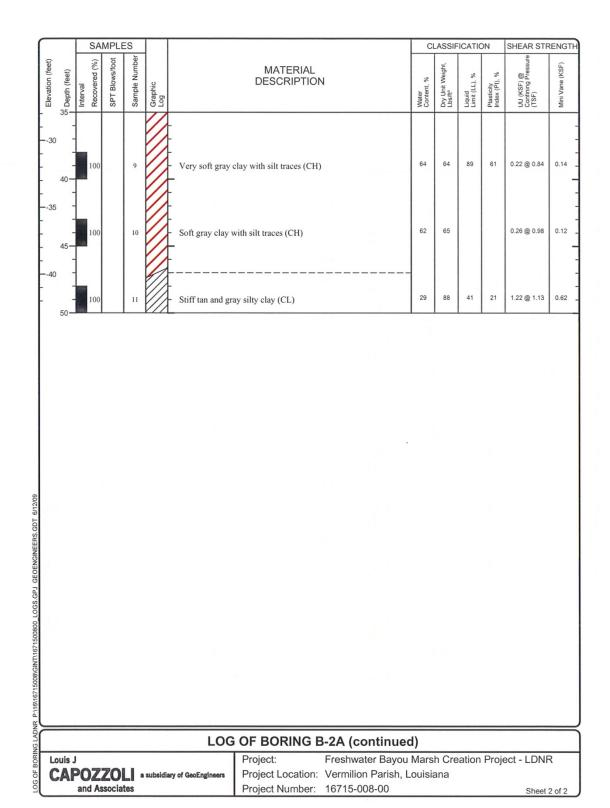
Louis J

CAPOZZOLI a subsidiary of GeoEngineers
and Associates

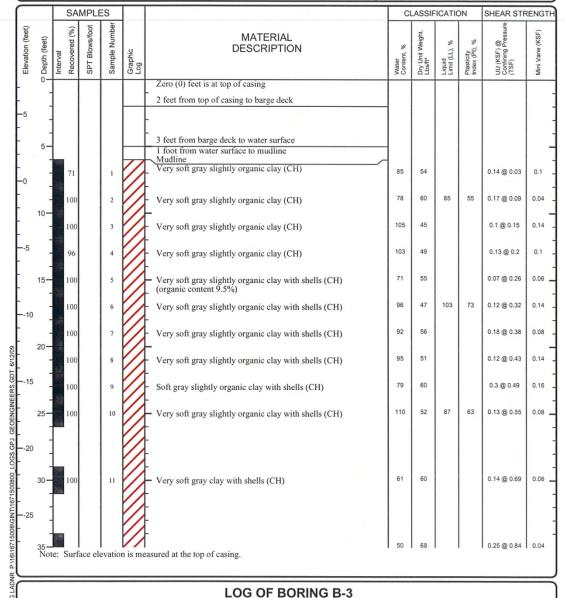
Project: Freshwater Bayou Marsh Creation Project - LDNR

Project Location: Vermilion Parish, Louisiana

Project Number: 16715-008-00



Date(s) Drilled	11/17/2008	Logged By	Checked By	CLE	
Drilling Contractor	Louis J. Capozzoli and Associates/GeoEngineers	Drilling Method	Rotary Wet Bore	Sampling Methods	Shelby
Auger Data	N/A	Hammer Data	N/A	Drilling Equipment	Barge Mounted Rig
Total Depth (ft)	46	Surface Elevation (ft)	7.6 (Est.)	Groundwater Elevation (ft)	Not Measured
Vertical Datum	MLG	Datum/ System	NAD 27	Latitude: Longitude:	N29°35'51.16" W92°17'26.94"




Louis J

CAPOZZOLI a subsidiary of GeoEngineers and Associates

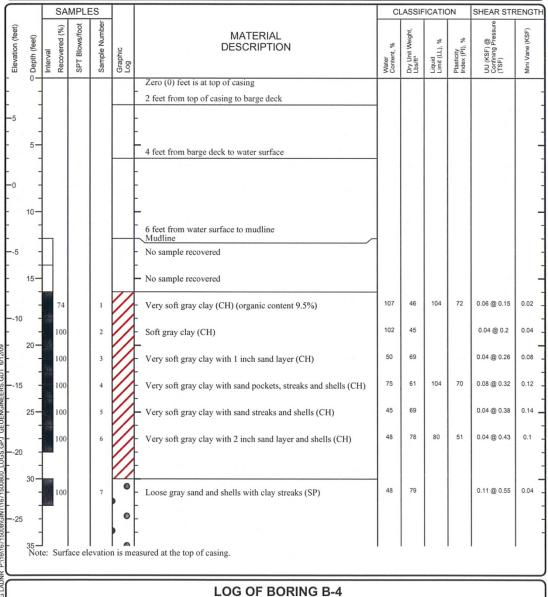
Project: Freshwater Bayou Marsh Creation Project - LDNR

Project Location: Vermilion Parish, Louisiana

Project Number: 16715-008-00



Date(s) Drilled	11/15/2008	Logged By	OS	Checked By	CLE
Drilling Contractor	Louis J. Capozzoli and Associates/GeoEngineers	Drilling Method	Rotary Wet Bore	Sampling Methods	Shelby
Auger Data	N/A	Hammer Data	N/A	Drilling Equipment	Barge Mounted Rig
Total Depth (ft)	52	Surface Elevation (ft)	8.0 (Est.)	Groundwater Elevation (ft)	Not Measured
Vertical Datum	MLG	Datum/ System	NAD 27	Latitude: Longitude:	N29°35'37.98" W92°17'46.87"

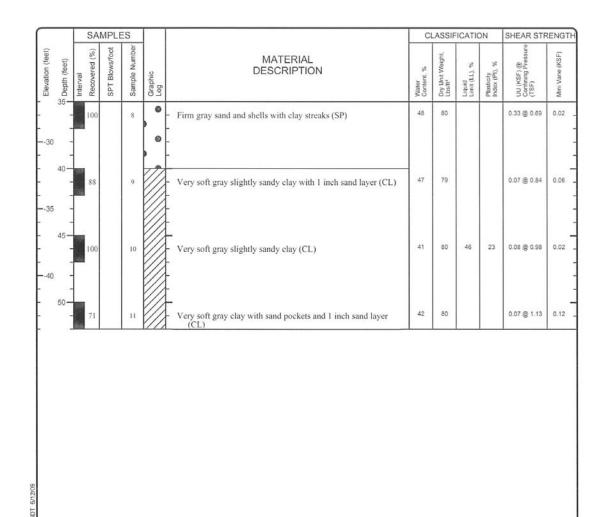


CAPOZZOL a subsidiary of GeoEngineers and Associates

Project: Freshwater Bayou Marsh Creation Project - LDNR

Project Location: Vermilion Parish, Louisiana

Project Number: 16715-008-00



LOG OF BORING B-4 (continued)

CAPOZZOLI a subsidiary of GeoEngineers and Associates

Project: Freshwater Bayou Marsh Creation Project - LDNR

Project Location: Vermilion Parish, Louisiana

Project Number: 16715-008-00

Sheet 2 of 2

Date(s) Drilled	11/14/2008	Logged By	OS	Checked By	CLE
Drilling Contractor	Louis J. Capozzoli and Associates/GeoEngineers	Drilling Method	Rotary Wet Bore	Sampling Methods	Shelby
Auger Data	N/A	Hammer Data	N/A	Drilling Equipment	Barge Mounted Rig
Total Depth (ft)	52	Surface Elevation (ft)	8.2 (Est.)	Groundwater Elevation (ft)	Not Measured
Vertical Datum	MLG	Datum/ System	NAD 27	Latitude: Longitude:	N29°34'45.16" W92°18'1.16"

	SA	MPLE	S			CI	ASSIF	ICATIO	N	SHEAR STE	RENG
Elevation (feet)	Interval Recovered (%)	SPT Blows/foot	Sample Number	Graphic Log	MATERIAL DESCRIPTION	Water Content, %	Dry Unit Weight, Lbs/ft³	Liquid Limit (LL), %	Plasticity Index (PI), %	UU (KSF) @ Confining Pressure (TSF)	Mini Vane (KSF)
-					Zero (0) feet is at top of easing						
_					2 feet from top of casing to barge deck						
5 -					-						
_				ll	3 feet from barge deck to water surface						
5-						1					
-					_		2				
) -					-						
-					-						
10 —											
-					8 feet from water surface to mudline						
5 -	\vdash			\vdash	Mudline	-					
45					- No sample recovered						
15-	68		1		- Very soft gray clay with silt traces (CH)	59	67			0.1 @ 0.09	0.1
10	46		2		Very soft gray clay (CH)	55	69	86	60	0.13 @ 0.15	0.13
20-	100		3		Very soft gray slightly organic clay with silt pockets (CH)	78	57			0.04 @ 0.2	0.13
-	100		4		Very soft gray slightly organic clay (CH)	98	51			0.08 @ 0.26	0.1
15 -	100		5		Very soft gray slightly organic clay (CH)	90	53			0.05 @ 0.32	0.12
25—	100			//	Variance & constraint the constraint along (CII)	96	51	114	86	0.06 @ 0.38	0.12
_	100		6		Very soft gray slightly organic clay (CH) (organic content 10.5%)	"	"		,,,	2.22 @ 0.00	
20 -	100		7		Very soft gray slightly organic clay with sand pockets (CH)	82	57			0.1 @ 0.43	0.1
30 —	100		8		Very soft gray slightly organic clay with sand pockets (CH)	87	53			0.06 @ 0.49	0.1
-	100		9		Very soft gray slightly organic clay with sand pockets (CH)	93	50			0.03 @ 0.55	0.0
25				//							
35—				//	asured at the top of easing.						
Not	e: Surf	ace ele	evatio	n is me	asured at the top of casing.						

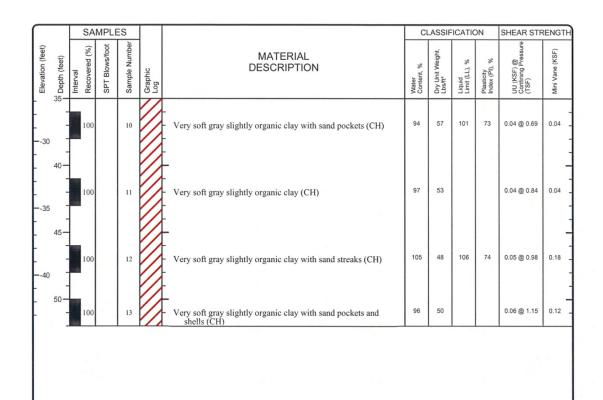
Louis J

CAPOZZOLI a subsidiary of GeoEngineers
and Associates

Project: Freshwater Bayou Marsh Creation Project - LDNR

Project Location: Vermilion Parish, Louisiana

Project Number: 16715-008-00



LOG OF BORING B-5 (continued)

CAPOZZOLI a subsidiary of GeoEngineers and Associates

Project: Freshwater Bayou Marsh Creation Project - LDNR

Project Location: Vermilion Parish, Louisiana

Project Number: 16715-008-00

Sheet 2 of 2

Date(s) Drilled	11/13/2008	Logged By	OS	Checked By	CLE
Drilling Contractor	Louis J. Capozzoli and Associates/GeoEngineers	Drilling Method	Rotary Wet Bore	Sampling Methods	Shelby
Auger Data	N/A	Hammer Data	N/A	Drilling Equipment	Barge Mounted Rig
Total Depth (ft)	54	Surface Elevation (ft)	8.5 (Est.)	Groundwater Elevation (ft)	Not Measured
Vertical Datum	MLG	Datum/ System	NAD 27	Latitude: Longitude:	N29°33'53.90" W92°18'04.47"

	37	MPLI				CI	LASSIF	ICATIO	NC	SHEAR STE	RENGTH
Elevation (feet) Depth (feet)	Interval Recovered (%)	SPT Blows/foot	Sample Number	Graphic Log	MATERIAL DESCRIPTION	Water Content, %	Dry Unit Weight, Lbs/ft²	Liquid Limit (LL), %	Plasticity Index (PI), %	UU (KSF) @ Confining Pressure (TSF)	Mini Vane (KSF)
- 0-					Zero (0) feet is at top of casing						
-					2 feet from top of casing to barge deck	4					
	1				-						
- 5 -					4.7						
					4 feet from barge deck to water surface						
					-						200
-0					-				- 1		
10-	1										١.
- "-											* :
	1				-						
- -5					 8 feet from water surface to mudline Mudline 						
- 15-					No sample recovered						
	100		1		Very soft gray slightly organic clay (CH)	110	43			0.12 @ 0.09	0.12
10 - 20-	100		2		Very soft gray slightly organic clay (CH) (organic content 10.5%)	113	43	131	103	0.11 @ 0.15	0.04
	100		3		Very soft gray slightly organic clay (CH)	102	44			0.09 @ 0.2	0.18
- 15	100		4		Very soft gray slightly organic clay (CH)	96	46	83	60	0.1 @ 0.26	0.12
25-	100		5		Very soft gray slightly organic clay (CH)	93	52			0.11 @ 0.32	0.18
-	100		6		- Very soft gray slightly organic clay with sand traces (CH)	90	48	108	77	0.15 @ 0.38	0.18
20 - 30-	100		7		Very soft gray slightly organic clay with sand traces (CH)	116	45			0.1 @ 0.43	0.28
	100		8		Very soft gray slightly organic clay (CH)	110	44	107	77	0.1 @ 0.49	0.12
25	100		9		Very soft gray slightly organic clay with sand streaks (CH)	77	60		==	0.14 @ 0.55	0.1
35 – Not	le: Sur	ace el	 evation	n is me	asured at the top of casing.	I	l				l
					LOG OF BORING B-6A						

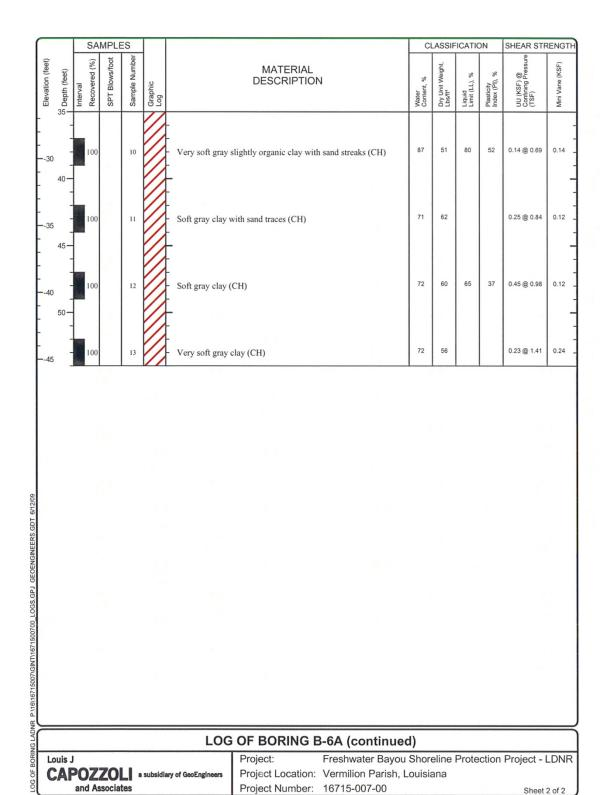
CAPOZZOLI a subsidiary of GeoEngineers Project Location Project Number

Project: Freshwater Bayou Shoreline Protection Project - LDNR

Sheet 1 of 2

Project Location: Vermilion Parish, Louisiana

Project Number: 16715-007-00



Date(s) Drilled	11/22/2008	11/22/2008 Logged By OS Checked By				
Drilling Contractor	Louis J. Capozzoli and Associates/GeoEngineers	Drilling Method	Rotary Wet Bore	Sampling Methods	Shelby	
Auger Data	N/A	Hammer Data	Cathead Hammer 140 lb/30 in drop	Drilling Equipment	Barge Mounted Rig	
Total Depth (ft)	66	Surface Elevation (ft)	7.3 (Est.)	Groundwater Elevation (ft)	Not Measured	
Vertical Datum	MLG	Datum/ System	NAD 27	Latitude: Longitude:	N29°45'27.58" W92°11'59.95"	


	SAMPLES					С	LASSIF	ICATIO	NC	SHEAR STR	1.58 1.5	
Elevation (feet) O Depth (feet)	Interval Recovered (%)	SPT Blows/foot	Sample Number	Graphic Log	MATERIAL DESCRIPTION	Water Content, %	Dry Unit Weight, Lbs/ft³	Liquid Limit (LL), %	Plasticity Index (PI), %	UU (KSF) @ Confining Pressure (TSF)	Mini Vane (KSF)	
. 0-					Zero (0) feet is at top of casing							
-5				\vdash	2 feet from top of casing to barge deck	-						
-												
5-					3 feet from barge deck to water surface							
-	Ь				1 foot from water surface to mudline Mudline	-						
-0 -					No sample recovered							
10-	92		1		- Very soft gray clay (CH)	40	82	55	34	0.06 @ 0.09	1.58	
- 10	100		2		Very soft gray clay (CH)	53	71			0.04 @ 0.15	1.5	
5 -	100		3		- Soft tan and gray clay with silt pockets and streaks (CH)	35	90			0.28 @ 0.2	0.1	
15—	100		4		Soft tan and gray silty clay with ferrous nodules (CL)	22	99	39	22	0.4 @ 0.26	0.74	
10	75		5		- Medium gray silty clay (CL)	20	100			0.83 @ 0.32	2.4	
20-	92		6		- Medium tan and gray clay with silt pockets (CH)	23	98	50	30	0.82 @ 0.38	2.06	
-	100		7		- Medium tan and gray silty clay with ferrous nodules (CL)	24	97			0.66 @ 0.43	1.34	
15 -	100		8		- Medium tan and gray clay with ferrous nodules (CH)	26	96	66	42	0.75 @ 0.49	1.5	
25—	100		9		Medium tan and gray clay with ferrous nodules (CH)	25	95			0.68 @ 0.55	0.78	
20 -												
30-	100		10		Medium tan and gray silty clay with ferrous nodules (CL)	28	93	39	20	0.6 @ 0.69	0.08	
25												
35—					easured at the top of casing.	27	95			0.54 @ 0.84	0.3	

CAPOZZOLI a subsidiary of GeoEngineers and Associates

Project: Freshwater Bayou Shoreline Protection Project - LDNR

Project Location: Vermilion Parish, Louisiana

Project Number: 16715-007-00



Date(s) Drilled	11/23/2008	Logged By	OS	Checked By	CLE
Drilling Contractor	Louis J. Capozzoli and Associates/GeoEngineers	Drilling Method	Rotary Wet Bore	Sampling Methods	Shelby
Auger Data	N/A	Hammer Data	N/A	Drilling Equipment	Barge Mounted Rig
Total Depth (ft)	48	Surface Elevation (ft)	7.3 (Est.)	Groundwater Elevation (ft)	Not Measured
Vertical Datum	MLG	Datum/ System	NAD 27	Latitude: Longitude:	N29°45'51.03" W92°11'13.29"

		SA	MPLE				CI	CLASSIFICATION		SHEAR STE	RENGTH	
Elevation (feet)	Depth (feet)	Interval Recovered (%)	SPT Blows/foot	Sample Number	Graphic Log	MATERIAL DESCRIPTION	Water Content, %	Dry Unit Weight, Lbs/ft²	Liquid Limit (LL), %	Plasticity Index (PI), %	UU (KSF) @ Confining Pressure (TSF)	Mini Vane (KSF)
ŀ	0-					Zero (0) feet is at top of casing				-		
ŀ	_					2 feet from top of casing to barge deck				-]
- 5	_	-]
[5 —					3 feet from barge deck to water surface						_
-	-											-
- 0	-					3 feet from water surface to mudline						-
ŀ	-	20			1/1)	Mudline Transport (OID) (2010)	514	11	671	457	0.03 @ 0.03	0.28
1	10-	38		1	1/1	Very soft dark gray peat (OH) (organic content 50.9%)	314	''	0/1	457	0.03 @ 0.03	0.20
Ė.	-	67	*	2		Very soft gray slightly organic clay (CH)	103	45			0.1 @ 0.09	1.7
- -5	-	100		3		Very soft gray clay (CH) (organic content 4.5%)	77	61	52	33	0.06 @ 0.15	0.34 _
F	15-	100		4		Very soft gray clay with silt traces (CH)	36	90			0.12 @ 0.2	0.56
10	-	100		5		Very soft gray clay (CH)	34	90	64	44	0.22 @ 0.26	1.02 _
	20-	67		6		Medium tan and gray clay with silt traces (CH)	23	98			0.79 @ 0.32	0.18 _
0/21/0 10	-	52		7		Medium tan and gray clay with silt streaks and ferrous nodules (CH)	22	100	50	30	0.83 @ 0.38	0.84
-15 -	-	100		8		Medium tan and gray clay with silt streaks and ferrous nodules (CH)	22	99			0.69 @ 0.43	1.6
FOENGIN	25-	100		9		 Medium tan and gray slightly silty clay with silt streaks and pockets (CL) 	23	98	48	29	0.76 @ 0.49	1.6
-20	-	100		10		Soft tan and gray silty clay with ferrous nodules (CL)	25	95			0.42 @ 0.55	2.02 _
	-											-
00/00	30 —					-						-
120 C 25 - 25 - 25 - 25 - 25 - 25 - 25 - 25	-	100		11		- Soft tan and light gray silty clay with ferrous nodules (CL)	27	93			0.36 @ 0.75	0.78
1 1	-											-
19116	35-	e Surf	ace el	 evation	V//	asured at the top of casing.			l		I	1
E.	. 100	. Juli		- 141101	. 10 1110	and the or valuing.						
												=
5						LOG OF BORING B-8						

Louis J


CAPOZZOLI a subsidiary of GeoEngineers
and Associates

Project: Freshwater Bayou Shoreline Protection Project - LDNR

Sheet 1 of 2

Project Location: Vermilion Parish, Louisiana

Project Number: 16715-007-00



Date(s) Drilled	11/19/2008	Logged By	OS	Checked By	CLE
Drilling Contractor	Louis J. Capozzoli and Associates/GeoEngineers	Drilling Method	Rotary Wet Bore	Sampling Methods	Shelby
Auger Data	N/A	Hammer Data	N/A	Drilling Equipment	Barge Mounted Rig
Total Depth (ft)	48	Surface Elevation (ft)	8.0 (Est.)	Groundwater Elevation (ft)	Not Measured
Vertical Datum	MLG	Datum/ System	NAD 27	Latitude: Longitude:	N29°36'35.86" W92°16'54.64"

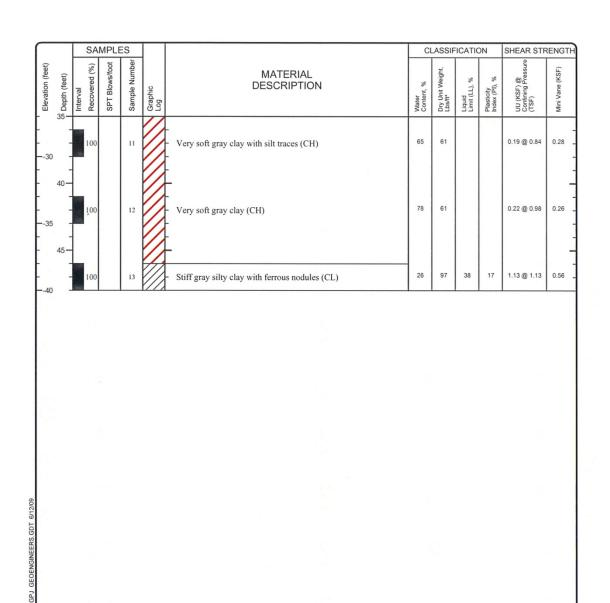
	SA	MPL	ES			9				SHEAR STE	RENGTI
Elevation (feet)	Interval Recovered (%)	SPT Blows/foot	Sample Number	Graphic Log	MATERIAL DESCRIPTION	Water Content, %	Dry Unit Weight, Lbs/ft³	Liquid Limit (LL), %	Plasticity Index (PI), %	UU (KSF) @ Confining Pressure (TSF)	Mini Vane (KSF)
_ 0_					Zero (0) feet is at top of casing						
					2 feet from top of casing to barge deck						
- 5 -					3 feet from barge deck to water surface						
- 5 -					5 leet from onige deek to water surface						
					3 feet from water surface to mudline Mudline						
					- No sample recovered						
- 10 	75		1		 Very soft gray slightly organic clay with sand pockets and streaks (CH) 	97	47	127	98	0.11 @ 0.09	0.22
- -5 -	100		2		 Very soft gray slightly organic clay (CH) (organic content 10%) 	103	44			0.1 @ 0.15	0.18
- 15 -	100		3		Very soft gray slightly organic clay with sand pockets (CH)	116	42	108	77	0.06 @ 0.2	0.56
- - 10 -	100		4		Very soft gray slightly organic clay (CH)	82	50			0.1 @ 0.26	0.58
- 20-	100		5		 Very soft gray slightly organic clay with sand pockets and streaks (CH) 	86	54			0.1 @ 0.32	0.08
	100		6		Very soft gray slightly silty clay (CL)	46	74	49	26	0.08 @ 0.38	0.18
- 15 -	100		7		Very soft gray clay with silt traces (CL)	57	68			0.07 @ 0.43	0.18
- 25-	100		8		Very soft gray clay with silt pockets and shells (CL)	45	72			0.09 @ 0.49	0.16
 20 -	100		9		 Very soft gray slightly silty clay (CH) 	44	70			0.12 @ 0.55	0.18
 25 -	100		10		Very soft gray clay with silt pockets and shells (CH)	52	71	55	33	0.11 @ 0.69	0.32
- 35—				//							
Not	e: Surf	ace el	evatio	n is me	easured at the top of casing.						
=											

LOG OF BORING B-9

Louis J

CAPOZZOLI a subsidiary of GeoEngineers and Associates

Project Location: Vermilion Parish, Louisiana
Project Number: 16715-008-00 Sheet 1 of 2



LOG OF BORING B-9 (continued)

Project: Freshwater Bayou Marsh Creation Project - LDNR

CAPOZZOLI a subsidiary of GeoEngineers and Associates

Project Location: Vermilion Parish, Louisiana

Project Number: 16715-008-00

Sheet 2 of 2

Date(s) Drilled	11/18/2008	Logged By	OS	Checked By	CLE
Drilling Contractor	Louis J. Capozzoli and Associates/GeoEngineers	Drilling Method	Rotary Wet Bore	Sampling Methods	Shelby
Auger Data	N/A	Hammer Data	N/A	Drilling Equipment	Barge Mounted Rig
Total Depth (ft)	50	Surface Elevation (ft)	7.2 (Est.)	Groundwater Elevation (ft)	Not Measured
Vertical Datum	MLG	Datum/ System	NAD 27	Latitude: Longitude:	N29°36'17.54" W92°17'15.28"

SAMPLES				С	LASSIF	ICATIO	NC	SHEAR STR	RENG		
Elevation (feet) O Depth (feet)	Interval Recovered (%)	SPT Blows/foot	Sample Number	Graphic Log	MATERIAL DESCRIPTION	Water Content, %	Dry Unit Weight, Lbs/ft³	Liquid Limit (LL), %	Plasticity Index (PI), %	UU (KSF) @ Confining Pressure (TSF)	Mini Vane (KSF)
0-					Zero (0) is at top of easing						
.5					2 feet from top of casing to barge deck						
Ĭ											
		-			3 feet from barge deck to water surface				* 1		
5-					_						
0 -					-						
-	-				-						
10					5 feet from water surface to mudline Mudline						
-					No sample recovered						
-5	Н				-						
1	Ш				No sample recovered						
15-	75		1		 Very soft gray slightly organic clay (CH) (organic content 5.4%) 	99	44			0.08 @ 0.15	0.14
-10	71		2		Very soft gray slightly organic clay (CH)	103	44	127	96	0.02 @ 0.2	0.08
20-	100		3		- Very soft gray clay with 1 inch sandy clay layer (CH)	26	82			0.1 @ 0.26	0.12
20-	100		4		Very soft gray very sandy clay with shell fragments (CL)	38	87	31	16	0.16 @ 0.32	0.16
-15 -	100		5	9/9	Loose gray clayey sand with shells (SC)	31	92			0.3 @ 0.38	0.34
25—	100		6		Very soft gray very sandy clay with shells (CL)	29	96			0.2 @ 0.43	0.28
-20	100		7	9/9	Loose gray clayey sand with shells (SC)	32	93	24	5	0.24 @ 0.49	0.14
-	100		8		- Very soft gray very sandy clay with shells (CL)	34	92	30	16	0.21 @ 0.55	0.26
30-											
-25] -	100		9		- Very soft gray silty clay (CL)	34	88	37	19	0.15 @ 0.69	0.32
35	to: Suref	ace al	evation	1///	asured at the top of casing.	I	1			1	

Louis J


CAPOZZOLI a subsidiary of GeoEngineers and Associates

LOG OF BORING B-10

Project: Freshwater Bayou Shoreline Protection Project - LDNR

Project Location: Vermilion Parish, Louisiana

Project Number: 16715-007-00



Date(s) Drilled	11/25/2008	Logged By	OS	Checked By	CLE
Drilling Contractor	Louis J. Capozzoli and Associates/GeoEngineers	Drilling Method	Rotary Wet Bore	Sampling Methods	Shelby
Auger Data	N/A	Hammer Data	N/A	Drilling Equipment	Barge Mounted Rig
Total Depth (ft)	60	Surface Elevation (ft)	0 (Est.)	Groundwater Elevation (ft)	Not Measured
Vertical Datum	MLG	Datum/ System	NAD 27	Latitude: Longitude:	N29°35'04.22" W92°18'26.95"

	SA	MPLE				CI	CLASSIFICATION			SHEAR STRENGTH		
Elevation (feet)	Interval Recovered (%)	SPT Blows/foot	Sample Number	Graphic Log	MATERIAL DESCRIPTION	Water Content, %	Dry Unit Weight, Lbs/ft³	Liquid Limit (LL), %	Plasticity Index (PI), %	UU (KSF) @ Confining Pressure (TSF)	Mini Vane (KSF)	
					-							
	88		1		Very soft gray clay with shells (CH)	62	60			0.15 @ 0.06	0.04	
5 5-	83		2		Very soft gray clay (CH)	59	61			0.17 @ 0.15	0.12	
					- No sample recovered							
	83		3		- Very soft gray slightly organic clay (CH)	81	53	89	60	0.14 @ 0.26	0.04	
10 10 	100		4		- Very soft gray slightly organic clay with sand pockets (CH)	112	42			0.11 @ 0.32	0.14	
	100		5		- Very soft gray organic clay (CH)	123	39			0.18 @ 0.38	0.16	
15 15 	100		6		Very soft gray organic clay with sand streaks (CH)	129	38			0.09 @ 0.43	0.06	
_	100		7		- Gray slightly organic clay (CH)	100		102	72		0.02	
	100		8		- Very soft gray slightly organic clay with shells (CH)	102	45			0.08 @ 0.55	0.02	
20 20 -									1.1			
	720											
	71		9		- Soft gray clay (CH)	105	47			0.12 @ 0.69		
25 25- 												
					= 10						1	
30 30-	100		10		Very soft gray clay (CH)	54	70	97	68	0.2 @ 0.84	0.16	
	73		11		- Very soft gray clay with sand pockets and streaks (CH)	56	69			0.13 @ 0.98	0.08	
35 35-	/3		11	//	very sort gray eray with sand pockets and streaks (CH)							
					LOG OF BORING B-11							

CAPOZZOLI a subsidiary of GeoEngineers and Associates

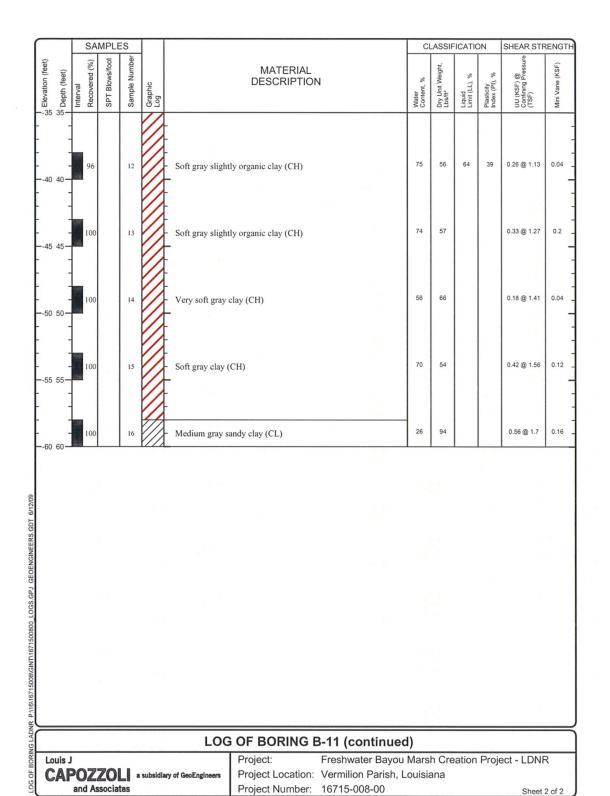
Louis J

LOG OF BORING B-11 Project: Freshwater Bayou Marsh Creation Project - LDNR

Sheet 1 of 2

Project Location: Vermilion Parish, Louisiana

Project Number: 16715-008-00



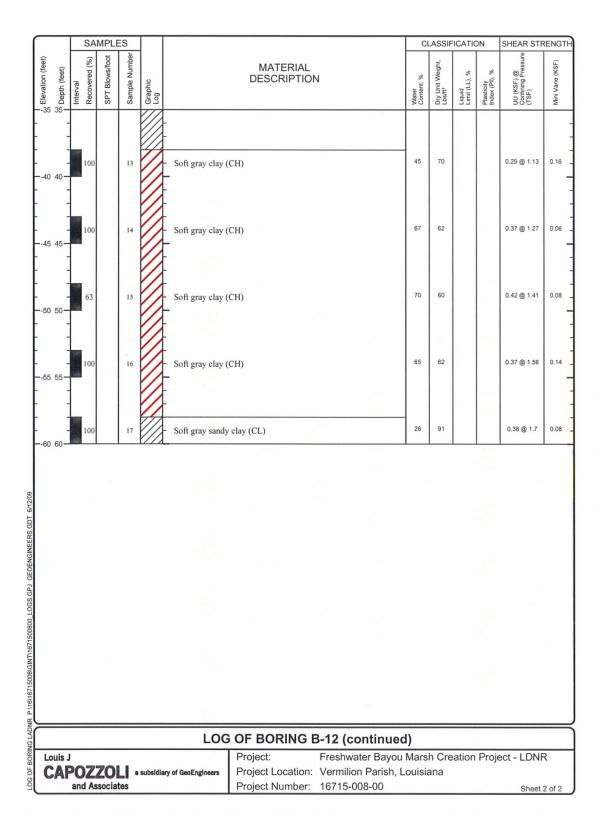
Date(s) Drilled	11/26/2008	Logged By	OS	Checked By	CLE
Drilling Contractor	Louis J. Capozzoli and Associates/GeoEngineers	Drilling Method	Rotary Wet Bore	Sampling Methods	Shelby
Auger Data	N/A	Hammer Data	N/A	Drilling Equipment	Barge Mounted Rig
Total Depth (ft)	60	Surface Elevation (ft)	0 (Est.)	Groundwater Elevation (ft)	Not Measured
Vertical Datum	MLG	Datum/ System	NAD 27	Latitude: Longitude:	N29°35'11.73" W92°18'06.12"

\cap		SA	MPLE	ΞS			С	LASSIF	FICATION	NC	SHEAR STE	RENGTH
Flevation (feet)	O Depth (feet)	Interval Recovered (%)	SPT Blows/foot	Sample Number	Graphic Log	MATERIAL DESCRIPTION	Water Content, %	Dry Unit Weight, Lbs/ft ³	Liquid Limit (LL), %	Plasticity Index (PI), %	UU (KSF) @ Confining Pressure (TSF)	Mini Vane (KSF)
F	-	33		1		Very soft gray slightly organic clay (CH)	87	47			0.08 @ 0.03	0.26
[-	79		2		- Very soft gray slightly organic clay (CH)	99	50	117	87	0.11 @ 0.09	0.1
- -5	5-	54		3		Very soft gray slightly organic clay (CH)	108	48			0.07 @ 0.15	0.04
ŀ	-	79		4		Very soft gray slightly organic clay (CH)	102	45	95	69	0.09 @ 0.2	0.14
10	10-	75		5		- Soft gray slightly organic clay (CH)	96	44			0.37 @ 0.26	0.16
-	-					No sample recovered		-				-
-		100		6		Very soft gray organic clay (CH)	125	38	130	101	0.12 @ 0.38	0.08 _
- -15	15-	67		7		Very soft gray slightly organic clay (CH)	113	41			0.09 @ 0.43	0.16
-		100		8		- Gray slightly organic clay (CH)	109					0.06 _
o20	20-	100		9		Very soft gray slightly organic clay (CH)	95	47			0.11 @ 0.55	0.04 _
DT 6/12/0												-
NEERS.G	-	100		10		- Very soft gray organic clay (CH)	133	36			0.11 @ 0.69	0.06
ADNR PY16/16715008/GINTY1671500800, LOGS, GPJ GEOENGINEERS, GDT 6/12/08	25-	54				-						-
JGS.GPJ		200					-					-
O -30	30-	71		11		Very soft gray slightly silty clay (CL)	38	77	49	25	0.12 @ 0.81	0.3 _
INT/16715								-				-
3715008\G	35-	100		12		- Very soft gray slightly silty clay (CL)	55	67			0.12 @ 0.98	0.1
P:\16\16	33-	_	-	-			•					
ADN	LOC OF POPING P 42											

LOG OF BORING B-12 Project: CAPOZZOLI a subsidiary of GeoEngineers and Associates Project Number: 16715-008-00

Freshwater Bayou Marsh Creation Project - LDNR

Project Location: Vermilion Parish, Louisiana



Date(s) Drilled	11/25/2008	Logged By	OS	Checked By	CLE
Drilling Contractor	Louis J. Capozzoli and Associates/GeoEngineers	Drilling Method	Rotary Wet Bore	Sampling Methods	Shelby
Auger Data	N/A	Hammer Data	N/A	Drilling Equipment	Barge Mounted Rig
Total Depth (ft)	40	Surface Elevation (ft)	0 (Est.)	Groundwater Elevation (ft)	Not Measured
Vertical Datum	MLG	Datum/ System	NAD 27	Latitude: Longitude:	N29°34'50.26" W92°18'07.39"

1	SA	MPLE	-							SHEAR STE	RENGTH	
Elevation (feet)	Interval Recovered (%)	SPT Blows/foot	Sample Number	Graphic Log	MATERIAL DESCRIPTION	Water Content, %	Dry Unit Weight, Lbs/ft³	Liquid Limit (LL), %	Plasticity Index (PI), %	UU (KSF) @ Confining Pressure (TSF)	Mini Vane (KSF)	
	46		1		Soft gray clay (CH)	57	65	114	91	0.34 @ 0.03	0.28	
-	67		2		Very soft gray clay (CH)	61	63			0.24 @ 0.09	0.32	
-5 5-	83		3		Very soft gray clay (CH)	69	61			0.14 @ 0.15	0.16	
-	71		4		Very soft gray slightly organic clay (CH)	113	46	120	87	0.1 @ 0.2	0.16	
10 10					No sample recovered							
-10 10	100		5		Very soft gray organic clay (CH)	122	39			0.13 @ 0.32	0.08	
	100		6		Very soft gray organic clay (CH)	126	37			0.13 @ 0.38	0.16	
15 15-	100		7		- Very soft gray organic clay with sand pockets and streaks (CH)	113	40	120	93	0.09 @ 0.43	0.12	
	100		8		Very soft gray slighlty organic clay (CH)	61	57			0.05 @ 0.49	0.12	
20 20	88		9		Very soft gray slightly organic clay (CH)	91	48			0.08 @ 0.55	0.06	
					*1		*					
. 1	100		10		Very soft gray slighlty organic clay with sand pockets (CH)	126	43	106	77	0.05 @ 0.69	0.12	
25 25 - -												
-30 30	88		11		Very soft gray slighlty organic clay with sand pockets (CH)	111	40			0.11 @ 0.84	0.08	
										* 1		
-	79		12		- Soft slightly silty gray clay (CH)	37	82			0.26 @ 0.98	0.22	
-35 35	I	,				'						

Louis J

CAPOZZOLI a subsidiary of GeoEngineers
and Associates

Project: Freshwater Bayou Marsh Creation Project - LDNR

Sheet 1 of 2

Project Location: Vermilion Parish, Louisiana

Project Number: 16715-008-00

	SAI	MPLES								С	LASSIF	ICATIO	NC	SHEAR STE	RENGT
Elevation (feet)	Interval Recovered (%)	SPT Blows/foot	Sample Number	Graphic Log			MATE! DESCRI	RIAL PTION		Water Content, %	Dry Unit Weight, Lbs/ft³	Liquid Limit (LL), %	Plasticity Index (PI), %	UU (KSF) @ Confining Pressure (TSF)	Mini Vane (KSF)
	7														
-40 40	100		13	//	Soft gray c	lay with	silt streaks ar	nd pockets (CH)	54	67			0.27 @ 1.13	0.34
					L	og c	F BORI	NG B-13	(continue	d)					
Louis J	07 7	70I		uiheidia	y of GeoEnginee		Project Loca		nwater Bayou illion Parish,			ation	Proje	ect - LDNF	₹
		sociate		BIDIEUDE	y or Geornginee			nber: 1671		Louisia	and			Sheet	2 of 2

Date(s) Drilled	11/16/2008 - 11/17/2008	Logged By	OS	Checked By	CLE
Drilling Contractor	Louis J. Capozzoli and Associates/GeoEngineers	Drilling Method	Rotary Wet Bore	Sampling Methods	Shelby
Auger Data	N/A	Hammer Data	N/A	Drilling Equipment	Barge Mounted Rig
Total Depth (ft)	69	Surface Elevation (ft)	6.9 (Est.)	Groundwater Elevation (ft)	Not Measured
Vertical Datum	MLG	Datum/ System	NAD 27	Latitude: Longitude:	N29°35'10.21" W92°17'51.38"

	SA	MPLE	S								STRENGTH	
Elevation (feet)	Interval Recovered (%)	SPT Blows/foot	Sample Number	Graphic Log	MATERIAL DESCRIPTION	Water Content, %	Dry Unit Weight, Lbs/ft ^a	Liquid Limit (LL), %	Plasticity Index (PI), %	UU (KSF) @ Confining Pressure (TSF)	Mini Vane (KSF)	
	67 100 100 100 69 100 100		1 2 3 4 5 6 7 8 9		Zero (0) feet is at top of casing 2 feet from top of casing to barge deck 3½ feet from barge deck to water surface 3 feet from water surface to mudline Mudline No sample recovered Very soft brown organic clay (CH) (organic content 10.4%) Very soft gray organic clay (CH) Very soft gray organic clay with 1 inch sand layer (CH) Very soft gray slightly organic clay with sand streaks (CH) Very soft gray sandy clay with shells (CH) Very soft gray sandy clay with shells (CL) Very soft gray sandy clay with shells (CL) Soft gray clay with sand streaks (CH) Soft gray clay with sand streaks (CH) assured at the top of casing.	122 123 136 117 102 66 40 33	40 39 87 40 43 63 76 78 82	138 113 60 40	108 84 37 21	0.1 @ 0.09 0.09 @ 0.15 0.07 @ 0.2 0.08 @ 0.26 0.14 @ 0.32 0.12 @ 0.38 0.13 @ 0.41 0.12 @ 0.49	0.06	
\succeq				_							=	
					LOG OF BORING B-14A							

Louis J

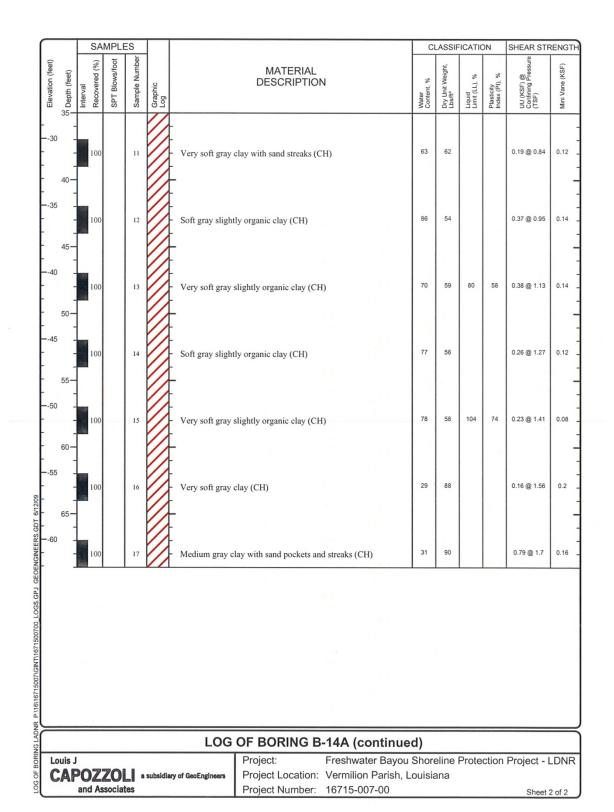
CAPOZZOLI a subsidiary of GeoEngineers and Associates

Project: Freshwater Bayou Shoreline Protection Project - LDNR

Sheet 1 of 2

Project Location: Vermilion Parish, Louisiana

Project Number: 16715-007-00



Date(s) Drilled	11/14/2008	Logged By	OS	Checked By	CLE
Drilling Contractor	Louis J. Capozzoli and Associates/GeoEngineers	Drilling Method	Rotary Wet Bore	Sampling Methods	Shelby
Auger Data	N/A	Hammer Data	N/A	Drilling Equipment	Barge Mounted Rig
Total Depth (ft)	49	Surface Elevation (ft)	8.2 (Est.)	Groundwater Elevation (ft)	Not Measured
Vertical Datum	MLG	Datum/ System	NAD 27	Latitude: Longitude:	N29°34'27.44" W92°17'58.35"


Recovered (%) SPT Blows/foot		Zero (0) feet is at top of casing 2 feet from top of casing to barge deck 3 feet from barge deck to water surface	Water Content, %	Dry Unit Weight, Lbs/ft²	Liquid Limit (LL), %	Plasticity Index (PI), %	UU (KSF) @ Confining Pressure (TSF)	Mini Vane (KSF)
82		2 feet from top of casing to barge deck 3 feet from barge deck to water surface						
82		3 feet from barge deck to water surface				= =		
82								
82								
82								
82		4 feet from water surface to mudline Mudline				: :		
	1 1	Very soft gray slightly organic clay (CH)	81	55	98	71	0.17 @ 0.03	0.12
		No sample recovered				2.5		
100	2	Very soft gray slightly organic clay (CH)	102	44			0.24 @ 0.15	0.06
100	3	- Very soft gray slightly organic clay (CH) (organic content 12.1%)	115	42	129	98	0.1 @ 0.2	0.1
100	4	Very soft gray slightly organic clay (CH)	98	47			0.07 @ 0.26	0.08
100	5	Very soft gray slightly organic clay (CH)	98	46			0.09 @ 0.32	0.12
100	6	Very soft gray clay (CH)	48	77	53	33	0.1 @ 0.38	0.12
100	7	Very soft gray slightly organic clay with sand pockets (CH)	92	50			0.13 @ 0.43	0.06
100	8	Very soft gray slightly organic clay with sand pockets (CH)	98	53			0.09 @ 0.49	0.14
100	9	- Very soft gray clay with sand pockets (CH)	51	66	81	55	0.11 @ 0.55	0.08
100	10	Very soft gray clay with sand pockets and streaks (CH)	47	78			0.12 @ 0.69	0.12
Surface	elevation is n	neasured at the top of casing.					1	l
		-r						
	100 100 100 100 100 100 100	100 3 100 4 100 5 100 6 100 7 100 8 100 9	Very soft gray slightly organic clay (CH) (organic content 12.1%) Very soft gray slightly organic clay (CH) Very soft gray slightly organic clay (CH) Very soft gray slightly organic clay (CH) Very soft gray slightly organic clay with sand pockets (CH) Very soft gray slightly organic clay with sand pockets (CH) Very soft gray slightly organic clay with sand pockets (CH) Very soft gray clay with sand pockets (CH)	Very soft gray slightly organic clay (CH) Very soft gray slightly organic clay with sand pockets (CH) Very soft gray slightly organic clay with sand pockets (CH) Very soft gray slightly organic clay with sand pockets (CH) Very soft gray clay with sand pockets (CH) Very soft gray clay with sand pockets (CH) Very soft gray clay with sand pockets and streaks (CH) Very soft gray clay with sand pockets and streaks (CH)	Very soft gray slightly organic clay (CH) Very soft gray clay (CH) Very soft gray slightly organic clay with sand pockets (CH) Very soft gray slightly organic clay with sand pockets (CH) Very soft gray slightly organic clay with sand pockets (CH) Very soft gray clay with sand pockets and streaks (CH) Very soft gray clay with sand pockets and streaks (CH)	Very soft gray slightly organic clay (CH) Very soft gray clay (CH) Very soft gray clay (CH) Very soft gray slightly organic clay with sand pockets (CH) Very soft gray slightly organic clay with sand pockets (CH) Very soft gray slightly organic clay with sand pockets (CH) Very soft gray clay with sand pockets and streaks (CH) Very soft gray clay with sand pockets and streaks (CH) Very soft gray clay with sand pockets and streaks (CH)	Very soft gray slightly organic clay (CH) Very soft gray clay (CH) Very soft gray slightly organic clay with sand pockets (CH) Very soft gray slightly organic clay with sand pockets (CH) Very soft gray slightly organic clay with sand pockets (CH) Very soft gray slightly organic clay with sand pockets (CH) Very soft gray clay with sand pockets and streaks (CH) Very soft gray clay with sand pockets and streaks (CH)	100

CAPOZZOLI a subsidiary of GeoEngineers and Associates

Project: Freshwater Bayou Marsh Creation Project - LDNR

Project Location: Vermilion Parish, Louisiana

Project Number: 16715-008-00



Date(s) Drilled	11/14/2008	Logged By	OS	Checked By	CLE
Drilling Contractor	Louis J. Capozzoli and Associates/GeoEngineers	Drilling Method	Rotary Wet Bore	Sampling Methods	Shelby
Auger Data	N/A	Hammer Data	N/A	Drilling Equipment	Barge Mounted Rig
Total Depth (ft)	70	Surface Elevation (ft)	8.2 (Est.)	Groundwater Elevation (ft)	Not Measured
Vertical Datum	MLG	Datum/ System	NAD 27	Latitude: Longitude:	N29°34'11.63" W92°18'07.39"

(F)	SAMPLES						CLASSIFICATION S				SHEAR STRENGTH	
Elevation (feet)	Depth (feet)	Interval Recovered (%)	SPT Blows/foot	Sample Number	Graphic Log	MATERIAL DESCRIPTION	Water Content, %	Dry Unit Weight, Lbs/ft³	Liquid Limit (LL), %	Plasticity Index (PI), %	UU (KSF) @ Confining Pressure (TSF)	Mini Vane (KSF)
t	T					Zero (0) feet is at top of casing						_
-	+					2 feet from top of casing to barge deck	-					-
-5	1											-
t	5-				-	3 feet from barge deck to water surface						_
-	+					-						-
L .	1											
F	-					5 feet from water surface to mudline						_
F	10	Τ.,			///	Mudline	62					0.06
t	1	13		1		Very soft gray slightly sandy clay (CL)	J 02					0.00
5	-	45		2		- Very soft gray clay with ferrous nodules (CH)	52	70			0.09 @ 0.09	0.38 _
-	15-	100		3		Very soft gray slightly organic clay (CH)	90	52	114	80	0.04 @ 0.15	0.14
-	-	100		4		Very soft gray slightly organic clay (CH)	101	48		2 1	0.07 @ 0.2	0.08
10	200	100		5		Very soft gray slightly organic clay (CH)	96	50	116	83	0.04 @ 0.26	0.06
1 1/2/102	20-	100		6		- Very soft gray slightly organic clay (SLS) (CH)	83	54			0.06 @ 0.32	0.1
-15 -15	}	100		7		Very soft gray slightly organic clay with silt streaks (CH)	97	51	81	57	0.05 @ 0.38	0.18
OENGIN	25-	100		8		Very soft gray slightly organic clay (CH)	88	52	104	76	0.04 @ 0.43	0.2
25.7	-	100		9		Very soft gray slightly organic clay with silt traces (CH)	86	56			0.04 @ 0.49	0.16
-20 -20	30	100		10		Very soft gray slightly organic clay with silt traces (CH)	80	56		3 7	0.05 @ 0.55	_
110/1500	-											-
15 - 15 - 20 - 25 - 25 - 25 - 25 - 25 - 25 - 2	-	92		11		- Very soft gray silty clay (CH)	63	65			0.15 @ 0.69	0.1
16/16/	35 Note	e: Sur	l face ele	l evatio	n is me	easured at the top of casing.	I	I	I	I	I	I

LOG OF BORING B-16											
	Project:	Freshwater Bayou Shoreline Protection Project	t - LDNR								
CAPOZZOLI a subsidiary of GeoEngineers	Project Location:	Vermilion Parish, Louisiana									
and Associates	Project Number:	16715-007-00 Sh	neet 1 of 2								

